DECEMBER 1959 FEBRUARY 1960

POPULAR OVERNMENT



Published by the Institute of Government UNIVERSITY OF NORTH CAROLINA . CHAPEL HILL



POPULAR GOVERNMENT

Published by the Institute of Government

Contents

The Place of the City in the Government of North Carolina by Albert Coates	1
Historical Development	1
City-County Relationships	3
Town and County Comparisons	5
Growth of Cities and Towns	5
League's 50th Anniversary Convention	б
Directory of City Officials in North Carolina	11
I. Cities with Populations of 10,000 and Above	11
II. Cities with Populations of 5,000 to 10,000	17
III. Cities with Populations of 2,500 to 5,000	21
IV. Cities with Populations of 1,000 to 2,500	25
V. Cities with Populations of Less than 1.000	38

Vol. 26

December, 1959-February, 1960

Nos. 1-5

POPULAR GOVERNMENT is published monthly except January. July and August by the Institute of Government, the University of North Carolina, Chapel Hill. Editorial, business and advertising address: Box 990, Chapel Hill, N. C. Subscription: Per Year, \$3.00; single copy, 35 cents. Advertising rates furnished on request. Entered as second class matter at the Post Office in Chapel Hill, N. C. The material printed herein may be quested provided proper credit is given to POPULAR GOVERNMENT



Our cover photograph is of the officers of the North Carolina League of Municipalities, elected League of Municipalities, elected at the League's 50th Anniversary Convention in Asheville in September, 1959. Pictured are, in the usual order, Mayor W. F. Carter of Mount Airy, Second Vice President; Greensboro City Manager Gen. James R. Townsend, President; Charlotte Mayor James S. Smith, Third Vice President; and Mayor W. G. Enloc of Raleigh. Mayor W. G. Enloe of Raleigh, First Vice President. For a report on the Convention, see page

> Editor Albert Coates

Managing Editor WARREN JAKE WICKER

Staft
CLYDE L. BAII
MARION W. BENFIELO, JR.
V. LEE BOUNDS
ROBERT G. BYSU
GEORGE H. ESSEX
DAVID S. EVANS
NEAL FORNEY
PHILIP P. GREEN, JR
ROY G. HALL, JL.
DONALD HAYMAN
MILTON S. HEATH, JR.
JOSEPH HENNESSEY
HENRY W. LEWIS
RODDEY M. LIGON
RUTH L. MACE
CATHERINE MAYBURY
ROBERT MONTGOMERY, JR JOHN ROBERT MONTGOMERY, JE:
JOHN L. SANGERS
ROYAL G. SHANNONHOUSE
ROBERT E. STIPR
L. POINDEXTER WATTS, JG.

THE PLACE OF THE CITY IN THE GOVERNMENT OF NORTH CAROLINA

by

Albert Coates, Director

Institute of Government

In the September issue of POPULAR GOV-ERNMENT the land of North Carolina, the people of North Carolina, and the State of North Carolina, with the evolution of its county subdivisions, were described. The origin and development of the governments of cities and towns of the State are traced here.

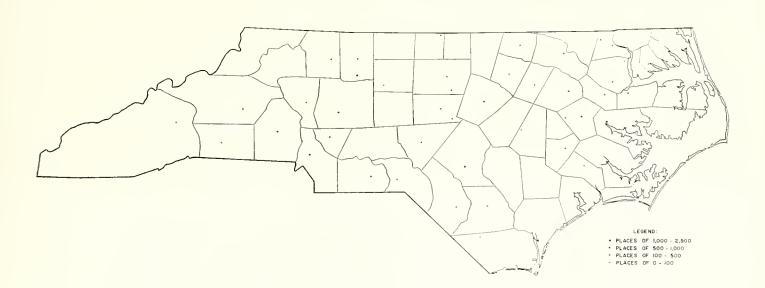
HISTORICAL DEVELOPMENT

The Charter from the Crown in 1663 authorized the Lords Proprietors to grant "letters or charters of incorporation" to "cities, boroughs, towns, villages... with all liberties, franchises and privileges, requisite and useful..." Three towns were planned by the Lords Proprietors for the "County of Albemarle" as "port towns... it being of great consequence to the plantation that port towns shall be built and preserved.."

Special representatives in the General Assembly.

The importance placed upon cities and towns is illustrated by a law passed in 1715, allowing a special representative in the General Assembly for every town having as many as sixty families. At one time or another, as many as nine towns sent their own representatives to the General Assembly to look out for their own particular interests. These special representatives of the towns were eliminated in the 1835 Constitutional Convention, despite repeated and persistant argument that "... towns had interests—distinct from the counties in which they were located—often adversary interests—interests of which the agricultural portion of the community knew nothing—which could not be protected by county representation."

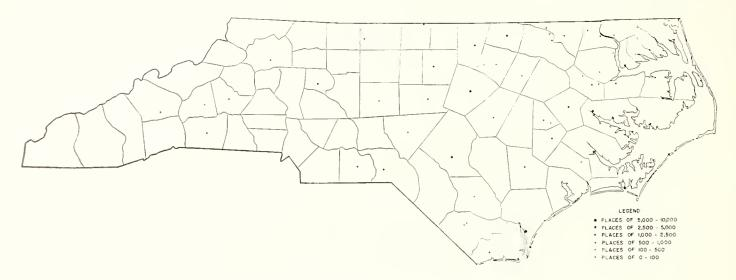
Most of these early towns were incorporated for the purposes of trade. Bath Town was located "in not the unpleasantest part of the county," with the thought that "in all probability it will be the



NORTH CAROLINA CITIES IN 1800

Accurate information about the number of North Carolina cities by population class in 1800 is not available. It is estimated that there were four places of more than 1,000 population; four places between 500 and 1,000; and 48 places of less than 500.

2 Popular Government

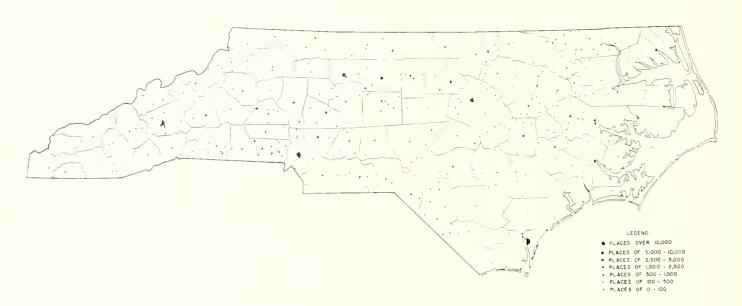


NORTH CAROLINA CITIES IN 1850

Accurate information about the number of North Carclina cities by population class in 1850 is not available. It is estimated that there were 11 places of more than 1,000 population; 14 places between 500 and 1,000; and 38 places of less than 500.

center of a trade," and its charter called for a "market place." Cambellton (Fayetteville) was located near the headwaters of the Cape Fear in the effort to draw trade to the Cape Fear ports from Charleston, where it centered "to the great prejudice of this province." Convenient locations for trade were often found near the mouths of rivers: as Newbern on the Neuse, Edenton on "Queen Ann's Creek," and Wilmington on the Cape Fear; or near the heads of navigation: as Gloucester and Halifax; or at crossroads: as "Newton

... where the road from Salisbury to the Cheraws crossed the road leading from Monks Ferry to Camden, and Williamsborough where the road from Petersburg to Fayetteville crossed the road from Halifax to Hillsborough": or at county government seats, as Salem, Hillsboro, Salisbury, Charlotte, and Asheville. Another motive for creating towns was suggested by Thomas Miller in a letter to the Lords Proprietors in 1667: "... for we must assure you that it is your and our Concern very much to have some very good Towns in



NORTH CAROLINA CITIES IN 1900

According to the U. S. Census of 1900, there were in North Carolina five places of more than 10,000 population; six places between 5,000 and 10,000; 52 places between 5,000 and 1,009; and 212 places of less than 1,000.

your Plantations for otherwise you will not long continue civilized or ever be considerable or secure . . ."

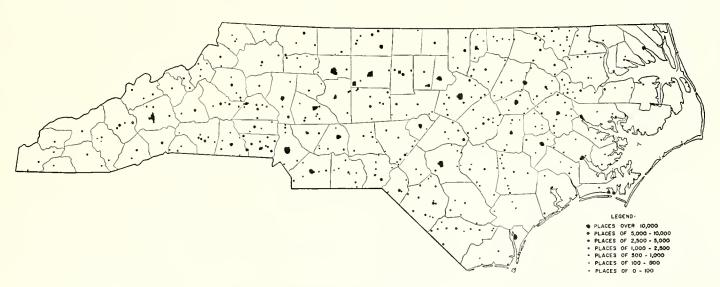
In addition to the need for trading centers, the town and city grew out of the needs of people crowded onto acre and half-acre, or smaller, lotsneeds unknown to people living on hundred, or many hundred acre farms. To illustrate: when sparks flying from one man's chimney started fires on another man's roof, town people felt a need for fire-fighting services and building regulations which the county never had provided. When a private well and privy for every family on every lot became an economic waste and a healthy living hazard, town people felt a need for a public system of water supply and sewage disposal which the county never had provided. When mosquitoes from a neighbor's stagnant water, flies and odors from a neighbor's hog pen or stables, and kitchen refuse in the yards without chickens became next door nuisances with sickness in the offing, town people felt a need for sanitary regulations and garbage collection which the county never had provided. Power to meet these needs, said the Supreme Court of North Carolina, was given to "the citizens of the city or town at their solicitation and for their special benefit and advantage."

CITY-COUNTY RELATIONSHIPS

Counties came into this governmental picture as administrative units of the State to carry out statewide policies laid down by the General Assembly, rather than as units of local self-governmental picture as

ment. To illustrate: the General Assembly laid down statewide policies for connecting the colony and colonists with roads, bridges, and ferries, and gave the county authorities "full power and authority to make new roads and bridges, and keep in repair the roads and bridges already made, in such places and in such manner as they shall think convenient." Likewise with statewide policies for common schools. The General Assembly continues to use counties as administrative units of the State: in holding elections; in conducting courts. in running schools; in effectuating statewide programs in health, welfare, agriculture and so ou. and as basic units of judicial districts, solicitorial districts, congressional districts, state senatorial districts, apportioning members of the House of Representatives, highway divisions and so on.

Towns and cities came into this governmental picture as units of local self-government to meet the needs of people concentrated in specific spots without regard to statewide policies. But for a hundred years or more they have been steadily taking on the form and substance of administrative units of the State, as they have been called on to furnish people inside town and city limits with services formerly provided by the counties alone, but on a more intensive scale. To illustrate: the county road needed additional improvemen! when it ran through a more thickly populated town and city, and the town and city took on this portion of the county road as a town and city street. Many people living close together within town and city limits called for more and better police protection than the county sheriff could provide, and the town and city took on this added



NORTH CAROLINA CITIES IN 1950

According to the U. S. Census of 1950, there was in North Carolina one place of more than 100,000 population; five places between 100,000 and 50,000; 23 places between 50,000 and 10,099; 23 places between 10,000 and 5,000; 142 places between 5,000 and 1,000; and 279 places of less than 1,009,

law enforcement burden—at first through the night watch, and then through the town and city police. They called for more and better schooling than the county could afford and the town and city took it on in the special school district—coextensive with the town and city limits. And so on with other services.

City-county cooperating points have multiplied since the turn of the century, as illustrated by the facts that (1) many counties are paying cities to furnish fire protection; (2) many cities are paying counties for tax listing and tax assessing services and library services for city residents; (3) many counties and cities contribute jointly to lo-

cal hospitals for rural and urban residents; (4) a few counties and cities support a joint Domestic Relations Court to handle juvenile and family problems throughout the county without regard to city limits; (5) and a few are consolidating city and county tax collecting departments and other agencies.

TOWN AND COUNTY COMPARISONS

Fifty-three cities and towns in North Carolina had over 5,000 people living within town and city limits in 1950. It is worthwhile to look at the land area covered by these towns and cities, the number of people living within the land area, and

PERCENT OF COUNTY LAND AREA, POPULATION AND ASSESSED VALUATION WITHIN NORTH CAROLINA CITIES HAVING 1950 POPULATIONS OF 5,000 OR ABOVE

Unit	Percent Land Area	Percent Population	Percent Assessed Valuation	Unit	Percent Land Area	Percent Population	Percent Assessed Valuation
Alamance Co.				Iredell Co.			
Graham	.55	7.1	8.10	Statesville	1.07	30.0	35.70
Burlington	1.82	34.5	47.34	Mooresville	.68	12.6	13.83
Beaufort Co.				Johnston Co.			
Washington	.22	26.1	32.04	Smithfield	.25	8.5	14.50
Buncombe Co.				Lee Co.			
Ashevill e	2.29	42.6	45.68	Sanford	1.76	42.6	55.47
Burke Co.		40.4	00.00	Lenoir Co.	0.00	00.0	
Morganton	.77	18.1	28.3 8	Kinston	2.20	39.9	47.82
Cabarrus Co.	4.45	07.0	07.40	Lincoln Co.	0.5	10.7	00.50
Concord	1.17	25.8	27.48	Lincolnton Mecklenburg Co.	.65	19.7	30.52
Caldwell Co.	00	18.2	33.74	Charlotte	6.13	68.0	67.13
Lenoir	.88	18.2	30.14	Nash Co.	0.10	68.0	67.13
Carteret Co.	.19	22.3	28.55	Rocky Mount	.81	23.6	37.74
Morehead City Catawba Co.	.19	22.0	20.00	New Hanover Co.	.01	23.0	37.74
Newton	1.97	9.8	11.04	Wilmington	5.36	71.9	55.14
Hickory	1.67	23.9	32.61	Orange Co.	0.00	11.3	55.14
Cleveland Co.	1.0.	2010		Chapel Hill	.45	26.7	30.05
Shelby	1.52	24.1	32.28	Pasquotank Co.	•40	20.1	50.05
Kings Mountain	.86	11.2	11.48	Elizabeth City	.87	52.1	53.21
Craven Co.				Pitt Co.	.01	92.1	00.21
New Bern	.66	32.4	44.20	Greenville	.84	26.2	36,57
Cumberland Co.				Randolph Co.	.01	20.2	00.01
Fayetteville	2.13	36.2	56.62	Asheboro	.44	15.6	24.67
Davidson Co.				Richmond Co.		10.0	21.01
Thomasville	1.09	17.9	20.71	Hamlet	.36	12.8	12.90
Lexington	.97	21.8	28.10	Robeson Co.			12100
Durham Co.	= 00	50.0	50.04	Lumberton	.54	10.5	22.46
Durham	7.32	70.2	52.64	Rockingham Co.			
Edgecombe Co.	70	15.7	19.31	Reidsville	.73	18.1	18.72
Tarboro	.78		48.15	Rowan Co.			-511.2
Rocky Mount Forsyth Co.	.39	24.9	48.19	Salisbury	1.18	26.7	26.65
Winston-Salem	7.24	60.1	47.84	Scotland Co.			
Gaston Co.	1.24	00.1	41.04	Laurinburg	1.29	27.1	35.86
Gastonia	2.49	20.8	30.75	Stanly Co.			
Granville Co.	2.10	2010	30110	Albemarle	1.40	31.8	35 .9 9
Oxford	.72	21.0	31.84	Surry Co.			
Guilford Co.				Mt. Airy	.45	15.8	24.06
High Point	1.69	20.9	22.07	Union Co.			
Greensboro	7.62	38.9	56.41	Monroe	.84	24.1	31.36
Halifax Co.				Vance Co.			
Roanoke Rapids	.40	14.0	42.21	Henderson	2.27	35.3	46.50
Harnett Co.				Wake Co.			
Dunn	.40	13.1	19.90	Raleigh	1.77	48.2	58.29
Haywood Co.	70		1.50	Wayne Co.	0.0	00.4	00.04
Waynesville Henderson Co.	.79	14.1	14.79	Goldsboro Wilson Co.	.96	33.4	38.34
Henderson Co. Hendersonville	.56	19.7	24.55	Wilson Co. Wilson	1.82	42.2	58.06
TTEHRETSOHATHE	.00	10.4	4 12 e i 3 e 7	11 112011	1.04	46.4	90.00

the valuation of real and personal property within this area as compared with the totals for the counties where they are located.

In New Hanover County, Wilmington has around five per cent of the land area, 72 per cent of the people, and 55 per cent of the real and prsonal property.

In Cumberland County, Fayetteville has a little more than two per cent of the land area, 36 per cent of the people, and 56 per cent of the assessed valuation.

In Durham County, Durham has over seven per cent of the land area, about 70 per cent of the people, and 53 per cent of the assessed valuation.

In Guilford County, Greensboro and High Point have around nine per cent of the land area, 50 per cent of the people, and 78 per cent of the assessed valuation.

In Forsyth County, Winston-Salem has over seven per cent of the land area, 60 per cent of the people, and and 48 per cent of the assessed valuation.

In Mecklenburg County, Charlotte has a little more than six per cent of the land area, 68 per cent of the people, and 67 per cent of the assessed valuation.

In Buncombe County, Asheville has a little more than two per cent of the land area, 43 per cent of the people, and 46 per cent of the assessed valuation.

These cities and counties in Coastal Plain, Piedmont Plateau, and Mountain regions illustrate the growing significance of cities and towns in the governmental structure of the state. The fifty-three cities and towns with 5,000 people or more cover 401.6 square miles of land in North Carolina, or less than one per cent of the State's 49,097 square miles; have 1,114,998 people, or 27.5 per cent of all the people in the State; and had real and per-

sonal property valued in 1957 at more than two and three-fourths billion dollars, or nearly 40 per cent of the total valuation of \$6,935,107,301 for the State as a whole. They have 1.7 per cent of the area of the counties where thy are located, 38.9 per cent of the population of the counties where they are located, and 47.7 per cent of the assessed valuation of real and personal property.

GROWTH OF CITIES AND TOWNS

The General Assembly incorporated the Town of Bath in 1705 and Edenton, New Bern, Beaufort, Wilmington, and Brunswick in the years that followed. The Census listed 48 towns and cities in 1800, 339 in 1900, and in 1957 there were approximately 412 active cities and towns in North Carolina.

These towns and cities vary greatly in population. Among 474 active and inactive cities and towns, the 1950 Census reports that: twelve had less than 100 people; two hundred sixty-seven had populations from 100 to 1,000; one hundred forly-two had from 1,000 to 5,000 residents; twenty-three had populations from 5,000 to 10,000; twenty had from 10,000 to 25,000; four had from 25,000 to 50,000; four had from 50,000 to 75,000; one had a population between 75,000 and 100,000; and one had over 100,000 residents.

In 1800 the Census records 462,830 people, or 96.8%, living in rural areas, and 15,273, or 3.2%, living in cities and towns.

In 1850 the Census records 828,131 people, or 95.3%, living in rural areas, and 40,908, or 4.7%, living in cities and towns.

In 1900 the Census records 1,572,576 people, or 83.0%, living in rural areas, and 321,234, or 17.0%, living in cities and towns.

In 1950 the Census records 2,401,403 people, or 59.1%, living in rural areas, and 1,660,526, or 40.9%, living in cities and towns.



Principals of the opening session of the Convention view progress on the construction of Asheville's expressway from atop the Battery Park Hotel. (l. to r.) Mayor W. G. Enloe of Raleigh, Greensboro City Manager Gen. J. R. Townsend, Richard Graves, Executive Vice President of the Philadelphia Development Corporation and Convention Keynoter, Mayor Earl W. Eller of Asheville, and Mrs. Davetta Steed, Executive Director of the North Carolina League of Municipalities.

LEAGUE'S 50th ANNIVERSARY CONVENTION

More than 700 persons attended the 50th Anniversary Convention of the North Carolina League of Municipanties which was held in Asheville, September 27-29, 1959.

In the opening address, President Earl W. Eller, Mayer of Asheville, traced the growth and development of the League from its organization in 1909 as "The Carolina Municipal Association," with only a few cities as members, to its present position as the voice of the municipalities of North Carolina, with more than 350 member cities and towns. Eller noted that the turning point in the League's history came in 1934 with the appointment of its first full-time staff. Growth of the organization both in size and in benefit to its members has been steady since that time. Cited especially for their contributions to the League were its first Executive Director, Patrick Healy, Jr., and its present Executive Director, Mrs. Davetta Steed, who has served the municipalities of the State for 25 years.

The Convention's keynote address was delivered by Richard Graves, Executive Director of the Philadelphia Industrial Development Corporation. Graves predicted that North Carolina would experience rapid urban growth as a result of industrialization, but warned that with this growth would come serious troubles for the cities of the State unless there is careful planning and zoning to insure that growth is orderly and that the State's natural beauty is not destroyed.

Financing. Discussions at the opening session of the second day of the Convention centered on finance.

The first speaker was John Alexander McMahon, Executive Secretary of the North Carolina Association of County Commissioners. McMahon stressed the need for coopera-




George H. Esser, Jr., Assistant Director of the Institute of Government, discusses financial policies of cities and towns during the Monday morning session of the Convention. To Esser's right are General J. R. Townsend, Greensboro City Manager, and W. E. Easterling, Secretary of the Local Government Commission. John Alexander McMahon, Executive Secretary of the North Carolina Association of County Commissioners is on the right. tion between counties and cities and noted that their real interests are mutual. In discussing the areas of cooperation, he emphasized the need for city-county cooperation in property tax administration and urged the cities to make their needs and wishes known to their county commissioners.

George H. Esser, Jr., Assistant Director of the Institute of Government, was the second speaker. Esser noted the growth facing North Carolina cities and suggested that careful attention to sound financial planning would be needed. To point up the differences in approaches to the financing of major capital improvements, he compared the results which might be expected from marked use of the pay-as-you-go approach as contrasted with heavy reliance on borrowing.

The third speaker on financing was W. E. Easterling, Secretary of the Local Government Commission. Easterling, while observing that North Carolina municipalities are generally in a strong position with respect to creak, emphasized the need for cities to retain adequate borrowing capacity in the years ahead. Easterling also reported that appropriations of the 1959 General Assembly would make it possible for the Local Government Commission to provide cities and towns with assistance in establishing uniform systems of accounting. He observed that uniform accounting would improve comparative studies of municipal operations in the State and would tend to improve the credit positions of the State's municipalities since bond buyers could be supplied with better information.

Highways and Streets. Highway Commission Chairman J. Melville Broughton spoke on the need for cooperation between the Commission and the municipalities of the State in providing better highways. Broughton noted that much of the work of the Commission is of direct benefit to cities and towns. As examples, he cited the residential subdivision policies of the Commission which help eliminate many problems which cities might otherwise inherit when they undertake annexations, the construction of bypasses around cities, cooperation in signalization and traffic engineering on system streets within cities, and aid in making traffic and other studies leading to major thoroughfare plans.





(Top) J. Mclville Broughton, Chairman of the State Highway Commission, discusses relationships between the Highway Commission and municipalities.

(Center) Procedures in adopting a major thoroughfare plan are outlined by W. F. Babcock, Director of Highways.

(Bottom) Delegates at the Monday morning session.













Speaking on just one of these activities, the major thoroughfare plan, W. F. Babcock, Director of Highways, outlined the procedure to be followed in the joint adoption of a thoroughfare plan. In sequence, the steps are: (1) the city draws up its thoroughfare plan (based on land development and other trends); (2) the city holds hearings and adopts the plan; (3) the plan is approved by the State Highway Commission; (4) the Commission and the city agree on which streets shall be the responsibility of each; and (5) both parties agree on the priority of improvements.

Federal Legislation. United States Senator B. Everett Jordan opened the third session with a talk on Federal legislation of interest to cities and towns. Jordan noted three primary reasons for Federal programs affecting cities: the presence of military impacted areas, the exploding population with concentrations in urban areas, and the dispersal of industry during and since World War Ii. He then discussed such Federal programs as aid to airports, the hospital aid program, public housing, flood control and water conservation, and urban renewal.

Patrick Healy, Jr., Executive Director of the American Municipal Association followed Senator Jordan and outlined briefly the more significant actions taken by the last Congress with respect to municipalities.

Annexation. John Morrisey, General Counsel for the League, and S. Leigh Wilson, the League's Assistant Exec-

(Top left) Between sessions, delegates continued with the discussions in smaller groups.

(Top right) President Eller (right) recognizes Mayor Garner Bagnel of Statesville, Chairman of the Resolutions Committee, during the business session.

(Upper center) S. Leigh Wilson, Assistant Executive Director of the N. C. League of Municipalities, stresses the need for planning in connection with municipal growth. To Wilson's left is Mayor James Smith of Charlotte.

(Lower center) John Morriscy, General Counsel of the North Carolina League of Municipalities, discusses the new annexation laws with the delegates.

(Bottom) United States Senator B. Everett Jordan addresses the Monday afternoon session on Federal-City relationships. Mayor W. G. Enloe of Raleigh presided over this session and is shown to Senator Jordan's right. Patrick Healy, Jr., Executive Director of the American Municipal Association, is to the left of Senator Jordan. Healy discussed recent Federal legislation with the delegates.



utive Director, discussed the annexation laws adopted by the 1959 General Assembly, noting that the legislation presented both opportunities and challenges to the cities and towns of the State. Both stressed the importance of planning for growth and the need for a review of present financial policies to make sure that they are realistic in terms of the demands which the cities must meet.

The 50th Anniversary Celebration was held in connection with the Annual Banquet on Monday evening, September 28. J. O. Talley, Jr., City Attorney of Fayetteville and a former president of the League, served as toastmaster. Former presidents of the League who were present were: George W. Coan, Jr., of Winston-Salem (1932-33), Andrew Joyner, Jr., of Greensboro (1934-35), Ben E. Douglas of Charlotte (1937-38), J. E. L. Wade of Wilmington (1938-39), Henry Powell of Henderson (1946-47), Earl H. Tate of Lenoir (1947-48), J. Ray Shute of Monroe (1949-50), Talley (1952-53), J. W. Hoffer of Wallace (1953-54), H. L. Burdette of Greensboro (1954-55) and Marshall C. Kurfees of Winston-Salem (1955-56).

In recognition of her 25 years of devoted service, Mrs. Steed was presented a handsome diamond and platinum watch by the Executive Committee of the League. In making the presentation, Mayor W. G. Enloe of Raleigh, Vice President of the League, expressed the League's appreciation for Mrs. Steed's work and noted that she had made the job of all North Carolina city officials easier.

Joe Berrier, Street Superintendent of Winston-Salem, received the George C. Franklin Award in ceremonies at the Banquet. Berrier received the Award as a result of being named the outstanding member of the Fifth Annual Municipal Administration Class conducted by the Institute of Government. The award is made by the League each year in memory of George C. Franklin, its former General Connsel.

(Above) The Finance Officers hear from (left) W. E. Easterling, Secretary of the Local Government Commission, and (right) Henry W. Lewis, Assistant Director of the Institute of Government. Ralph L. Dixon, Finance Director for Winston-Salem and President of the Finance Officers Association, presides.

(Below-top left) City Planners listen to J. Ben Rouzie, City-County Planning Director for Winston-Salem and Forsyth County.

(Below—top right) Jim Carter, City Manager of Gastonia (right) presides over the Managers' session at which Gen. James R. Townsend, City Manager of Greensboro, and Milton S. Heath, Jr., Assistant Director of the Institute of Government, discuss the implications of the small watershed enabling legislation for cities and towns.

(Below—bottom left) Rupert L. Benson, Wrightsville Beach Clerk, and J. P. Francis, City Clerk of Concord, at the group session for Clerks.


(Below—bottom right) Discussion of annexation problems continued in the group meeting for governing board members of smaller towns. Here, John Morrisey, League General Counsel, speaks.












At the Annual Luneheon on Tuesday, delegates hear Robert F. Kennedy, former Chief Counsel, Select Committee of the United States Senate on Improper Activities in the Labor or Management Field.

To guide the League in its 51st year, the delegates selected as President Greensboro's City Manager, General James R. Townsend. Other officers elected were: First Vice President, Mayor W. G. Enloe of Raleigh; Second Vice President, Mayor W. F. Carter, Jr., of Mount Airy; Third Vice President, Mayor James S. Smith of Charlotte.

Elected to the Board of Directors, in addition to Past President Eller, were: Mayor J. Stanley Vinson of Ahoskie; City Manager C. L. Barnhardt of Jacksonville; Mayor Melvin G. Cording of Wallace; City Manager N. Jack Maynard of Wilson; Mayor Ferd L. Harrison of Scotland Neck; Mayor Carroll V. Singleton of Henderson; Mayor R. A. Hedgepeth of Lumberton; Mayor Thomas B. Hunter of Rockingham; Councilman George D. Lentz of Winston-Salem; City Attorney R. Lewis Alexander of Elkin; Mayor Harry L. Riddle of Morganton; and Mayor A. V. Edwards of Hendersonville.

Transfer of the gavel. Greensboro City Manager General James R. Townsend, in-coming President of the North Carolina League of Municipalities, receives the symbol of the office from the retiring President, Mayor Earl W. Eller of Asheville.



Directory of City Officials in North Carolina

This directory of the officials of the cities and towns of North Carolina is arranged alphabetically within five classes, based on 1950 population: (I) cities with populations of 10,000 and above; (II) cities with populations of 5,000 to 10,000; (III) cities with populations of 2,500 to 5,000;

(IV) cities with populations of 1,000 to 2,500; and (V) cities with populations of less than 1,000. In addition to the directory of officials, infor-

mation is also given, when available, on the date of incorporation, the origin of the town's name, land area, assessed valuation and tax rate, and

population.

The dates of incorporation which are given for each city and town are the earliest dates found. They sometimes refer to an act "to establish a town," or an act "to encourage the growth of a town" rather than an act "to incorporate a town." Particularly in the case of those towns formed during the 18th Century, the earliest act found which authorizes the establishment of a town, the laying out of boundaries, and the appointment of governing officials, has been cited as the charter.

In many cases, a town was never operative under the original charter and was re-incorporated at a later date; in other cases, original charters were repealed and others substituted. In both of these circumstances, the original dates are given, without reference to subsequent charters.

The origin of the names of cities and towns has been taken from *The State Magazine*, from Bill Sharpe's *A New Geography of North Carolina*, and from *How They Began—The Story of North Carolina County, Town and Other Place Names*, compiled by workers of the WPA Writer's Program in North Carolina.

The land areas given are those reported in *The Municipal Year Book*, 1958, and information on assessed valuation and tax rates is from *Statistics of Taxation*, 1958, published by the North Carolina Department of Tax Research. Population data are from the United States Bureau of the Census. unless otherwise noted.

The pictures of the city and town halls have been supplied through the courtesy of the municipal officials in each case.

I. Cities with Populations of 10,000 and Above

Albemarle

Albemarle (Stanley County) was chartered in 1857 [Ch. 119, N. C. Pr. Laws, 1856-57 Session], and took its name from General George Monck, Duke of Albemarle and a Lord Proprietor of North Carolina.

It had 5.6 square miles of land in January 1958. Its real and personal property was valued in 1957 at \$18,700.692. Its tax rate for the fiscal year 1957-58 was \$1.50. Its retail sales were estimated in 1957 to be \$2,829,800. According to the U. S. Census, 1,382 people lived within its limits in 1900; and this number increased to 11,798 in 1950.

Mayor
Commissioner
Commissioner
Commissioner
Commissioner
Commissioner
Clerk
Accountant
Treasurer
Tax Collector
Attorney
Chief of Police
Fire Chief
Engineer
Water & Sewer Supt.
Building Inspector

D. A. Moose
George C. McManus
Robert H. Morgan
E. M. Langley, Sr.
Edward G. Harwoud
Frank F. Thompson
Henry T. Deane
Henry T. Deane
Henry T. Deane
Henry T. Deane
Henry C. Doby, Jr.
C. C. Tarleton
C. E. Morris
G. H. Ehringer
George S. Moore
L. H. Kirkpatrick

Asheville

Asheville (Buncombe County) was chartered in 1797 [Ch. 54, N. C. Laws, 1797 Session], and took its name from Samuel Ashe of New Hanover, Governor of North Carolina (1795-98).



It had 14.8 square miles of land in January 1958. Its real and personal property was valued in 1957 at \$85,638,530. Its tax rate for the fiscal year 1957-58 was \$1.56. Its retail sales were estimated in 1957 to be \$11,759,500. According to the U. S. Census, 38 people lived within its limits in 1800; and this number increased to 502 in 1850, and to 14,694 in 1900, and to 53,000 in 1950.

Mayor Councilman Councilman Councilman Councilman Councilman Manager E. W. Eller Carter M. Preslar Clarence E. Morgan Frank M. Mulvaney Theodore B. Sumner W. F. Algary Weldon Weir Margaret Sumons Accountant
Treasurer
Tax Collector
Purchasing Agent
Attorney
Chief of Police
Fire Chief
Dir. of Public Safety
City Engineer
Water & Sewer Snpt.
Chm., Planning Bd.
Planning Dir.
Building Inspector
Chm., Bd. of Adj.
Recreation Dir.

Mrs. Mary Eudy
Weldon We.r
Fayne Bradley
J. T. Hocking
O. E. Starnes, Jr.
A. R. Sluder
J. C. Fitzgereld
Carl B. Hyatt, Jr.
P. Greer Johnson
Jesse Ja.,ne
J. M. Coleman
John Hampton
Paul Dutcher
Herschel Harkins
Augusta Barnett

Burlington



Burlington (Alamance County) was chartered in 1866 [Ch. 19, N. C. Pr. Laws, 1866 Session]. The town was called Company Shops until the name was changed in 1887 by a committee.

It had 7.9 square miles of land in January 1958. Its real and personal property was valued in 1957 at \$68,-

422,575. Its tax rate for the fiscal year 1957-58 was \$1.60. Its retail sales were estimated in 1957 to be \$5,678,500. According to the U. S. Census, 1,716 people lived within its limits in 1890; and this number increased to 3,692 in 1900, and to 24,560 in 1950.

C. Almon McIver
Jack M. Euliss
W. E. Leloudis
Guy E. Barker
Roger B. Morris
Mackintosb, Jr. Mayor Conncilman Councilman Councilman Councilman City Manager Clerk Roger B. Morris
D. Mackintosb, Jr.
R. P. Pope
R. P. Pope
R. P. Pope
M. R. McIver
W. D. Madry
Alfred H. Garner
R. C. Fortunc
W. M. Garrisou
D. Y. Brannock
R. E. Garriso
L. T. Smitn
Joe C. Davidsou J. D. Accountant Treasurer Tax Collector Tax Collector
Attorney
Chief of Police
Fire Chief
City Engineer
Dir. of Pub. Utilities
Chm., Planning Bd.
Building Inspector
Recreation Dir. Joe C. Davidson

It had 4.2 square miles of land in January 1958. Its real and personal property was valued in 1957 at \$31,-854,813. Its tax rate for the fiscal year 1957-58 was \$1.25. Its retail sales were estimated in 1957 to be \$3,108,500. According to the U. S. Census, 878 people lived within its limits in 1870; and this number increased to 7,910 in 1900, and to 16,486 in 1950.

Mayor Alderman Alderman Alderman Alderman Alderman Alderman Clerk Treasurer Tax Collector Attorney Chief of Police Fire Chief Engineer Water & Sewer Supt. Building Inspector Recreation Dir.

Jas. G. McCachern
S. L. Myers
Alfred M. Brown
T. M. Schramm
E. E. Barricr
H. G. Blackwelder
E. E. Broadway
J. P. Francis
J. P. Francis
J. P. Francis
R. L. Warren
A. L. Murr
C. L. Miller
Walter L. Fur
Don T. Howell
Ross A. Lentz
Bert A. Weeks Jas. G. McCachern

Elizabeth City



Elizabeth City (Pasquotank County) was chartered in 1793 [Ch. 55, N. C. Laws, 1793 Session], and took its name either from Queen Elizabeth or from Elizabeth Tooley, on whose lands the town was built. The name was Reading until it was changed in 1794 to Eliza-

beth [Ch. 58, N. C. Laws, 1794 Session].

It had 2 square miles of land in January 1958. Its real and personal property was valued in 1957 at \$19,-496,300. Its tax rate for the fiscal year 1957-58 was \$1.60. Its retail sales were estimated in 1957 to be \$2,579,700. According to the U.S. Census, 132 people lived within its limits in 1800; and this number increased to 6,388 in 1900, to 12,685 in 1950.

Mayor Councilman Councilman Councilman Councilman Councilman Councilman Manager Clerk Accountant Tax Collector Attorney
Chief of Police
Fire Chief Engineer Water & Sewer Supt. Chm., Planning Bd. Building Inspector Levin B. Culpepper
C. E. Richardson
J. J. Gaskins
W. H. Tunstal'
A. P. Midgatt
W. L. Stanley
W. E. Ingram
E. T. Hyman
H. K. Houtz
H. K. Houtz
H. K. Houtz
J. K. Wilson, Jr.
W. C. Owens
D. M. Jones
E. T. Hyman
R. W. Luthet
Frank Kramer, Jr.
E. T. Hyman

Durham



Durham (Durham County) chartered in 1866 [Ch. 25, N. C. Pr. Laws, 1866-67 Session], and took its name from Dr. Bartlett Durham, physician, who gave land for the railroad station.

It had 21.9 square miles of land in January 1958. Its real and personal property was valued in 1957 at \$164,-956,108. Its tax rate for the fiscal year 1957-58 was \$1.46. Its retail sales were estimated in 1957 to be \$11,962,500. According to the U.S. Census, 2,041 people lived within its limits in 1880; and this number increased to 7,910 in 1900, and to 71,311 in 1950.

E. J. Evans Floyd Fletcher E. J. Evans
Floyd Fletcher
Charles Steef
J. S. Stewart
J. E. Strawbridge
Scovill Wannamaker
R. W. Grabarek
Mrs. R. O. Everett
James R. Hawkins
Luther H. Barbour
W. A. Biggs
Dr. R. S. Rankin
Vance E. Fisher
George H. Aull, Jr.
Mrs. Elsie N. Jones
D. H. Umstead
Mrs. Elsie N. Jones
R. A. Sorrell
A. T. Crutchfield
C. V. Jones
W. W. Pleasants
C. L. Cox
John A. Andrea
D. M. Williams
N. L. Clay
Paul Brooks
E. H. Johnson
Lohn Berry Alderman Clerk Accountant Treasurer Tax Collector Purchasing Agent Purchasing Agent
Attorney
Chief of Police
Fire Chief
Engineer
Water & Sewer Supt.
Chm., Planning Bd.
Planning Dir.
Building Inspector
Chm., Bd. of Adj.
Recreation Dir. E. H. Johnson John Berry C. R. Wood

Fayetteville

Fayetteville (Cumberland County) was chartered in 1762 [Ch. 14, N. C. Laws, 1762 Session] as Cambelton. Its name was changed to Fayetteville in 1783 [Ch. 25, N. C. Laws, 1783 Session] in honor of General Lafayette, the first town so to honor the Marquis.

It had 14.1 square miles of land in January 1958. Its real and personal property was valued in 1957 at \$69,-243,237. Its tax rate for the fiscal year 1957-58 was \$1.08. Its retail sales were estimated in 1957 to be \$9,342,300. According to the U. S. Census, 1.656 people lived within its limits in 1800; and this number increased to 4,646 in 1850, to 4,670 in 1900, and to 34,715 in 1950.

Mayor Councilman Councilman Councilman Councilman Manager Clerk Treasurer Tax Collector Tax Collector Attorney Chief of Police Fire Chief City Engineer Chm., Planning Bd. Plarning Dir. Building Inspector Chm., Bd. of Adj. Recreation Dir.

George B. Herndon George B. Herndon
Eugene Plummer
J. W. Pate, Jr.
Ernest L. Massei
Sol C. Rose
G. W. Ray
Mrs. Louise W. Talbot
Mrs. Louise W. Talbot
Jarvis Jones
J. O. Tally, Jr.
L. F. Worrell
C. A. Cain
W. W. Baker
Karl Sloan
R. A. Rumbough R. A. Rumbough H. F. Bowen James Teabeaut Selwyn Orcutt

Charlotte



Charlotte (Mecklenburg County) was chartered in 1766 [Ch. 11, N. C. Laws, 1766 Session], and took its name from Queen Charlotte Sophia of Mecklen-burg-Schwerin, wife of George III.

It had 33.2 square miles of land in January 1958. Its real and personal property was valued in 1957 at \$436,-677,125. Its tax rate for the fiscal year 1957-58 was \$1.26. Its retail sales were estimated in 1957 to be \$30,939,790. According to the U. S. Census, 122 people lived within its limits in 1800; and this number increased to 1,000 in to 18,091 in 1900, and to 134,042 in this number increased to 1,065 in 1850, 1950.

Mayor Councilman Conneilman Councilman Councilman Councilman Councilman Councilman City Manager Clerk Accountant Treasurer
Tax Collector (Act.) Purchasing Agent Purchasing Agent
Attorney
Chief of Police
Fire Chief
Engineer
Water & Sewer Supt.
Chm., Planning Bd.
Planning Dir.
Building Inspector
Chm., Bd. of Adj.
Recreation Dir.

James S. Smith
Claude L. Albec
Randolph Babcock
Steve W. Dellinger
Herbert Hitch
Brevard S. Myers
Gibson L. Smith
James B. Whittington
William J. Veede
Mrs. Lillian R. Hoffman
George B. Livingston
L. L. Ledbetter
Roy Yarborough
C. E. Beattv
Jobn D. Shaw
Jesse R. James
Donald S. Charles
L. C. Cheek, Jr
Walter M. Franklin
George L. Sihley
William E. Melntyre
James B. Bell
Franklin R. Jackson
Marion Diehl

Mayor

Manager

Concord

Concord (Cabarrus County) chartered in 1798 [Ch. 69, N. C. Laws, 1798 Session], and its name came from the harmonious settlement of a dispute over the site for the town.

Gastonia



Gastonia (Gaston County) was chartered in 1877 [Ch. 52, N. C. Public Laws, 1876-77 Session], and took its name from William Gaston, jurist and author of the State song, "The Old North State."

It had 8.9 square miles of land in January 1958. Its real and personal property was valued in 1957 at \$68,058,361. Its tax rate for the fiscal year 1957-58 was \$1.50. Its retail sales were estimated in 1957 to be \$6,921,200. According to the U. S. Census, 236 people lived within its limits in 1880; and this number increased to 4,610 in 1900, and to 23,069 in 1950.

Mayor
Conneilman
Conneilman
Conneilman
Conneilman
Conneilman
Councilman
Councilman
Councilman
Manager
Clerk
Accountant
Treasurer
Tax Collector
Attorney
Chief of Police
Fire Chief
Dr. of Public Works
Water & Sewer Supt.
Building Inspector
Recreation Dir.

R. A. Ferguson
Robert M. Howard
Tom Ipock
Vic Phillips
James Q. Falls
Dan C. Gunter, Jr.
Ansel P. Cavney
J. S. Cartet
John T. Beam
T. W. States
Vic Phillips
John T. Beam
J. Mack Holland, Jr
G. F. Peninger
John L. Farris
W. Thompson Cox
Gordon L. Dwiggins
Raymond A. Wallace
J. W. Emmett

Goldsboro

Goldsboro (Wayne County) was chartered in 1847 [Ch. 201, N. C. Pr. Laws, 1846-47 Session], and took its name from Major M. T. Goldsborough, civil engineer for the Wilmington & Weldon Railroad.

It had 5.3 square miles of land in January 1958. Its real and personal property was valued in 1957 at \$36,-167.848. Its tax rate for the fiscal year 1957-58 was \$1.46. Its retail sales were estimated in 1957 to be \$4,580.800. According to the U. S. Census, 885 people lived within its limits in 1860; and this number increased to 1,134 in 1870, to 5,877 in 1900, and to 21,454 in 1950.

Mayor
Alderman
Alderman
Alderman
Alderman
Alderman
Alderman
Manager
Clerk
Treasurer
Tax Collector
Attorney
Chef of Police
Fire Chief
Engineer
Water & Sewer Supt.
Chm., Planning Bd.
Buildinz Inspector
Chm., Bd. of Adj.
Recreation Dir,

Scott B. BerkeleFom R. Robinson, Jr
Ray N. Ronse, Jr.
A. T. Hawkins
James E. Rollins
B. S. Bridgers
L. P. Benton. Jr.
Ralph G. Jones
Ralph G. Jones
Frank M. Hauser, Jr
Edwin C. Lock
H. A. Lane
C. Wesley Howell
E. G. Porter, Sr.
Kermit N. Massey
Scott B. Berkelev
Dan Glisson, Jr.
C. F. Dees, Jr,
Robert L. Buckner

Greensboro



Greensboro (Guilford Ceunty) was originally chartered in 1808 [Ch. 75, N. C. Laws, 1808-09 Session], and took its name from General Nathanael Greene, leader of the patriot forces at the battle of Guilford Courthouse.

It had 49.6 square miles of land in January 1958. Its real and personal property was valued in 1957 at \$374,583.803. Its tax rate for the fiscal year 1957-58 was \$1.18. Its retail sales were estimated in 1957 to be \$22,625,400. According to the U. S. Census, 497 people lived within its limits in 1870; and this number increased to 2,105 in 1880, to 10,035 in 1900, and to 74,389 in 1950.

Mayor
Councilman
Counc

Greenville



Greenville (Pitt County) was originally chartered in 1771 [Ch. 18, N. C. Laws, 1771 Session] as Martinsborough. In 1786 the name was changed to Greensville [Ch. 67, N. C. Laws, 1786 Session] and a year later it was changed to Greenville. It took its name from Nathanael Greene, Revolutionary Commander.

It had 5.5 square miles of land in

January 1958. Its real and personal property was valued in 1957 at \$27,-399,386. Its tax rate for the fiscal year 1957-58 was \$1.32. Its retail sales were estimated in 1957 to be \$3,299,600. According to the U. S. Census, 174 people lived within its limits in 1800; and this number increased to 1,893 in 1850, to 2,565 in 1900, and to 16,724 in 1950.

Mayor
Councilman
Councilman
Councilman
Councilman
Councilman
Manager
Clerk
Accountant
Treasurer
Tax Collector
Attorney
Chief of Police
Fire Chief
Engineer
Water & Sewer Supt.
Chm., Planning Bd.
Building Inspector
Chm., Bd. of Adj.
Recreation Director

S. Eugene West
Dr. M. W. Aldridge
W. S. Stafford
Charles M. King
C. W. Harvey, Jr.
Leonard P. Bloxam
H. H. Duncan
Leonard P. Bloxam
W. C. Harria
W. N. Mocre
R. B. Lee
S. G. Gibbs
George W. Gardner, 3r.
C. A. Holliday
K. R. Rowe
F. L. Little, Jr.
J. W. Wilson
James W. Butler
J. Gordon Goodman, Jr.

Henderson


Henderson (Vance County) was chartered in 1841 [Ch. 59, N. C. Laws, 1840-41 Session], and took its name from Leonard Henderson, Chief Justice of the North Carolina Supreme Court (1829-33).

It had 6.1 square miles of land, in January 1958. Its real and personal property was valued in 1957 at \$18,-225.964. Its tax rate for the fiscal year 1957-58 was \$1.50. Its retail sales were estimated in 1957 to be \$2,475,000. According to U. S. Census, 186 people lived within its limits in 1860; and this increased to 545 in 1870, to 3,746 in 1900, and to 10,996 in 1950.

Mayor
Alderman
Clerk
Accountant
Treasurer
Tax Collector
Furchasing Agent
Attorney
Chief of Police
Fire Chief
Dir. of Public Works
Water System Supt.
Chm., Planning Bd.
Building Inspector
Recreation Dir.

Carroll V. Singleton
Robert L. Daniel
Opie Frazier, Jr.
George V. Boyd
Glenn W. Powers
A. J. Finch
Louis D. Horner
R. B. Harrison
C. E. Greene
W. G. Royster
W. G. Royster
W. G. Royster
W. G. Royster
W. H. Neathery
J. H. Zollicoffer
C. C. Harris
C. G. Eliis
T. D. Gupton
Harold W. Robertson
S. T. Peace, Jr.
W. H. Boyd
Billy O. Williams

Hickory



Hickory (Catawba County) was chartered in 1863 [Ch. 20, N. C. Pr. Laws, 1863 Session] as Hickory Tavern. The name was changed in 1873 to Hickory [Ch. 23, N. C. Pr. Laws, 1873-74 Session]. It took its name from a log tavern, built in the 1850's by a descendant of the owner of the Lands of Weidner.

It had 6.8 square miles of land in January 1958. Its real and personal property was valued in 1957 at \$42,-502,403. Its tax rate for the fiscal year 1957-58 was \$1.53. Its retail sales were estimated in 1957 to be \$4,749,500. According to the U.S. Census, 2,023 people lived within its limits in 1900; and this number increased to 14,755 in 1950.

Julian G. Whitener
Hugh H. Abne
Foy C. Hefner
George N. Hutton, Jr.
J. Robinson
John W. Watts
J. Paul Aiken
Richard W. Mayo
Mrs. Margaret H. Bancom
Mrs. T. P. Lewis
T. J. McIntosh, Jr.
T. J. McIntosh, Jr.
A. W. Miiera
E. G. Moser
Emmett C. Wills
A. Glenn Buchanan
E. G. Moser
C. Gienn Sigmon
S. L. Hoyle
Robert M. Bush
C. H. Davis, Jr.
Carl F. Johnson
James J. Kiser, Ji.
Walter J. Parker Mayor Alderman Alderman Alderman Alderman Alderman Alderman Manager Clerk Accountant Treasurer Tax Collector Purchasing Agent Purchasing Agent
Attorney
Chief of Police
Fire Chief
Dir. of Public Works
Water & Sewer Supt.
Chm., Planning Bd.
Planning Dir.
Building Inspector
Chm., Bd. of Adj.
Recreation Dir.

High Point

High Point (Guilford County) was chartered in 1859 [Ch 218, N. C. Pr. Laws, 1858-59 Session], and was so named because it was the highest point on the North Carolina Railroad.

It had 11.0 square miles of land in January 1958. Its real and personal property was valued in 1957 at \$146,-575.468. Its tax rate for the fiscal year 1957-58 was \$1 1801. Its retail sales were estimated in 1957 to be \$7,843,-100. According to the U. S. Census, 991 people lived within its limits in 1880; and this number increased to 4,163 in 1900, and to 39,973 in 1950.

Mayor	J. H. Washburn
Councilman	Hobert M. Bryant
Councilman	H. G. Ilderton, Sr.
Councilman	B. G. Leonard
Councilman	Jas. D. McNeill
Councilman	J. B. Phillips
Councilman	Lynwood Smith
Manager	T. E. Hinson
Cierk	Mrs. Lois W. Smith
Accountant	H. L. Crowe
Treasurer	Mrs. Lois W. Smi'h
Tax Collector	Hacold Black
Purchasing Agent	A. R. McMull ar
Attorney	Knox Walker
Chief of Police	C. C. Stoker
Fire Chief	C. S. Canady
Dir. of Public Works	George B. Dean
Dir. of Pub. Utilities	L. C. Wliliams, Jr.
Chm., Planning Bd.	R. D. Tillson
Planning Dir.	Robert M. Griffia
Building Inspector	A. R. Strange
Chm., Bd. of Adj.	Horace S. Haworth
Recreation Dir.	Jesse L. Taylor

Kinston

Kinston (Lenoir County) was originally chartered in 1762 [Ch. 13, N. C. Laws, 1762 Session] as Kingston. The Laws, 1762 Session as Kingston. The name was changed in 1784 to Kinston [Ch. 46, N. C. Laws, 1784 Session], in 1833 to Caswell [Ch. 170, N. C. Laws, 1833 Session], and in 1834 back to Kinston [Ch. 128, N. C. Laws, 1934 Session] Session 1.

It had 8.6 square miles of land in January 1958, Its real and personal property was valued in 1957 at \$40,-641,984. Its tax rate for the fiscal year 1957-59 was \$1.15. Its retail sales were estimated in 1957 to be \$3,485,900. According to the U. S. Census, 107 people lived within its limits in 1800; and this number increased to 455 in 1850, to 4,106 in 1900, and to 18,336 in 1950.

Mayor	Guy Ellio.t
Alderman	J. F. LaRoque
Alderman	Mrs. J. J. Hannibal
Aloerman	Simon C. Sitterso
Manager	Max Holland
Clerk	T. W. Heath
Treasurer	T. W. Heath
Accountant	T. W. Heath
Tax Collector	T. W. Heath
Attorney	George B. Greene
Chief of Police	Marion Haskins
Fire Chief	Joseph T. Hailsy
Streets	Milton C. Croom
Dir. of Public Works	(Vacant)
Chm., Planning Bd.	George B. Greene
Building Inspector	Deyo Southerland
Recreation Dir.	W. L. Fay

Lexington

Lexington (Davidson County) was chartered in 1827 [Ch. 51, N. C. Pr. Laws, 1827 Session], and took its name from the battle at Lexington, Massachusetts.

It had 5.3 square miles of land in January 1950. Its real and personal property was valued in 1957 at \$32,-734,163. Its tax rate for the fiscal year 1957-58 was \$1.05. Its retail sales were estimated in 1957 to be \$3,257,800. According to the U.S. Census, 475 people lived within its limits in 1870; and this number increased to 1,234 in 1900, and to 13,571 in 1950.

Mayor	C. V. Sink
Councilman	B. C. Young, Jr.
Councilman	Archie Hames
Councilman	Arnold Weaver
Councilman	Arnold Tesh
Councilman	Arnold Walser
Cauncilman	J. L. Peeler, Jr.
Manager	Eugene T. Morris
Clerk	Eugene T. Morris
Accountant	Ralph L. Musgrave
Treasurer	Ralph L. Musgrave
Tax Collector	O. B. Stokes
Attorney	P. V. Critcher
Chief of Police	Vernon G. Price
Fire Chief	Norman Owen
Dir. of Public Works	Brooks Cole
Water & Sewer Supt.	W. M. Beck
Chm., Planning Bd.	J. V. Moffitt
Building Inspector	Norman C. Gambrell

Monroe

Monroe (Union County) was chartered in 1844 [Ch. 48, N. C. Pr. Laws, 1844-45 Session], and took its name from President James Monroe.

It had 54 square miles of land in January 1958. Its real and personal property was valued in 1957 at \$10, 738 075. Its tax rate for the fiscal year 1957-58 was \$1.38. Its retail sales were estimated in 1957 to be \$2,276,500. According to the U.S. Census, 224 people lived within its limits in 1850; and this number increased to 448 in 1870, to 2,427 in 1900, and to 10,140 in 1950.

2,121 III 1500, and	to 10,140 III 130
Mayor	Fred M. Wilso
Alderman	Zeb F. Jon
Alderman	Edwin Nive
Aloermau	Robert B. Ne
City Manager	James E. Hink
Clerk	Clara H. Smit
Municipal Accountant	J. E. Bev
Freasurer	J. E. Hink
Fax Collector	D. H. Hinso
Attorney	O. L. Richardso
Chief of Police	A. A. Maune
Fire Chief	J. A. Helm
City Engineer	T. C. Do
Water Supt.	John Gier
Chin., Planning Bd.	R. A. Will
Building Inspector	Hal J. Cor
Chm., Bd. of Ad:	Rov H. Moo

New Bern

New Bern (Craven County) was chartered in 1723 [Ch. 13, N. C. Laws, 1723 Session], and took its name from Bern, Switzerland, the homeland of its

founder, Baron De Graffenried.

It had 4.8 square miles of land in January 1958. Its real and personal property was valued in 1957 at \$17,-600.899. Its tax rate for the fiscal year 1957-58 was \$1.50. Its retail sales were estimated in 1957 to be \$3,362,100, ranking 19th. According to the U.S. Census, 2,467 people lived within its limits in 1800; and this number increased to 4,681 in 1850, to 9,090 in 1900, and to 15,812 in 1950.

Mayor	Ro	bert L. Stallings, Jr.
Alderman		Lloyd T. Giliikin
Alderman		Paul M. Cox
Alderman	Mrs.	Kathleen S. Orringer
Alderman		George L. Ballard
Alderman		Dale T. Millns
City Manager		Clifford Pace
Clerk		H. E. Russell
Municipal Accountan	t	Clifford Pace
Treasurer		H. E. Russell
Tax Collector		John F. Rhodes, Jr
Attorney		A. D. Ward
Chief of Police		James E. Pearsall
Fire Chief		J. D. Reece
Utilities Dir.		W. B. Bartling
Chm., Planning Bd.		Edward C. Howard
Building Inspector		Cedric Boyd
Chm., Bd. of Adj.		S. T. Lewis
Recreation Dir.		W. F. Pierce, Jr.

Raleigh



Raleigh (Wake County) was chartered in 1794 [Ch. 59, N. C. Laws, 1794 Session], and took its name from Sir Walter Raleigh.

It had 15.3 square miles of land in January 1958. Its real and personal property was valued in 1957 at \$141,-170,788. Its tax rate for the fiscal year was \$1.38. Its retail sales were estimated in 1957 to be \$14,369,400. According to the U.S. Census, 669 people lived within its limits in 1800; and this number increased to 4,518 in 1850, to 13.643 in 1900, and to 65.679 in 1950.

5,045 III 1500, and	to 05,075 III 1550.
layor	W. G. Enlee
Councilman	John Coffey, Sr.
Councilman	J. S. Correll
Conncilman	Jesse Helms
louncilman	Paul Hoover
Councilman	Robert Sessons
Cuncilman	Jim Reid
ity Manager	W. H. Carper
Clerk	Mrs. Mary D. Lassita
Iunicipal Accountant	C. H. Pritchard
reasurer	Mrs. Mary D. Lassiter
Tax Collector	Ervie T. Glovet
Purchasing Agent	S. F. Taylor
litorney	Paul F. Smith
Chief of Police	Tom Davis
Fire Chief	Jack Keeter
Dir. of Public Welfare	W. G. Mann
City Engineer	Vernon Peebles
Jtilities Dir.	E. M. Johnson
Chm., Planning Bd.	Tom Powell
Planning Dir.	A. C. Hall, Jr.
Building Inspector	R. G. Williams
hm., Bd. of Adj.	C. B. Shulenberger
Recreation Dir.	J. M. Chambers

Reidsville



Reidsville (Rockingham County) was chartered in 1873 [Ch. 28, N. C. Pr. Laws, 1873-74 Session], and took its name from Ruben Reid, first settler whose son, David S. Reid, became Governor of North Carolina, 1851-54.

It had 4.2 square miles of land in January 1958. Its real and personal property was valued in 1957 at \$29,-755,959. Its tax rate for the fiscal year 1957-58 was \$1.30. Its retail sales were estimated in 1957 to be \$2,302,300. According to the U. S. Census, 1,316 people lived in its limits in 1880; and this Lumber increased to 3,262 in 1900, and to 11,708 in 1950.

Mayor Councilman Councilman Councilman City Manager Clerk Municipal Accountant Treasurer Tax Collecter Attorney Chief of Police Fire Chief City Engineer Water & Sewer Supt. Building Inspector Chm., Bd. of Adj. Recreation Dir. D. R. Young
C. S. Moore
L. W. Rentz
H. C. Atwater
E. B. Collie
J. L. Womack
R. Baker, Jr.
R. Baker, Jr.
J. L. Womack
J. L. Womack
Jule MeMicnaet
M. F. Lofts Jule McMicnael
M. F. Loftis
H. W. White
W. E. Edens
J. B. Bugher
H. D. Leary
R. L. Blaylock
J. G. Day

Rocky Mount



Rocky Mount (Edgecombe and Nash Counties) was chartered in 1867 [Ch. 95, N. C. Pr. Laws, 1866-77 Session], and took its name from the rocky mounds and ledges on the site near the falls of the Tar River.

It had 7.7 square miles of land in January 1958. Its real and personal property was valued in 1957 at \$56,-302,513. Its tax rate for the fiscal year 1957-58 was \$1.25. Its retail sales were estimated in 1957 to be \$5,124,200. According to the U.S. Census, 357 people lived within its limits in 1880; and this number increased to 2,937 in 1900, and to 27,697 in 1950.

Mayor
Alderman
Aldernan
Aldern

Salisbury

Salisbury (Rowan County) was chartered in 1770 [Ch. 17, N. C. Laws, 1770 Session], and took its name from

Salisbury, England.

It had 6.0 square miles of land in January 1958. Its real and personal property was valued in 1957 at \$42,836,-668. Its tax rate for the fiscal year 1957-58 was \$1.50. Its retail sales were estimated in 1957 to be \$5,336,300. According to the U.S. Census, 645 people lived within its limits in 1800; and this number increased to 1,086 in 1850, to 6,277 in 1900, and to 20,102 in 1950.

Mayor Councilman Councilman Councilman Manager Treasurer Tax Collector Tax Collector Attorney Chief of Police Fire Chief Drr., Public Works Chm. Pianning Bd. Building Inspector Chm., Bd. of Adj. Recreation Dir.

E. Linwood Foil James A. Sparks Paul L. Bernhards L. F. Cox David S. Clay David S. Clay
C. L. Lineback
J. W. Ellis
F. M. Luther
F. M. Luther
J. W. Ellis
D. L. Shule
C. L. Burket
J. A. English
Gregory Peeier
B. D. Phillips
Gordon Earle Gordon Earle Art T. Edwards

Sanford



Sanford (Lee County) was chartered in 1874 [Ch. 76, N. C. Pr. Laws, 1873-74 Session], and took its name from Colonel Sanford, locating engineer of

the Chatham Railroad.

It had 4.5 square miles of land in January 1958. Its real and personal property was valued in 1957 at \$20,593,-805. Its tax rate for the fiscal year 1957-58 was \$1.45. Its retail sales were estimated in 1957 to be \$2,611,200. According to the U. S. Census, 236 people lived within its limits in 1880; and this number increased to 1,044 in 1900. and to 10,013 in 1950.

E. W. Flelds
Lynn Perry
H. H. Brewer
Jesse J. White
Tommy C. Mann Mayor Alderman Alderman Alderman Alderman Tommy C. Main
Roy Stewait
A. Martel Harringtoa
Bernice E. Keily
T. P. Watson
A. B. Harrington
J. C. Muse Cu.
R. C. Rush, Sr.
A. B. Harrington
D. B. Teague
Joe B. Watson
J. O. Bridge.
A. C. Thomas
E. C. Hawley
Fletcher Harris Alderman Alderman Alderman City Manager Clerk Accountant Treasurer Tax Collector Attorney Chief of Police Fire Cinef Streets
Water
Chm., Planning Bd.
Building Inspector
Chm., Bd cf Adj.
Recreation Dir. Fletcher Harris
H. G. Wrenn
Dr. R. O. Humphrey
J. M. Blakesy

Shelby

Shelby (Cleveland County) was chartered in 1843 [Ch. 33, N. C. Pr. Laws, 1842-43 Session], and took its name from Colonel Isaac Shelby, a Revolutionary commander.

It had 7.1 square miles of land in January 1958. Its real and personal property was valued at \$28,332,244. Its tax rate for the fiscal year 1957-58 was \$.80. Its retail sales were estimated in 1957 to be \$3,229,500. According to the U. S. Census, 990 people lived within its limits in 1880; and this number increased to 1,874 in 1900, and to 15,-508 in 1950.

Mayor Alderman Alderman Alderman Alderman Clerk Accountant Treasurer Tax Collector Attorney Chief of Police Fire Chief Engineer
Water & Sewer Supt.
Building Inspector
Com., Bd. of Adj.
Recreation Dir.

H. S. Woodson
Lester D. Roark
James G. Henderson
Earl H. Lutz
George Corn
Reeves Forney
Darcilla Carpenter
Reeves Forney
Reeves Forney
A. A. Powelf
W. K. Hardin
James Reid
Marion Fackard
Robert Van Sieen
Z. C. Mauncy
David White
Robert Hartley H. S. Woodson Robert Hartley

Statesville



Statesville (Iredell County) chartered in 1789 [Ch. 30, N. C. Laws, 1789 Session], and took its name from its location at a stage coach stop at an intersection of "state roads".

It had 6.3 square miles of land in January 1958. Its real and personal property was valued in 1957 at \$30,-983,849. Its tax rate for the fiscal year 1957-58 was \$1.00 Its retail sales were estimated in 1957 to be \$3,358,100. According to the U. S. Census, 95 people lived within its limits in 1800; and this number increased to 215 in 1850, to 3,141 in 1900, and to 16,901 in 1950.

Mayol
Councilman
Manager
Clerk
Accountant
Treasnrer
Purchasing Agent
Attorney
Chief of Police
Fire Chief
Water & Sewer Supt.
Cim., Planning Bd.
Planning Dir.
Building Inspector
Chm., Bd. of Adj.
Recreation Dir.

J. Garner Bagoal, Jr.
C. N. Steelt
P. W. Shill, Jr.
P. W. Shell
J. C. McNeely, J.
Earl L. Teague
Paul Lingle
Herman E. Dickerson
A. E. Guy
Jano and Jones
A. E. Guy
Frank W. Crowson
Edward F. Holcomb
W. S. Kivett
C. H. Davis
Marshall W. Deal
R. A. White
Jack Springer

Thomasville



Thomasville (Davidson County) was chartered in 1857 [Ch. 107, N. C. Pr. Laws, 1856-57 Session], and took its name from John W. Thomas, State Senator, 1854-58, whose home was first erected here.

It had 6.0 square miles of land in January 1958. Its real and personal property was valued in 1957 at \$24,-126,452. Its tax rate for the fiscal year 1957-58 was \$1.46. Its retail sales were estimated in 1957 to be \$2,115,000. According to the U. S. Census, 308 people lived within its limits in 1860; and this number increased to 751 in 1900, and to 11,154 in 1950.

Mayor
Councilman
Councilman
Councilman
Councilman
Councilman
Councilman
Manager
Clerk
Accountant
Treasurer
Tax Collector
Attorney
Chief of Police
Fire Chief
Dir, of Public Works
Water and Sewer Supt.
Chm., Planning Bd.
Bullang Inspector
Chm., Bd. of Adj.
Recreation Dir.

George L. Hundley
Doak Finch
Joe W. Bales
A. L. Ellhote
G. E. Whitten
T. E. Johnson
W. T. Green, Jr.
Eva Jones
Eva Jones
Eva Jones
Eva Jones
Kyle Williams
Ford M. Meyers
Paul M. Shore
Lindsay Loftin
Lex E. Honeycutt
Clarence Robbins
George D. Finch
James F. Miller
L. C. Dillo.
J. D. Foust

Wilmington

Wilmington (New Hanover County) was chartered in 1739 [Ch. 4, N. C. Laws, 1739 Session], and took its name from Spencer Compton, the Earl of Wilmington, patron of Governor Gabriel Johnston, who sponsored the founding of the town.

It had 10.4 square miles of land in January 1958. Its real and personal property was valued in 1957 at \$68,028,899. Its tax rate for the fiscal year 1957-58 was \$2.00. Its retail sales were estimated in 1957 to be \$7,936,900. According to the U. S. Census, 1,689 people lived within its limits in 1800; and this number increased to 7,264 in 1850, to 20,976 in 1900, and to 45,043 in 1950.

Mayor
Councilman
Clierk
Mrs.
Municipal Accountant
Treasurer
Trax Collector
Purchasing Agent
Attorney
Chief of Police
Fire Chief
City Engineer
City Engineer
City Engineer
Lir. Puhlic Utilities
Chm., Planning Bd.
Bulding Inspector
Cnm., Bd. of Adj.
Recreation Dir.

E. S. Capra
W. Ronald Larg
J. H. Batuylos
Amy B. Southerland
D. B. Padget
W. Ronald Lang
Sam Johnson
Sam Johnson
Sam Johnson
Licero P. Yow
J. J. Padrich
J. A. West
Robert F. Coleman
C. F. Cburchill
W. A. Fonveille
S. Warren Sanderr
N. L. Foy
Arnold Peterson

Wilson



Wilson (Wilson County) was chartered in 1849 [Ch. 247, N. C. Pr. Laws, 1848-49 Session], and took its name from Louis D. Wilson, state senator from Edgecombe County and a general in the Mexican War.

It had 6.8 square miles of land in January 1958. Its real and personal property was valued in 1957 at \$38,-907,654. Its tax rate for the fiscal year 1957-58 was \$1.20. Its retail sales were estimated in 1957 to be \$3,744,200. According to the U. S. Census, 960 people lived within its limits in 1860; and this number increased to 8,225 in 1900, and to 23,010 in 1950.

Mayor
Commissioner
Commissioner
Commissioner
Commissioner
Commissioner
Commissioner
Commissioner
Commissioner
City Manager
Clerk
Director of Finance
Treasurer
Tax Collector
Purchasing Agent
Attorney
Chief of Police
Fire Chief
Dir. of Public Works
Utility Dir.
Chm., Planning Bd.
Building Inspector
Chm., Bd. of Adj.
Recreation Dir.

John D. Wilsen
H. P. Benton, Jr.
Earl Bradbury
T. I. Hackney, Jr
Ebgar Norris
T. L. Watson, J.
Winniett Peters
N. Jack Maynard
Troy T. Lynn
Troy T. Lynn
Edward Warren
Blanche Woolar?
Bruce Boyette
Lucas, Rand and Rose
A. A. Privette
Tyrus Bisset;
J. S. Goodman, Jr.
Kermit D. Stewart
Talmadge Narron
Don T. English
Dr. T. J. Blackshear, Jr.
J. B. Gillette

Winston-Salem



Winston-Salem (Forsyth County) was chartered in 1915 [Ch. 180, N. C. Pr. Laws, 1915 Session], and took its name from Winston, which was incorporated in 1859, and Salem, which was incorporated in 1856. Winston took its name from Revolutionary Major John Winston and Salem took its name from the Hebrew, Sholom, meaning neace

It had 30.7 square miles of land in January 1958. Its real and personal property was valued in 1957 at \$270,-662,991. Its tax rate for the fiscal year 1957-58 was \$1.60. Its retail sales were estimated in 1957 to be \$17,645,900. According to the U. S. Census, 48,395 people lived within its limits in 1920; and this number increased to 87,811 in 1950.

Mayor
Alderman
Alderm

II. Cities with Populations of 5,000 to 10,000

Asheboro

Dec., 1959-Feb., 1960



Asheboro (Randolph County) was chartered in 1796 [Ch. 76, N. C. Laws, 1796 Session], and took its name from Samuel Ashe, Governor of North Car-

olina, 1795-98.

It had 3.5 square miles of land in January 1958. Its real and personal property was valued in 1957 at \$22,-315,397. Its tax rate for the fiscal year 1957-58 was \$1.40. Its retail sales were estimated in 1957 to be \$3,093,700. According to the U. S. Census, 176 people lived within its limits in 1850; and this number increased to 992 in 1900, and to 7,701 in 1950.

Mayor
Commissioner
Commissioner
Commissioner
Commissioner
Commissioner
Commissioner
City Manager
Clerk
Treasurer
Tax Collector
Attorney
Chief of Police
Fire Chief
Engineer
Water Snpt.
Building Inspector
Chm., Bd. of Adj.

John C. Bunch
S. L. Cranford
Lloyd E. Brown
H. R. Trollinger, Jr.
Henry Klepacki
Emery C. Loflin
John J. Gray
Charles F. Hughes
John J. Gray
Charles F. Hughes
Archie L. Smith
Clarence J. Lovett
Clarence Rush
W. T. Cox
W. T. Cox
James L. Prillaman
Dr. O. L. Presnell

Belmont

Belmont (Gaston County) was chartered in 1895 [Ch. 97, N.C. Pr. Laws, 1895 Session] and was first called Garibaldi for the man who built the railroad water tank, but in 1886 it was renamed by the Benedictines, who founded a school here, for August Belmont, a New York Congressman.

Its real and personal property was valued in 1957 at \$13,902,014. Its tax rate for the fiscal year 1957-58 was \$1.10. According to the U. S. Census, 4,356 people lived within its limits in 1940; and this number increased to 5,330 in 1950.

3,550 MI 1000

Mayor Commissioner Commissioner Commissioner Commissioner Commissioner Clerk Accountant Treasurer Lawrence A. Brown
W. Price Han?
J. Dewey Lingerfelt
Lige A. Abernathy
Robert L. Stowe, Jr.
R. Dave Hail
Harley B. Gaston
Walter Charnley Company
Harley B. Gaston

Tax Collector Purchasing Agent Attorney Chief of Police Fire Chief Street Supt. Water Supt. Sewer Supt. Building Inspector Mrs. Edith S. Bowen
M. E. Stewart
Harley B. Gaston
Frank E. Carpenter
John A. Limerick
M. E. Stewart
Ralph Warren
Ralph Warren
M. E. Stewart

Chapel Hill

Chapel Hill (Orange County) was originally chartered in 1819 [Ch. 80, N. C. Pr. Laws, 1819 Session], and took its name from the Church of England New Hope Chapel which once stood at the crossroads on this wooded hill.

It had 1.8 square miles of land in January 1957. Its real and personal property was valued in 1957 at \$25,-173,330. Its tax rate for the fiscal year 1957-58 was \$.95. According to the U. S. Census, 831 people lived within its limits in 1880; and this number increased to 1,099 in 1900, and to 9,177 in 1950.

Mayor
Alderman
Alderman
Alderman
Alderman
Alderman
Alderman
Alderman
City Manager
Clerk
Accountant
Attorney
Chief of Police
Fire Chief
Chm., Planning Bd.
Building Inspector
Chm., Bd. of Adj.

Oliver K. Cornwell
Panl W. Wager
F. E. Strowd
Hubert Robinson, Sr.
Adelaide Walters
Roland McClamroch
Roland Gidnz
Thomas D. Rose
Mary Lovejov
Thomas D. Rose
J. Q. LeGrand
W. D. Blake
J. S. Boons
Frank Umstead
Howard L. Stewart
J. T. Dobbins

Dunn

Dunn (Harnett County) was chartered in 1877 [Ch. 23, N. C. Pr. Laws, 1887 Session], and took its name from Bennett R. Dunn, construction engineer of the Atlantic Coast Line Railroad.

It had 2.4 square miles of land in January 1958. Its real and personal property was valued in 1957 at \$11,-307,230. Its tax rate for the fiscal year 1957-58 was \$1.60. Its retail sales were estimated in 1957 to be \$2,117,900. According to the U.S. Census, 419 people lived within its limits in 1890; and this number increased to 1,072 in 1900, and to 6,316 in 1950.

Mayor
Commissioner
Commissioner
Commissioner
Commissioner
City Manager
Clerk
Accountant
Treasurer
Tax Collector
Purchasing Agent
Attorney
Chief of Police
Fire Chief
Engineer
Water Supt.
Building Inspector
Chm., Bd. of Adj.

George F. Blaloca
B. A. Bracey
W. M. Bryar.
J. H. Cappa
J. Leon Godwin
A. B. Uzzle, Jr.
Chas. R. Storey
Chas. R. Storey
Mrs. Frances Stewart
J. E. Williams
Chas. R. Storey
Howard G. Godwin
A. A. Cobb
Ralph E. Hanna
A. B. Uzzle, Jr.
James E. Ward
John E. Norris
R. A. Draughon

Graham

Graham (Alamance County) was chartered in 1851 [Ch. 347, N. C. Pr. Laws, 1850-51 Session], and took its name from William A. Graham, Governor of North Carolina, 1845-49.

It had 2.4 square miles of land in January 1958. Its real and personal property was valued in 1957 at \$11,-712,927. Its tax rate for the fiscal year 1957-58 was \$1.50. According to the U. S. Census, 502 people lived within its limits in 1870; and this number increased to 2,052 in 1900, to 5,026 in 1950.

Mayor Councilman M. Carson Hardie
Councilman M. Carson Hardie
Thomas Harden, Jr.
J. B. Carlyle Wooten
Councilman C. Bruce Turney
Clerk Lawrence John Ohleyer
Tax Collector Lawrence John Ohleyer
Clarence Ross
Fire Chief Dir. of Public Works
Water Supt.
Sewer Supt.
Climton M. Euliss
Building Inspector

Hamlet



Hamlet (Richmond County) was chartered in 1897 [Ch. 14, N. C. Pr. Laws, 1897 Session], and was named by Mr. John Shortridge, the town's founder. The word hamlet means a small cluster of houses.

It had 1.7 square miles of land in January 1958. Its real and personal property was valued in 1957 at \$6,843,-295. Its tax rate for the fiscal year 1957-58 was \$1.80. According to the U. S. Census, 639 people lived within its limits in 1900; and this number increased to 5,061 in 1950.

Mayor Jack Gibbons, Jr. Commissioner Gommissioner Warren L. Calloway Commissioner Commissioner Commissioner Commissioner Commissioner Clerk Mrs. Fay White M

Hendersonville

Hendersonville (Henderson County) was chartered in 1847 [Ch. 203, N. C. Pr. Laws 1846-47 Session], and took its name from Leonard Henderson, Chief Justice of North Carolina Supreme Court, 1829-33.

It had 2.2 square miles of land in January 1958. Its real and personal property was valued in 1957 at \$15,-

486,920. Its retail sales were estimated in 1957 to be \$2,922,600. Its tax rate for the fiscal year 1957-58 was \$1.78. According to the U. S. Census, 1,740 people lived within its limits in 1850; and this number increased to 1,917 in 1900, and to 6,103 in 1950.

Mayor
Commissioner
Commissioner
Commissioner
Commissioner
Clerk
Accountant
Treasurer
Tax Collector
Attorney
Chief of Police
Fire Chief
Street Supt.
Water Supt.
Building Inspector

A. V. Edwards
B. L. Foster
Thos. D. Clark
J. Roy Wiliams
I. F. Johnson
Lillian Perkins
E. E. Edney
Burgin A. Staten
Wm. F. Stokes
E. E. Edney

Kings Mountain



Kings Mountain (Cleveland County) was chartered in 1874 [Ch. 73, N. C. Pr. Laws, 1872-74 Session], and took its name from the mountain which was the site of the Revolutionary battle, seven miles south.

It had 4.0 square miles of land in January 1958. Its real and personal property was valued in 1957 at \$10,076,750. Its tax rate for the fiscal year 1957-58 was \$1.50. According to the U. S. Census, 337 people lived within its limits in 1880; and this number increased to 2,062 in 1900, and to 7,206 in 1950.

Mayor
Commissioner
Commissioner
Commissioner
Commissioner
Commissioner
Clerk
Accountant
Treasurer
Tax Collector
Attorney
Chief of Police
Fire Chief
Street Supt,
Water Supt.
Sewer Supt.
Sewer Supt.

G. A. Bridges
Ross P. Alexander
T. Luther Bennett
Boyce H. Gaunt
R. Coleman Stroup
Ben H. Bridges
J. H. McDannel, Jr.
J. H. McDannel, Jr.
J. H. McDannel, Jr.
J. W. Webster
J. R. Davis
Martin S. Ware
J. P. Tignor
Grady Yelton
Grady Yelton
Grady Yelton
J. W. Webster

Laurinburg



Laurinburg (Scotland County) was chartered in 1877 [Ch. 92, N. C. Pub. Laws, 1876-77 Session], and took its name from the McLaurin family who were among the Scottish settlers that came from the Cape Fear region.

It had 4.1 square miles of land in January 1958. Its real and personal property was valued in 1957 at \$9,430,-124. Its tax rate for the fiscal year 1957-58 was \$1.35. According to the U. S. Census, 908 people lived within its limits in 1880; and this number increased to 1,507 in 1900, to 7,134 in 1950.

Mayor W. D. Lytch
Councilman Roy D. McLaurin
Councilman J. B. Griffin
Councilman W. Charles Barrett
Councilman J. Kelly Pearson
Councilman D. J. Sinclair, Jr.
City Manager J. Guy Smith, Jr.
City Manager J. Guy Smith, Jr.
Clerk K. Kirby Harris
Accountant E. H. McGregor
Treasurer Kirby Harris
Tax Collector Kirby Harris
Tax Collector Kirby Harris
Tet Chief of Police Roy Harris
Fire Chief of Police Roy Harris
Fire Chief Sewage Plants
Chm., Planning Bd.
Chm., Planning Bd.
Chm., Bd. of Adj.

W. D. Lytch
Charles Darrett
J. Kelly Pearson
Kirby Harris
Jennings King
Roy Harris
Roy D. McLaurin
Kirby Harris
Joen Dean
Robert Beacham
Robert Beacham
Robert Beacham
Robert Beacham
L. G. Purcell
J. G. Purcell
John Henry Moore

Lenoir

Lenoir (Caldwell County) was chartered in 1851 [Ch. 326 N. C. Pr. Laws, 1850-51 Session], and took its name from General William Lenoir, a Revolutionary leader.

It had 4.2 square miles of land in January 1958. Its real and personal property was valued in 1957 at \$27,-216,730. Its tax rate for the fiscal year 1957-58 was \$1.41. Its retail sales were estimated in 1957 to be \$1,986,100. According to the U. S. Census, 446 people lived within its limits in 1870; and this number increased to 1,296 in 1900, to 7,888 in 1950.

Mayor
Commissioner
City Manager
Clerk
Accountant
Treasurer
Tax Collector
Attorney
Chief of Police
Fire Chief
City Engineer
Water T. Carpenter, Ji.
D. Archie Coffey
Falul Pendry
Joe J. Stee'e
E. A. Poe, Jr.
E. A. Poe, Jr.
Sadie Criso
E. A. Poe, Jr.
L. H. Wall
Stanley E. Crisp
Fire Chief
City Engineer
Water Supt.
Sewer Supt.
Building Inspector

Earl H. Tate
James A. Barger

James A. Barger

J. Harper Beall, Jr.

E. A. Poe, J.
E. A. Poe, J.
E. A. Poe, Jr.
Sadie Criso
E. A. Poe, Jr.
Ctrist
L. H. Wall
Stanley E. Crisp
A. Y. Cottrol
R. C. Wallace
L. G. Huffstetler
L. G. Huffstetler
T. W. Younce

Lincolnton

Lincolnton (Lincoln County) was chartered in 1785 [Ch. 63, N. C. Laws, 1785 Session], and took its name from General Benjamin Lincoln, Revolutionary leader.

It had 2.0 square miles of land in January 1958. Its real and personal property was valued in 1957 at \$14,-336,329. Its tax rate for the fiscal year 1957-58 was \$.87. According to the U. S. Census, 92 people lived within its limits in 1800; and this number increased to 886 in 1870, decreased to 828 in 1900, and increased to 5,423 in 1950.

Mayor
Alderman
Alderman
Alderman
Alderman
Clerk
Accountant
Treasurer
Tax Collector
Attorney
Clnef of Police
Fire Chief
Public Works Dir.
Water Suot.
Building Inspector

Emmett McE. Browne
Willie S. Ramsey
Bryan Crair
Gene Wilburn
Forrest Allen
L. A. Heavner
L. A. Heavner
L. A. Heavner
L. A. Heavner
W. H. Childs, Sr.
B. A. Sigmon
W. A. Armstrong
A. E. Mullen
Bryan Craix
C. C. Randall

Lumberton



Lumberton (Robeson County) was chartered in 1788 [Ch. 49, N. C. Laws, 1788 Session], and took its name from Lumber (Lumbee) River, a word of Indian derivation.

It had 5.1 square miles of land in January 1958. Its real and personal property was valued in 1957 at \$17,155,698. Its retail sales were estimated in 1957 to be \$2,683,500. Its tax rate for the fiscal year 1957-58 was \$.85. According to the U.S. Census, 173 people lived within its limits in 1800; and this number increased to 615 in 1870, to 849 in 1900, and to 9,186 in 1950.

Mayor
Councilman
Councilman
Councilman
Councilman
Councilman
Councilman
City Manager
Clerk
Accountant
Treasurer
Tax Collector
Attorney
Chief of Police
Fire Chief
Public Works Dir.
Pub. Utilities Dir.
Chial, Planning Bd.
Building Inspector
Chm., Bd. of Adj.

R. A. Hedgpeth
F. K. Biggs, Jr
John C. Culbreth
James W. Payne
James F. Phillips
A. B. Sansbury
Joseph C. Taylor
Joseph C. Taylor
Joseph C. Taylor
Joseph C. Taylor
Joseph C. Jennings, Jr.
E. M. Johnson
W. M. Harris
E. J. Glover
Wallace T. O'Neal
J. C. Outlaw
S. P. Douglas
E. J. Grover
I. E. Weinstein

Mooresville



Mooresville (Iredell County) was chartered in 1873 [Ch. 71, N.C. Pr. Laws, 1872-73 Session], and took its name from John F. Moore, donor of the first depot built in 1857.

It had 40 square miles of land in January 1958. Its real and personal property was valued in 1957 at \$12,-006,459. Its tax rate for the fiscal year 1957-58 was \$1.50. According to the U. S. Census, 508 people lived within its limits in 1880; and this number in-

creased to 1,533 in 1900, and to 7,121 in 1950.

Morehead City

Morehead City (Carteret County) was chartered in 1861 [Ch. 172, N. C. Pr. Laws, 1860-61 Session], and took its name from John M. Morehead, Governor of North Carolina, 1841-45, who bought the land and subdivided it.

It had 1.0 square miles of land in January 1958. Its real and personal property was valued in 1957 at \$11,079,101. Its tax rate for the fiscal year 1957-58 was \$1.75. According to the U. S. Census, 267 people lived within its limits in 1870; and this number increased to 1,379 in 1900, to 5,144 in 1950.

Mayor George W. Dill, Jr. Commissioner S. C. Holloway Commissioner Walter S. Morris Commissioner Bud Dixon Clerk John E. Lashley Blanda L. McLohon Tax Collector Attorney Chief of Police Fire Chief City Engineer Bullding Inspector A. B. Roberts

Morganton



Morganton (Burke County) [Morgansborough] was chartered in 1784 [Ch. 36, N. C. Laws, 1784 Session], and took its name from General Daniel Morgan, Revolutionary commander.

It had 3.9 square miles of land in January 1958. Its real and personal property was valued in 1957 at \$23,-992,500. Its tax rate for the fiscal year 1957-58 was \$1,00. Its retail sales were

estimated in 1957 to be \$1,958,400. According to the U. S. Census, 130 people lived within its limits in 1800; and this number increased to 558 in 1850, to 1,938 in 1900, and to 8,311 in 1950.

Mayor
Alderman
Alderm

Mount Airy

Mount Airy (Surry County) was chartered in 1869 [Ch. 54, N. C. Pr. Laws, 1868-69 Session], and took its name from a nearby eminence called an "airy mountain" by a trapper.

It had 2.4 square miles of land in January 1958. Its real and personal property was valued in 1957 at \$14,-887.233. Its tax rate for the fiscal year 1957-58 was \$1.50. Its retail sales were estimated in 1957 to be \$2,780,300. According to the U. S. Census, 1,768 people lived within its limits in 1890; and this number increased to 2,680 in 1900, and to 7,192 in 1950.

Mayor W. Frank Carter, Jr.
Commissioner Wm. I. Monday
Commissioner W. M. Beamer
Commissioner W. M. Beamer
Commissioner W. F. Harris
Teasurer J. C. Hill
Tax Collector
Furchasing Agent
Attorney Reid E. Stewart
Attorney Barber & Gardner
Chief of Police W. Howard Sumner
Fre Chief G. Doggett
Water Supt.
F. G. Doggett
F. G. Doggett
Sewer Supt.

number increased to 1,583 in 1900, and to 6,029 in 1950.

Mayor Edward Haupt

Mayor
Alderman
Alderm

Oxford

Oxford (Granville County) was chartered in 1811 [Ch. 65, N. C. Laws, 1811-12 Session], and took its name from Samuel Benton's plantation, on which the town was built.

It had 3.9 square miles of land in January 1958. Its real and personal property was valued in 1957 at \$12,526,-131. Its tax rate for the fiscal year 1957-58 was \$1.40. According to the U. S. Census, 1,978 people lived within its limits in 1850; and this number increased to 2,059 in 1900, and to 6,685 in 1950.

Mayor
Commissioner
City Manager
Clerk
Accountant
Treasurer
Tax Collector
Attorney
Chief of Police
Fire Chief
City Engineer
Water Supt.
Clerk
Clerk
Chm., Planning Bd.
Clerk
Clerk
Cly Engineer
Water Supt.
Commissioner
Clerk
Chm., Planning Bd.
Commissioner
Clerk
Commissioner
Commi

Newton



Newton (Catawba County) was chartered in 1855 [Ch. 247, N. C. Pr. Laws, 1854 55 Session], and took its name from Newton Wilson, son of Nathaniel Wilson who sponsored the act which incorporated the town.

It had 8.0 square miles of land in January 1958. Its real and personal property was valued in 1957 at \$14, 392,619. Its tax rate for the fiscal year 1957-58 was \$1.20. Its retail sales were estimated in 1957 to be \$1,662,100. According to the U. S. Census, 291 people lived within its limits in 1860; and this

Roanoke Rapids



Roanoke Rapids (Halifax County) was chartered in 1897 [Ch. 53, N. C. Pr. Laws, 1897 Session], and took its name from the rapids of the Roanoke River.

It had 2.9 square miles of land in January 1958. Its real and personal property was valued in 1957 at \$27,-108.602. Its tax rate for the fiscal year 1957-58 was \$1.15. Its retail sales were estimated in 1957 to be \$2,077,400. According to the U. S. Census, 1,009 people lived within its limits in 1900; and this number increased to 8,156 in 1950.

Mayor Commissioner Commissioner Commissioner Commissioner Commissioner Commissioner Clerk Accountant Treasurer Tax Collector Attorney Chief of Police Fire Chief Public Works Dir. Building Inspector Chm., Bd. of Adj.

Leroy W. Morris S. H. Crumpler R. M. Taylor Ray Smith L. T. Oakes W. Woodruff H. W. Woodruff
R. T. Floyd
Mrs. Dorothy S. Meyer
Mrs. Dorothy S. Meyer
Mrs. Dorothy S. Meyer
H. G. Statt,
W. B. Allsbrook
T. J. Davis
C. L. Bristow
G. E. Justice
Z. A. Powell
K. F. Adams

Smithfield

Smithfield (Johnston County) was chartered in 1777 [Ch. 15. N. C. Laws, 1777 Session], and took its name from Colonel John Smith who owned the land on which the town was built.

It had 2.0 square miles of land in January 1958. Its real and personal property was valued in 1957 at \$8,920,-810. Its tax rate for the fiscal year 1957-58 was \$1.15. Its retail sales were estimated in 1957 to be \$1,583,900. According to the U. S. Census, 329 people lived within its limits in 1850; and this number increased to 764 in 1900, to 5,574 in 1950.

Commissioner Commissioner Commissioner Commissioner Commissioner Commissioner Commissioner Clerk Accountant Treasurer Tax Collector Tax Collector Attorney Chief of Police Fire Chief Street Supt. Water Supt. Sewer Supt. Chm.. Planning Bd. Building Inspector Chm., Bd. of Adj.

Ben A. Baker
H. C. Talton
B. W. Booker
Robert E. Bell
E. P. Cnnnirgham, Jr.
J. Dail
R. R. Holt, Jr.
Denton F. Lee
N. G. Edgerton
N. G. Edgerton
James L. Talton
L. D. Brown
Robert L. Spence
W. H. Norto
E. L. Woodal
W. R. Broadwell, Jr.
V. A. Flowers
V. A. Flowers
J. P. Rogers, Jr.
Theron Johnson
W. J. Huntley

Spray

Spray (Rockingham County) was chartered on Nov. 12, 1951, by the Municipal Board of Control, and took its name from the cloud of spray thrown by a large water wheel at the cotton mill belonging to J. Turner Morehead. It was first called Splashy.

Its real and personal property was valued in 1957 at \$9.859.385. Its tax rate for the fiscal year 1957-58 was \$1.20. According to the U. S. Census, 5.542 people lived within the community in 1950.

Mayor Commissioner Commissioner Commissioner Commissioner Commissioner Clerk Accountant Treasurer Tax Collector Attorney Chief of Police Fire Chief H. M. Nelson, Jr.
David W. Cook
Glenn Carte*
O. C. Gibson
R. W. Hunter
White T. Reede:
Mildred G. Adams
Mildred G. Adams
Mildred G. Adams
Mildred G. Adams
J. L. Shelton
Woodrow Vestal Woodrow Vestal

Street Supt. Water Supt. Sewer Supt.

Glenn Carter R. W. Hunter R. W. Hunter

Tarboro



Tarboro (Edgecombe County) chartered in 1760 [Ch. 9, N. C. Laws, 1760 Session], and took its name from the Tar River, which supposedly took its name from the Indian Tau, meaning "river of health."

It had 4.0 square miles of land in January 1958. Its real and personal property was valued in 1957 at \$11,-630.631. Its tax rate for the fiscal year 1957-58 was \$1.50. Its retail sales were estimated in 1957 to be \$1,601,500. According to the U. S. Census, 523 people lived within its limits in 1800; and this number increased to 1,048 in 1860, to 2,499 in 1900, and to 8,120 in 1950.

Mayor Councilman Councilman Councilman Councilman Councilman Councilman Councilman Councilman City Manager Clerk Clerk
Accountant
Treasurer
Tax Collector
Attorney
Chief of Police
Fire Chief
Public Works Dir.
Water Supt.
Sewer Supt.
Building Inspector
Chm., Bd. of Adj. Herbert T. Bailev
A. B. Bass
Graham T. Harra
M. M. Shepherd
Curtis B. Legget*
Dr. J. L. Roberson
Frank Alfard
J. Watson Smoul
J. B. Green
W. B. Howard
R. B. Josey
W. H. Still, Jr.
R. B. Josey
R. B. Josey
H. H. Taylor, Jr.
John R. Spruill
J. S. Donc
W. L. Morgan
Virgil Truitt
Virgil Truitt
W. L. Morgan
Larry Eagles Herbert T. Bailev

Washington

Washington (Beaufort County) was chartered in 1782 [Ch. 27, N. C. Laws, 1782 Session], and took its name from George Washington at the instigation of Colonel James Bonner, the town's founder and a friend of General Washington.

It had 1.8 square miles of land in January 1958. Its real and personal property was valued in 1957 at \$12,- 870,819. Its tax rate for the fiscal year 1957-58 was \$1.80. Its retail sales were estimated in 1957 to be \$2,097,000. According to the U. S. Census, 601 people lived within its limits in 1800; and this number increased to 2,015 in 1850. to 4,842 in 1900, and to 9,698 in 1950.



Mayor Councilman Councilman Councilman Councilman City Manager Clerk Accountant Treasurer Tax Collector Attorney Chief of Police Fire Chief Engineer Water & Sewer Plant Supt. Building Inspector

A. Thomas Stewart
Dr. A. T. Jennette
T. H. Patterson
C. B. Carowan
F. M. Cox
R. H. Peck
James W. Bowen
James W. Bowen
James W. Bowen
James W. Bowen
J. B. McMullan
Phillip L. Pau
Fred L. Pots
Earl W. Bonner
Bardon Alligood
E. P. Martin Thomas Stewa:t

Waynesville

Waynesville (Haywood County) was chartered in 1810 [Ch. 61, N. C. Pr. Laws, 1810 Session], and took its name from Revolutionary General "Mad Anthony" Wayne. It was first called Mount Prospect.

It had 4.3 square miles of land in January 1958. Its real and personal property was valued in 1957 at \$6,180,-215. Its tax rate for the fiscal year 1957-58 was \$1 40. Its retail sales were estimated in 1957 to be \$1,684,400. According to the U. S. Census, 225 people lived within its limits in 1880; and this number increased to 1,307 in 1900, to 5,295 in 1950.

Mayor Alderman Alderman Alderman City Manager Clerk Treasurer Tax Collector Tax Collector
Attorney
Chief of Police
Fire Chief
Public Works Dir.
Water Sunt.
Chm., Planning Bd.
Buidding Inspector
Chm., Bd. of Adj. J. H. Way
T. Henry Gaddy
S. Henry Miller
S. Job Liner
G. C. Ferguson
Mrs. Sue Hinkley
G. C. Ferguson
G. C. Ferguson
W. Roy Francis
Orville Noland
Felix Stovall
Willie Mehaffey
Bradford Mehaffey
Bradford Mehaffey
Richard Bradly y
Ben Sloan
Chas. E. Rav J. H. Wav

III. Cities with Populations of 2,500 to 5,000

Ahoskie

Ahoskie (Hertford County) was chartered in 1893 [Ch. 4, N. C. Fr. Laws, 1893 Session], and took its name from the Wyanoake Indian fort town Auhotsky on the stream now known as Ahoskie Creek.

Its real and personal property was valued in 1957 at \$6,341,308. Its tax rate for the fiscal year 1957-58 was \$1.70. According to the U. S. Census, 302 people lived within its limits in 1900: and this number increased to 3,579 in 1950.

Mayor
Gommissioner
Commissioner
Commissioner
Commissioner
Commissioner
Commissioner
Commissioner
Commissioner
T. E. Ward, Jr.
J. E. Hulse, Jr.
J. E. Hulse, Jr.
J. Hayes Brett
J. Hayes Brett
J. Hayes Brett
J. Haves Grete
J. A. Bunch
Fire Chief
Streets
Water & Sewer Supt.
Building Inspector

J. Stanley Vinson
Mervin Esriv
T. E. Ward, Jr.
J. E. Hulse, Jr.
J. Hayes Brett
J. Hayes Brett
J. Haves Brett
J. B. Burden
J. A. Bunch
J. D. Linkous

Beaufort

Beaufort (Carteret County) was chartered in 1723 ICh. 15, N. C. Pr. Laws, 1723 Session], and took its name from Henry Somerset, Duke of Beaufort, a Lord Proprietor of Carolina.

Its real and personal property was valued in 1957 at \$3.516.246. Its tax rate for the fiscal year 1957-58 was \$1.75. According to the U. S. Census, 476 people lived within its limits in 1800; and this number increased to 1.661 in 1850, to 2,195 in 1900, and to 3.212 in 1950.

Mayor
Commissioner
Commissioner
Commissioner
Commissioner
Commissioner
Commissioner
Clerk
Attorney
Chief of Police
Fire Chief
Ergineer
Chm. Planning Bd.
Building Inspector

Wm. H. Potter
Bert Brooks
R. Math Chaplan
Billy Davis
Dr. David C. Farrior
Wm. Rov Hamiltor
Ronald Earl Mason
C. R. Wheatly, Jr
G. R. Springle
Clarence L. Davis
J. G. Hassell
Odell Merrill
G. F. Woolard

Belhaven

Belhaven (Beaufort County) was chartered in 1899 FCh 366. N. C. Pr. Laws, 1899 Session, and took its name from the two words, helle and haven, meaning beautiful harbor.

Its real and personal property was valued in 1957 at \$1902.597. Its tax rate for the fiscal year 1957-58 was \$1.00. According to the U. S. Census, 383 people lived within its limits in 1900: and this number increased to 2,528 in 1950.

Mayor James W. Younce
Alderman Ralph W. Edwards
Alderman Clyde B. Potter
Alderman C. B. Tillman
Alderman Dick Taylor
Alderman Otis Johnston
Clerk J. Harold Lupton
Treasuret John R. Brinson
Tax Collector Mrs. Thelma H. White
Attorney D. D. Topping

Chief of Police Fire Chief Engineer Water & Sewer Supt. William Chacon R. D. Wiudly Heber Wilkiuson Heber Wilkinson

Bessemer City

Bessemer City (Gaston County) was chartered in 1893 [Ch. 377, N. C. Pr. Laws, 1893 Session], and took its name from Sir Henry Bessemer, discoverer of the process for reducing iron ore, in anticipation of another "steel city".

Its real and personal property was valued in 1957 at \$4,389,187. Its tax

Its real and personal property was valued in 1957 at \$4,389,187. Its tax rate for the fiscal year 1957-58 was \$1.60. According to the U. S. Census, 1,100 people lived within its limits in 1900; and this number increased to 3,961 in 1950.

Mayor
Commissioner
Commissioner
Commissioner
Commissioner
Commissioner
Clerk
Treasurer
Tax Collector
Attorney
Chief of Police
Fire Chief
Dir. of Public Works
Water & Sewer Supt.

E. A. Hoak, Sr
Jim Kiser
Walt Heatherington
Carl E. Carpenter
P. O. Luzz
Miles Rhyre
Henry R. Ormand
Henry R. Ormand
Henry R. Ormand
Henry L. Kiser
Fred Wray
P. R. Harmov
L. A. Poteat
L. A. Poteat

Boone

Boone (Watauga County) was chartered in 1871 [Ch. 50, N. C. Pr. Laws, 1871-72 Session], and took its name from Daniel Boone.

Its real and personal property was valued in 1957 at \$5,383,690. Its tax rate for the fiscal year 1957-58 was \$1 00. According to the U. S. Census, 155 people lived within its limits in 1900: and this number increased to 2,973 in 1950.

Mayor
Alderman
Alderman
Alderman
Alderman
Clerk
Treasurer
Tax Collector
Attorney
Chief no Police
Fire Chief
Streets Supt.
Sanitation
Water & Sewer Supt.
Recreation Director

Gordon H. Winkler
W. R. Richardso
S. Grady Tueman
H. J. Cottreli
S. G. Tueman
J. E. Joines
J. E. Joines
Wade E. Brown
G. D. Richardson
Howard Cottrell
Justin Ragan
Wayne Maliba
Carl Teague
James H. Moore

Brevard

Brevard (Transvlvania County) was chartered in 1889 ICh. 110. N. C. Pr. Laws, 1889 Sessionl, and took its name from Revolutionary Colonel Ephraim Brevard, one of the signers of the Mecklenburg Declaration.

Its real and personal property was valued in 1957 at \$5.422.176. Its tax rate for the fiscal year 1957-58 was \$1.45. According to the U. S. Census, 584 people lived within its limits in 1900; and this number increased to 3.908 in 1950.

Mayor Alderman Alderman Alderman Alderman Alderman B. H. Freeman Jack Bryant Roy L. Head W. M. Meltou R. M. Neeiy Mark T. Osborne Manager
Clerk
Accountant
Treasurer
Tax Collector
Attorney
Chief of Police
Fire Chief
Street Supt.
Water & Sewer Supt.
Chm., Planuing Bd.
Building Inspector

Thomas Henry
Mrs. Opal C. King
Mrs. Opal C. King
Mrs. Opal C. King
C. M. Douglas
Cecil J. Hill
Paul L. Fisher
Dan Merrid
John Kilpatrick
John Kilpatrick
Clayton Gardner
James P. Galloway

Canton

Canton (Haywood County) was chartered in 1889 [Ch. 168, N. C. Pr. Laws, 1889 Session], and took its name from Canton, Ohio, the origin of the steel for the bridge being built across the Pigeon River. It was originally called Buford and later Pigeon Ford before becoming Canton.

Its real and personal property was valued in 1957 at \$9,595,139. Its tax rate for the fiscal year 1957-58 was \$1.95. According to the U. S. Census, 230 people lived within its limits in 1900; and this number increased to 4,906 in 1950.

Alderman
Alderman
Alderman
Alderman
Manager
Clerk
Accountant
Treasurer
Tax Collector
Attorney
Chief of Police
Fite Chief
Engineer
Water & Sewer Supt.
Chn., Planning Bd.

Mayor

H. W. Ramsey
W. J. Stone
L. M. Whi'e
D. E. Morgan
Wm. Gary Head
S. D. Recce
Wm. Gary Head
E. M. Geiet
S. D. Recce
Clark & Ciark
W. N. Stroup
H. L. Setzer
H. K. Terrell
G. R. Wood
Bruce G. Nanaev

Cherryville



Cherryville (Gaston County) was chartered in 1881 [Ch. 26, N. C. Pr. Laws, 1881 Session], and took its name from the cherry trees which bordered the rail fences of the farms in the visibity.

Its real and personal property was valued in 1957 at \$5,798,620. Its tax rate for the fiscal year 1957-58 was \$1.10. According to the U.S. Census, 1,008 people lived within its limits in 1900; and this number increased to 3,492 in 1950.

Mayor
Commissioner
Commissioner
Commissioner
Commissioner
Clerk
Treasurer
Tax Collector
Attorney
Chief of Police
Pire Chief

W. T. Robinson
Monroe C. Hallman
Robert H. Ballard
J. Ralph Beam, Sr.
Kenneth E. Anthocy
Paul Crocker
Paul Crocker
Paul Crocker
Paul Crocker
V. J. Allran, Jr.
Yates R. McGinnis
LeRoy Carpenter

Clinton

Clinton (Sampson County) was chartered in 1828 [Ch. 130, N. C. Pr. Laws, 1828 Session], and took its name from Richard Clinton who gave five acres of land to establish the county seat here.

Its real and personal property was valued in 1957 at \$8,028,871. Its tax rate for the fiscal year 1957-58 was \$1.66. According to the U. S. Census, 958 people lived within its limits in 1900; and this number increased to 4,414 in 1950.

Mayor
Commissioner
Commissioner
Commissioner
Commissioner
Manager
Clerk
Treasner
Tax Collector
Attorney
Chief of Police
Fire Chef
Engineer
Water & Sewer Supt.
Chin., Planning Bd.
Building Inspector

Robert I. Pewe'l
Hugh O. Turlington
A. E. Kennedy, Jr.
J. S. Eakes
B. O. Dunlap
W. Clyde Stone, Jr.
Kathryn Barber
Kathryn Barber
Howard W. Spell
Harry M. Lee
Harold A. Frans
J. H. Bunch
L. C. Kerr, Jr.
Seth W. Parsons
Peter McQueen
Seth W. Parsons

Draper



Draper (Rockingham County) was chartered in 1945 [Ch. 214, N. C. Sess. Laws, 1945 Session], and took its name from William F. Draper, founder of Draper Mills in 1905.

Its real and personal property was valued in 1957 at \$6,071,681. Its tax rate for the fiscal year 1957-58 was \$1.50. According to the U. S. Census, 3,629 people lived within its limits in 1950.

Mayor
Councilman
Councilman
Councilman
Councilman
Councilman
Councilman
Clerk
Accountant
Treasurer
Tax Collector
Attorncy
Chief of Police
Fire Chief
Street Supt.
Water & Sewer Supt.
Chm., Planning Bd.
Building Inspector

H. R. Lindsey
John S. East, Jr.
Ernest L. Funderburk
L. Vance Reece, Jr
Paul Shropshire
Julian T. Slaydon
Pearle N. Steagall
Pearle N. Steagall
Pearle N. Steagall
A. J. Talbert
Earl W. Vaughn
A. J. Talbert
William C. Willia
John S. East, Jr.
E. B. Harmon
R. H. Garrett
Andrew Adkins

Edenton

Edenton (Chowan County) was chartered in 1720 [Ch. 3, N. C. Pr. Laws, 1720 Session], and took its name from Charles Eden, royal Governor of North Carolina, 1714-22.

Its real and personal property was

valued in 1957 at \$9,264,908. Its tax rate for the fiscal year 1957-58 was \$1,00. According to the U. S. Census, 1,302 people lived within its limits in 1800; and this number increased to 1,607 in 1850, to 3,046 in 1900, and to 4,468 in 1950.

Mayor
Conneilman
Conneilman
Councilman
Councilman
Councilman
Conneilman
Conneilman
Conneilman
Conneilman
Conneilman
Conneilman
Conneilman
Clerk
Treasurer
Tax Collector
Attorney
Chief of Police
Fire Chief
Dir. of Public Works
Water & Sewer Supt.

John A. Mitchener, Jr.
J. Edwin Buflag
We of Serous
Luther C. Parks
Wm. C. Bunch, Jr.
C. A. Phillips
R. Elton Forehand
Ernest J. Ward, Jr.
James M. Bond
Ernest J. Ward, Jr.
W. S. Privott
George I. Dail
W. J. Yates
Frank M. Hughes
Richard N. Hines

Elkin

Elkin (Surry County) was chartered in 1889 [Ch. 86, N. C. Pr. Laws, 1889 Session], and took its name from either an Indian who, pursuing an elk into the Yadkin River, shouted "elk in", or from a family of early settlers.

Its real and personal property was valued in 1957 at \$9,094,454. Its tax rate for the fiscal year 1957-58 was \$1.30. According to the U. S. Census, \$60 people lived within its limits in 1900: and this number increased to 2.842 in 1950.

Mayor
Commissioner
Commissioner
Commissioner
Commissioner
Commissioner
Commissioner
Clerk
Accountant
Tax Collector
Attornev
Chief of Police
Fire Chief
Engineer
Water & Sewer Supt.
Building Inspector

George E. Roya. R. C. Freeman J. W. L. Benson A. M. Crater F. C. Boyles L. G. Meed Dixie Graham Dixie Graham Dixie Graham R. Lewis Alexander J. C. Wall J Ted Brown J. W. L. Benson C. M. Saylor J. Ted Brown

Farmville

Farmville (Pitt County) was chartered in 1872 FCh. 130. N. C. Pr. Laws, 1871-72 Session, and took its name from the farm lands of the region.

Its real and personal property was valued in 1957 at \$4.970.112. Its tax rate for the fiscal year 1957-58 was \$1.50 According to the U.S. Census. 262 people lived within its limits in 1900; and this number increased to 2,942 in 1950.

Mayor Charles S. Edwards
Commissioner Oliver Murphrey
Commissioner W. E. (Will) Joyner
Commissioner W. C. (Lum) Wooten
Clerk Harold M. Allred
Accountant Harold M. Allred
Treasurer Harold M. Allred
Attorney Attorney Chief of Police
Fire Chief Street Sunt.
Building Inspector Lawrence Haywood Smith
Building Inspector

Forest City

Forest City (Rutherford County) was chartered in 1877 [Ch. 136, N. C. Pub. Laws, 1876-77 Session], and took its

name from Forest Davis, a lumber merchant. It was first called Burnt Chimney until 1887 when the name was changed [Ch. 244, N. C. Pub. Laws, 1887 Session].

Its real and personal property was valued in 1957 at \$5,780,215. Its tax rate for the fiscal year 1957-58 was \$1.20. According to the U. S. Census, 1,090 people lived within its limits in 1900; and this number increased to 4.971 in 1950.

Mayor
Councilman
Councilman
Councilman
Councilman
Councilman
Conneilman
Conneilman
Check
Treasurer
Tax Collector
Attorney
Chief of Police
Fire Chief
Water & Sewer Supt.
Chm., Planning Bd.
Building Inspector

Robert R. Blanton
William D. Harri!
Marshall Matheny
Parris B. Parre
P. Howard Neighbors
Charles V. Abernethy
George C. Callison
George C. Callison
George C. Callison
J. Tolliver Davis
Paul Kennedy
Robert G. Harrill
Thomas Petty
Grover Bradley
Thomas Petty

Jacksonville

Jacksonville (Onslow County) was originally chartered in 1842 [Ch. 35, N. C. Laws, 1842 Session], and took its name from Andrew Jackson, President of the United States.

Its real and personal property was valued in 1957 at \$15.232.880. Its tax rate for the fiscal year 1957-58 was \$1.70 According to the U. S. Census, 170 people lived within its limits in 1890; and this number increased to 309 in 1900 and to 3,960 in 1950.

Mayor A. J. Lewis
Councilman
Councilman
Councilman
Conneilman
Conneilman
Conneilman
Manager
Clerk
Treasurer
Tax Collector
Purchasing Agent
Attorney
Chief of Police
Fire Chief
Engineer
Water & Sewer Supt.
Chm., Planning Bd.
Building Inspector

A. J. Lewis
A. D. Guy
W. B. Quick
Craig L. Barnhardt
Craig L. Barnhardt
John L. Zang
Mrs. Joyce T. Oakiey
Maurice C. Capps
Maurice C. Capps
Clyde R. Cook
Jesse F. Starling
A. V. Cronch
A. V. Cronch
J. W. Bender
J. W. Bender

Leaksville

Leaksville (Rockingham County) was chartered in 1874 [Ch. 133, N. C. Pr. Laws, 1873-74 Session], and took its name from John Leak, who established a plantation there in 1807.

Its real and personal pronerty was valued in 1957 at \$12,616,887. Its tax rate for the fiscal year 1957-58 was \$1.40. According to the U. S. Census, 688 people lived within its limits in 1900; and this number increased to 4,045 in 1950.

Mayor
Commissioner
Commissioner
Commissioner
Commissioner
Commissioner
Commissioner
Clerk
Treasurer
Tax Collector
Attorney
Chief of Police
Fire Chief
Street Supt.
Water & Sewer Supt.
Building Inspector

D. Floyd Osborne
H. N. Anderson
Bair Burke
Jones W. Norman
Charlie B. Rakestraw
D. Fred Mitchell
J. F. Kemp
J. F. Kemp
J. F. Kemp
A. D. Ivie
M. O. Clark
Glenn Simpsor.
Irving Adams
Otho Younts
Irving Adams

Louisburg



Louisburg (Franklin County) was chartered in 1779 [Ch. 30, N. C. Pr. Laws, 1779 Session], and took its name from the capture by American forces of the French fortress at Louisburg, Nova Scotia.

Its rear and personal property was valued in 1957 at \$3,070,324. Its tax rate for the fiscal year 1957-58 was \$1.50. According to the U. S. Census, 56 people lived within its limits in 1800; and this number increased to 1,178 in 1900, and to 2,545 in 1950.

Mayor Councilman Councilman Councilman Councilman Manager Clerk
Accountant
Treasurer
Tax Collector
Attorney
Chief of Police
Fire Chief
Street Supt.
Water Supt. Sewer Supt. Building Inspector William J. Benton
J. M. Allen, Jr.
G. M. Beam, Jr.
George A. Dennis
A. F. Johnson, Jr.
Jack C. Coss
Mrs. Katherine D. Gupton
Edward S. Ford
Mrs. Katherine D. Gupton
R. Lee Johnson
W. M. Joliy
W. T. Dement
G. H. Murphy
S. C. Foster, Jr.
C. E. Spencer
S. C. Foster, Jr.
C. E. Spencer

Marion



(McDowell County) Marion organized in 1844 [Ch. 49, N. C. Pr. Laws 1844-45 Session], and took its name from General Francis Marion, "the Swamp Fox," a Revolutionary Army commander.

Its real and personal property was valued in 1957 at \$7,936,298. Its tax rate for the fiscal year 1957-58 was \$1.45. According to the U. S. Census, 1.116 people lived within its limits in 1900; and this number increased to 2,-740 in 1950.

Mayor Alderman Aiderman Alderman Alderman Aldermar Mønager Accountant

W. Streetman. J. W. Streetman. Jr.
Howard T. Hawkins
Frank H. Jump
D. Pat Davis
George L. Conley
Albert M. Neal
Reece C. Snyder
Julia M. Stanley

Treasurer Tax Collector Attorney Chief of Police Fire Chief Street Supt. Water & Sewer Supt. Building Inspector Reece C. Snyder Reece C. Snyder Proctor & Dameron D. W. Smith Glenn Laughridge William Jack Brown William Jack Brown William Jack Srown Reece C. Snyder

Mount Olive

Mount Olive (Wayne County) was chartered in 1870 [Ch. 39, N. C. Pr. Laws, 1869-70 Session], and took its name from the Biblical Mount of Olives.

Its real and personal property was valued in 1957 at \$5,984,838. Its tax rate for the fiscal year 1957-58 was \$1.70. According to the U.S. Census, 617 people lived within its limits in 1900; and this number increased to 2,732 in 1950.

Mayor Commissioner Commissioner Commissioner Commissioner Accountant
Treasurer
Tax Collector
Porchasing Agent Chief of Police
Fire Chief
Water & Sewer Supt.
Building Inspector

B. E. Bryan
D. F. Odom, Jr.
Milford Ginn
Dr. R. H. Shackelford
W. W. Cobb
James Francis
Belle S. Fagg
E. B. Flowers
Belle S. Fagg
Edwin Patten
Don B. Ward
H. B. Dav's
Edgar Summerlin Edgar Summerlin Dudley Kornegay Edwin Patten

North Wilksboro



North Wilkesboro (Wilkes County) was chartered in 1891 [Ch. 198, N. C. Pr. Laws, 1891 Session], and took its name from the county seat, Wilkesboro, which was named for John Wilkes, English politician, Lord Mayor of Lon-den, who on April 10, 1775, presented to the King a "remonstrance of the livery" with reference to coercion of the American colonies.

Its real and personal property was valued in 1957 at \$9,098,095. Its tax rate for the fiscal year 1957-58 was \$1.70. According to the U.S. Census, 918 people lived within its limits in 1900; and this number increased to 4,379 in 1950.

Commissioner Commissioner Commissioner Commissioner Commissioner Accountant Treasurer Tax Collector Attorney Chief of Police Fire Chief

A. A. Cashion
R. M. Brame, J1
Frank H. Crow
D. V. Deal
J. M. Eder J. M. Enter
J. S. Forester, Jr.
J. M. Bentley, Jr.
J. M. Bentley, Jr.
J. M. Bentley, Jr.
J. M. Bentley, Jr.
J. H. Whicker, Jr.
W. G. Waish
J. T. Kenerly

Street Supt. Water Supt. Building Inspector A. A. Cashion C. B. Yates C. B. Yates C. B. Yates

Plymouth

Plymouth (Washington County) was chartered in 1807 [Ch. 48, N. C. Laws, 1807-08 Session], and took its name from the Massachusetts Pilgrim settlement.

Its real and personal property was valued in 1957 at \$5,107,456. Its tax rate for the fiscal year 1957-58 was \$1.80. According to the U. S. Census, 951 people lived within its limits in 1850; and this number increased to 1011 in 1900, and to 4.486 in 1950. 1,011 in 1900, and to 4,486 in 1950.

Councilman Councilman Councilman Councilman Councilman Councilman Clerk 'Tax Collector Actorney Chief of Police Fire Chief Street Sopt. Water Supt.

Mayor

A. J. Riddle
J. T. Boyce
D. J. Brinkley
W. Gurkin, Jr.
T. H. Whitley
Roy Ragland
R. J. Frymier
W. A. Koebuck
P. W. Brown
W. L. Whitley
P. W. Brown
I. M. Warren
P. W. Brown
L. J. Wrightson

Rockingham

Rockingham (Richmond County) was organized in 1784 [Ch. 45, N. C. Pr. Laws, 1784 Session], and took its name from Charles Watson Wentworth, Marquis of Rockingham, British Secretary of State, who advocated American independence.

Its real and personal property was valued in 1957 at \$10,927,427. Its tax rate for the fiscal year 1957-58 was \$1.45. According to the U. S. Census. 1,507 people lived within its limits in 1900; and this number increased to 3.356 in 1950.

Mayor Commissioner Commissioner Commissioner Commissioner Commissioner Clerk Accountant Treasurer Tax Collector Attorney
Chief of Police
Fire Chief
Street Supt.
Chm., Planning Bd.
Building Inspector Thomas B. Hunter James D. Blount, Jr. Dewey W. Coleman John W. Covington W. H. Entwistle Garland Norwood Garland Norwood
Zebulon Gibson
Zebulon Gibson
Zebulon Gibson
Zebulon Gibson
Charles B. Deane
Louis S. Allen
Ferry C. Covington
Jesse M. McKinnon
Nicholas W. Dockery
Forrest G. McBride

Roxboro



Roxboro (Person County) was chart-ered in 1855 [Ch. 253, N. C. Pr. Laws, 1854-55 Session], and took its name from Rexburgh, Scotland.

Its real and personal property was valued in 1957 at \$10,622,934. Its tax rate for the fiscal year 1957-58 was \$1.20. According to the U.S. Census, 1,021 people lived within its limits in 1900; and this number increased to 4,321 in 1950.

Mayor Commissioner Commissioner Commissioner Commissioner Commissioner Manager Accountant Treasurer Tax Collector Attorney Chief of Police Chief of Police Fire Chief Dir. of Public Works Water & Sewer Supt. Chm., Planning Bd. Building Inspector Darcy W. Bradsher Gordon C. Hunter O. Teague Kirky Thomas M. Bumpass J. W. Green Aubrey S. Kirk Jack F. Ned Aubrey S. Kirk Jack F. Ned Gordon C. Hunter Jack F. Ned A. M. Burns, Jr. George C. Robinson Thomas G. Gunter Zeb K. Harris Collins M. Abbitt Dallas R. Taylor Collins M. Abbitt

Rutherfordton



Rutherfordton (Rutherford County) was originally chartered in 1787 [Ch. 38, N. C. Laws, 1787 Session], took its name from General Griffith Rutherford, Revolutionary Commander.

Its real and personal property was valued in 1957 at \$2,972,251. Its tax rate for the fiscal year 1957-58 was \$2.35. According to the U. S. Census, 57 people lived within its limits in 1860; and this rumber increased to 1800; and this number increased to 484 in 1850, to 880 in 1900, and to 3,146 in 1950.

Councilman Councilman Councilman Councilman Clerk Accountant
Treasurer
Tax Collector
Purchasing Agent Attorney
Chief of Police
Fire Chief
Engineer
Street Supt.
Sewer Supt.
Building Inspector

Louis W. Nauney Jack E. Kecter J. Hayden Sparks J. Hayden Sparks
Gulmer A. Hires
Jack M. Dava
Charles R. Yopp
Charles R. Yopp
Charles R. Yopp
Charles R. Yopp
Louis W. Nanney
J. S. Dockery
Wayne Edherton
William D. Walker
Caswell Highlard
Fred Blanton
Fred Blanton

Selma

Selma (Johnston County) was chartered in 1873 [Ch. 16, N. C. Pr. Laws, 1872-73 Session], and took its name from the town of Selma, Alabama.

Its real and personal property was valued in 1957 at \$2,735,855. Its tax rate for the fiscal year 1957-58 was \$1.15. According to the U. S. Census, 816 people lived within its limits in 1900; and this number increased to 2,639 in 1950.

Mayor Commissioner Joe A. Creech James D. McMillan

Commissioner Commissioner Commissioner ommissioner Clerk Clerk
Treasurer
Tax Collector
Attorney
Chef of Police
Fire Chief
Street Supt.
Water & Sewer Supt.
Chm., Planning Bd. Dr. E. N. Booker
Rufus A. Bond
H. B. Jernigan, J.:
W. O. Fields
D. L. Broadwell
D. L. Broadwell
Pauline Smith
E. Craig Jones, Jr.
Rufus Bond
Rufus Bond
C. A. Pyals
W. O. Fields
B. C. Dubose

Siler City

Siler City (Chatham County) was chartered in 1887 [Ch. 88, N. C. Pr. Laws, 1887 Session], and took its name from the Siler family who settled near the intersection of the Raleigh-Salisbury and Greensboro-Fayetteville stage roads.

Its real and personal property was valued in 1957 at \$5,515,609. Its tax rate for the fiscal year 1957-58 was \$1.60. According to the U. S. Census, 254 people lived within its limits in 1890; and this number increased to 2,501 in 1950.

Mayor Commissioner Commissioner Commissioner Commissioner Commissioner Clerk Treasurer Tax Collector Attorney Chief of Police Fire Chief Building Inspector Russell Williams
Dr. J. B. Earle
Dr. Mott P. Blair
John T. Tallev
K. C. Budd
Willis Wrenn
Mrs. Margaret S. Vestal
Mrs. Margaret S. Vestal
Tovia Jorder
T. Fleet Baldwin
J. S. Moody
Richard Edwards
Lloyd Womble Russell Williams

Southern Pines

Southern Pines (Moore County) was chartered in 1887 [Ch. 159, N. C. Pr. Laws, 1887 Session], and took its name from its location at the edge of the long leaf pine belt.

Its real and personal property was valued in 1957 at \$7,760,381. Its tax rate for the fiscal year 1957-58 was \$1.75. According to the U. S. Census. 517 people lived within its limits in 1900; and this number increased to 4,272 in 1950.

Mayor Councilman Councilman Councilman Councilman Manager Clerk Accountant Treasurer Tax Collector Attorney Chief of Police Fire Chief Street Supt. Engineer Water & Sewer Supt. Chm., Planning Bd. Building Inspector Robert S. Ewing
James D. Hobbs
John S. Ruggles
Harry H. Pethick
Felton J. Cap-l
Louis Scheipers, Jr.
Mildred P. McDonad
Louis Scheipers, Jt.
D. E. Bailey
F. F. Rainey
W. Lamout Brown
C. E. Newton
Harold B. Fowler
Roland Norton
William J. Wilson
Joel Q. Stutts
Ralph L. Chander
Mark L. Wbitesell

Spencer

Spencer (Rowan County) was chartered in 1901 [Ch. 109, N. C. Pr. Laws, 1901 Session], and took its name from Samuel Spencer, president of the Southern Railroad.

Its real and personal property was valued in 1957 at \$5,724,371. Its tax rate for the fiscal year 1957-58 was \$1.55. According to the U. S. Census, 1,915 people lived within its limits in 1910; and this number increased to 2,949 in 1950. 3,242 in 1950.

T. R. Burdette, Jr.
John H. Riley
T. D. Poole
Dr. G. A. Palmer, Jr.
Reid S. Earnharat
Joseph Hackett Mayor Alderman Alderman Alderman Alderman Alderman Alderman Joseph Hackett
Neil A. Hatley
Quay T. Smith
Thomas M. Gemayel
Quay T. Smith
Or. G. A. Palmer, Jr.
Quay T. Smith
T. K. & Graham Carlton
J. W. Meacham
Marvin Rore
Guy R. Pettigrew
t. Guy R. Pettigrew
Douglas P. Heilig Manager Clerk Accountant Accountant
Treasurer
Tax Collector
Attorney
Chief of Police
Fire Chief
Street Supt.
Water & Sewer Supt.
Building Inspector

Spindale



Spindale (Rutherford County) was chartered in 1923 [by the Municipal Board of Control], and took its name from its location in a valley in which mills for spinning cotton yarns were established.

Its real and personal property was valued in 1957 at \$6,195,654. Its tax rate for the fiscal year 1957-58 was \$2 12. According to the U. S. Census, 3,891 people lived within its limits in 1950.

Mayor Commissioner Commissioner Commissioner Commissioner Commissioner Clerk Treasurer Tax Collector Attorney Chief of Police Fire Chief Street Supt.
Water & Sewer Supt.
Chm., Planning Bd.
Building Inspector C. B. Deviney
Dr. L. P. Mitchell
Charles Melton
Max G. Padgett
E. Grady Hines
Fred Crowe
Joe Wylie
Joe Wylie
Joe Wylie
A. Clyde Tomblin
D. R. Mayse
Carl L. Beattr
E. E. Davis
L. E. Sherrill
Carl L. Beatty

Valdese



Valdese (Burke County) was char-tered in 1920 [by Municipal Board of Control], and took its name from Peter Waldo, founder of the Waldensian sect. Its real and personal property was valued in 1957 at \$10,393,425. Its tax rate for the fiscal year 1957-58 was \$1.45. According to the U. S. Census, 2,730 people lived within its limits in 1950.

Mayor
Alderman
Alderm

Wadesboro

Wadesboro (Anson County) was originally chartered in 1782 [Ch. 47, N. C. Laws, Feb. 1783 Session] as Newton. Its name was changed in 1787 to Wadesboro [Ch 54, N. C. Laws, 1787-88 Session] in honor of Thomas Wade, colonel of the Minute Men of the Salisbury district, and State legislator.

Its real and personal property was valued in 1957 at \$5,582,346. Its tax rate for the fiscal year 1957-58 was \$1.35. According to the U. S. Census, 1,198 people lived within its limits in 1890; and this number increased to 3,408 in 1950.

Mayor Frank C. Little
Commissioner David D. Blalock
Commissioner Commissioner Commissioner Robert W. Huntley
Commissioner Joe M. Liles, Jr.
Commissioner W. A. Stahl
Manager Joe M. Liles, Jr.
Tax Collector Taylor, Kitchin & Taylor
Chief of Police Fire Chief
Pire Chef Sewer Supt.
Chm., Planning Bd.
Building Inspector Taylor, Kitchin & Taylor
Clyde Ratliff
Jim Trowbridge
M. J. Hamer

Wake Forest

Wake Forest (Wake County) was chartered in 1880 [Ch. 1, N. C. Pr. Laws, 1880 Special Session], and took its name from the wooded land of northern Wake County.

Its real and personal property was valued in 1957 at \$2,540,535. Its tax rate for the fiscal year was \$.90. According to the U. S. Census, 823 people lived within its limits in 1900; and this number increased to 3,704 in 1950.

Mayor
Commissioner
Commissioner
Commissioner
Commissioner
Commissioner
Clerk
Treasnrer
Tax Collector
Attorney
Chief of Police
Fire Chief
Street Supt.
Water & Sewer Supt.
Building Inspector

Ben T. Aycock
Paul K. Brixhoff
Walter H. Holding
Stewart A. Newman
Nash H. Underwood
John T. Waylar d
W. F. Carmichael
W. F. Carmichael
J. C. Keeder
Sam A. Memory
Albert Ferry
B. H. Hobgood, Jr.
G. G. Hill
G. G. Hill

Whiteville



Whiteville (Columbus County) was chartered in 1810 [Ch. LX, N. C. Laws, 1810 Session], and took its name from either John White, Governor of the Raleigh Colony on Roanoke Island or from John B. White, State Senator (1809-10).

Its real and personal property was valued in 1957 at \$5,980,356. Its tax rate for the fiscal year 1957-58 was \$2.25. According to the U. S. Census, 643 people lived within its limits in 1900; and this number increased to 4,238 in 1950.

Mayor Titus C. Williamson
Councilman Sam T. Gore
Councilman N. H. McNeill
Councilman C. D. Dutton
Manager W. S. Huggins
Clerk Mrs. Meda Williamson
Accountart Mrs. Meda Williamson
Tax Collector Mrs. Meda Williamson
Attorney R. H. Burns, Jr.
Chnef of Police
Fire Chief Dir. of Public Works
Building Inspector W. S. Rushing

Williamston

Williamston (Martin County) was organized in 1779 [Ch. 35, N. C. Laws, 1779 Session], and took its name from William Williams, Colonel of the county militia during the Revolution, and the town's first state senator.

Its real and personal property was valued in 1957 at \$7,176,952. Its tax rate for the fiscal year 1957-58 was \$2.00 According to the U. S. Census, 248 people lived within its limits in 1800; and this number increased to 912 in 1900, and to 4,975 in 1950.

Commissioner
Commissioner
Commissioner
Commissioner
Commissioner
Commissioner
Clerk
Treasurer
Tax Collector
Attorney
Charl
Chief of Police
Fire Chief
Street Supt.
Water & Sewer Supt.
Building Inspector

N. C. Green
W. M. Baker
H. L. Barnind
G. W. Corey
R. A. Critcher, Jr.
W. O. Griffin
J. B. Godwin
J. B. Godwin
J. B. Godwin
G. P. Hail
G. P. Hail
G. F. Hail

IV. Cities with Populations of 1,000 to 2,500

Aberdeen

Aberdeen (Moore County) was chartered in 1893 [Ch. 220, N. C. Pr. Laws, 1893 Session], and took its name from the Scottish seaport. It was called Blue's Crossing until 1887.

Its real and personal property was valued in 1957 at \$2,427,008. Its tax rate for the fiscal year 1957-58 was \$1.75. According to the U. S. Census, 559 people lived within its limits in 1900; and this number increased to 1,603 in 1950.

Mayor Dr. E. M. Medlin
Councilman J. J. Greer
Councilman E. O. Freemau
Councilman George D. Anderson
Councilman H. W. Doub
Coterk Robert A. Vat-va
Tax Collector A. Vat-va
Attorney Johnson & Johnson
Chief of Police L. K. Smith
Fire Chief A. J. Smith
Street Snpt. W. B. Phillips

Andrews

Andrews (Cherokee County) was chartered in 1905 [Ch. 135, N. C. Pr. Laws, 1905 Session], and took its name from Colonel A. B. Andrews, a leader in the development of the Western North Carolina Railroad.

Its real and personal property was valued in 1957 at \$1,501,606. Its tax rate for the fiscal year 1957-58 was \$1.40. According to the U. S. Census, 936 people lived within the limits in 1910; and this number increased to 1,397 in 1950.

Mayor Alderman Alderman Alderman Alderman Clerk Tax Collector Attorney Chief of Police Fire Chief Water & Sewer Supt. Percy B. Ferche?
J. Luther Trnett
Galusha Pullium
Zeb Conley
A. B. Chandler, Sr
Mrs. Zora R. Bryson
Frank H. Mchaffe,
H. L. McKeever
Frank H. Mehaffe
Jeff Brooks
Olen H. Hughes

Angier



Angier (Harnett County) was chartered in 1901 [Ch. 181, N. C. Pr. Laws, 1901 Session], and took its name from Colonel John C. Angier, one of the town's founders.

Its real and personal property was valued in 1957 at \$1,678,580. Its tax

rate for the fiscal year 1957-58 was \$1.50. According to the U. S. Census, 221 people lived within its limits in 1910; and this number increased to 1,182 in 1950.

Mayor
Commissioners
Commissioner
Commissioner
Commissioner
Clerk
Tax Collector
Attorney
Chief of Police
Fire Chief
Dir., Public Works
Water & Sewer Supt.

W. B. Williams
Edward Matthews
P. L. Campbell
J. M Byrd
Clyde R. Ferreil
Mrs. Jane S. Tutor
Mrs. Jane S. Tutor
Robert R. Morgan
Woodrow Hockada;
Charles G. Noudan
Ray Feirell
Ray Ferreil

Apex

Apex (Wake County) was chartered in 1873 [Ch. 52, N. C. Pr. Laws, 1872-73 Session], and was so named because it was supposedly the highest point on the Seaboard Air Line Railroad between Richmond, Virginia, and Jacksonville, Florida.

Its real and personal property was valued in 1957 at \$1,609,864. Its tax rate for the fiscal year 1957-58 was \$1.00. According to the U. S. Census, 269 people lived within its limits in 1890, and this number increased to 1,065 in 1950.

Mayor
Commissioner
Commissioner
Commissioner
Commissioner
Commissioner
Clerk
Tax Collector
Attorney
Chief of Police
Fire Chef
Water System Supt.

E. B. Tindal, Jr
W. H. Livesay, Jr.
G. T. Rogers
S. B. Jones
B. Calvin Perry
H. F. DeWitt
Mrs. Della Mozingo
Carl P. Holleman
E. A. Capel
Ray Scott
E. A. Capel

Aulander

Aulander (Bertie County) was chartered in 1885 [Ch. 84, N. C. Pr. Laws, 1885 Session]. It was called Harmon's Crossroads until named Aulander in 1885.

Its real and personal property was valued in 1957 at \$1,135,769. Its tax rate for the fiscal year 1957-58 was \$2.00. According to the U. S. Census, 163 people lived within its limits in 1890; and this number increased to 1,112 in 1950.

Mayor Commissioner Commissioner Commissioner Clerk Tax Collector Chief of Police Fire Chief City Engineer Cohen W. Parker
T. J. Hoggard
D. W. Patrick
Junious Holloman
T. H. Griffith
George Leonhirth
E. W. Burden
R. E. White

Ayden



Ayden (Pitt County) was chartered in 1891 [Ch. 27, N. C. Pr. Laws, 1891 Session].

Its real and personal property was valued in 1957 at \$3,287,192. Its tax rate for the fiscal year 1957-58 was \$1.50. According to the U. S. Census, 557 people lived within its limits in 1900; and this number increased to 2,282 in 1950.

Mayor Commissioner Commissioner Commissioner Commissioner Clerk Tax Collector Attorney Chief of Police

Street Supt.

S. Frank Peterson
Harry Mumford
Ross Persinger
Robert Harris
Norman Davi
Edison Gibson
Cleveland Paylor
Robert Booth
H. V. Chandler, Jr.
Larry Tripp
J. W. Barfield

Benson

Benson (Johnston County) was chartered in 1887 [Ch. 155, N. C. Pr. Laws, 1887 Session], and took its name from M. C. Benson, pioneer settler and land owner.

Its real and personal property was valued in 1957 at \$2,629,161. Its tax rate for the fiscal year 1957-58 was \$1.50. According to the U. S. Census, 191 people lived within its limits in 1890; and this number increased to 2,102 in 1950.

Mayor Commissioner Commissioner Commissioner Cierk Tax Collector Attorney Chief of Police J. Ed. Johnson Emery L. Miller Ralph B. Whittington Robert G. Adams Y. Ira Tart Julian Godwin Julian Godwin Levinson & Levinson: J. G. Medlin Joseph O. Dixon

Bethel



Bethel (Pitt County) was chartered in 1873 [Ch. 20, N. C. Pr. Laws, 1873-74 Session], and took its name from the Old Bethel Meetinghouse.

Its real and personal property was valued in 1957 at \$1,626,908. Its tax rate for the fiscal year 1957-58 was \$1.60. According to the U. S. Census, 377 people lived within its limits in 1890; and this number increased to 1,402 in 1950.

Mayor
Commissioner
Commissioner
Commissioner
Commissioner
Commissioner
Commissioner
Clerk
Attorney
Chief of Police
Fire Chief
Public Works Dir.

C. W. Everctt
W. E. Andrews
J. M. Butterworth
J. R. Cullifer
M. L. James
R. J. Whitehurst
M. L. James
C. W. Everett
Walter Gray
George Abeyonn's
Walter Gray

Biscoe

Biscoe (Montgomery County) was chartered in 1901 [Ch. 24, N. C. Pr Laws, 1901 Session], and took its

name from Major Henry Biscoe, a lumber commission merchant.

Its real and personal property was valued in 1957 at \$1,395,394. Its tax rate for the fiscal year 1957-58 was \$1.25. According to the U. S. Census, 697 people lived within its limits in 1910; and this number increased to 1,034 in 1950.

Mayor Commissioner Commissioner Commissioner Commissioner Commissioner Clerk Tax Collector Attorney Chief of Police Fire Chief Water System Supt. E. R. Burt, Jr.
Robert L. Ashill
Nelson Foushee
D. W. Huriev
W. C. Martin, Jr.
Oscar L. Stevens
Margaret B. Dunn
Margaret B. Dunn
Garland B. Garris
Earl McNeil
D. C. Deaton, Jr.
D. A. Dunn, Jr.

Black Mountain

Black Mountain (Buncombe County) was chartered in 1893 [Ch. 243, N. C. Pr. Laws, 1893 Session], and took its name from the local mountain range.

Its real and personal property was valued in 1957 at \$2,492,321. Its tax rate for the fiscal year 1957-58 was \$1.50. According to the U. S. Census, 200 people lived within its limits in 1900; and this increased to 1,174 in 1950.

Mayor Alderman Alderman Alderman Clerk Tax Collector Attorney Chief of Police Fire Chief City Engineer Water System Supt. Richard B. Stone A. F. Tyson, Jr. W. L. Wheelon Marcus Begley Richard T. Greene Richard T. Greene Ronald E. Finch L. A. Allen L. A. Allen Robert J. Martin S. E. Brackett

Boiling Springs

Boiling Springs (Cleveland County) was chartered in 1911 [Ch. 279, N. C. Pr. Laws, 1911 Session], and took its name from a boiling spring, known since the days of the Cherokee.

Its real and personal property was valued in 1957 at \$1,019,833. Its tax rate for the fiscal year 1957-58 was \$.80. According to the U. S. Census, 672 people lived within its limits in 1930; and this number increased to 1,145 in 1950.

Mayor Commissioner Commissioner Commissioner Commissioner Commissioner Clerk Tax Collector Attorney Chief of Police Fire Chief Water Supt. Sewer Supt. Marvin Bridges
James Beasou
O. P. Hamrick
Robert Hamrick
Grover McSwain
Graham C. Hamrick
Hubert C. Dixon
Hubert C. Dixon
A. A. Powell
C. O. Jones
Robert Hamrick
Graham C. Hamrick
Robert Hamrick

Bryson City



Bryson City (Swain County) was chartered in 1887 [Ch. 11, N. C. Pr.

Laws, 1887 Session], and took its name from Col. Thaddeus Bryson, a prominent citizen. It was originally called Charleston.

Its real and personal property was valued in 1957 at \$1,953,281. Its tax rate for the fiscal year 1957-58 was \$1.70. According to the U. S. Census, 417 people lived within its limits in 1900; and this number increased to 1,499 in 1950.

 Mayor
 W. T

 Aiderman
 R. E.

 Alderman
 C.

 Alderman
 Glent

 Alderman
 Jame

 Clerk
 Jac

 Tax Collector
 Jac

 Attorney
 E. B.

 Chief of Police
 H. H.

 Fire Chief
 W. T

 Engineer
 Claude

 Water & Sewer Supt.
 Claude

W. T. Hyams
R. E. Medford
C. F. Plott
Glenn Coulcy
James Sneed
Jack Welch
Jack Welch
E. B. Whitaker
H. H. Sandlin
W. T. Hyams
Claude Tallent
Claude Tallent

Burgaw

Burgaw (Pender County) was chartered in 1879 [Ch. 23, N. C. Pr. Laws, 1879 Session], and took its name from a small tribe of Indians.

Its real and personal property was valued in 1957 at \$1,858,226. Its tax rate for the fiscal year 1957-58 was \$1.70. According to the U. S. Census, 566 people lived within its limits in 1890; and this number increased to 1,613 in 1950.

Mayor
Commissioner
Clerk
Tax: Collector
Attorney
Chief of Police
Chief of Police
Fire Chief
Street Supt.
Water Supt.

W. M. Baker
Charles M. Baker
Luer M. Baker
Luer

Burnsville

Burnsville (Yancey County) was chartered in 1857 [Ch 100, N. C. Pr. Laws, 1857 Session], and took its name from Otway Burns, privateer of the War of 1812.

Its real and personal property was valued in 1957 at \$1,603,819. Its tax rate for the fiscal year 1957-58 was \$2.25. According to the U. S. Census, 866 people lived within its limits in 1930; and this number increased to 1,341 in 1950.

Mayor Dover R. Fouts
Commissioner
Commissioner
Clerk Mrs. Victoria L. King
Attorney C. P. Randolph
Fire Chief Robert B. Hilliard
Water & Sewer Supt.

Dover R. Fouts
At F. Bryson
Max Penland
Mrs. Victoria L. King
C. P. Randolph
Robert B. Hilliard
D. M. Sholes
Water & Sewer Supt.

Carolina Beach

Carolina Beach (New Hanover County) was chartered in 1925 [Ch. 117, N. C. Pr. Laws, 1925 Session].

Its real and personal property was valued in 1957 at \$3,645,896. Its tax rate for the fiscal year 1957-58 was \$2.15. According to the U. S. Census, 95 people lived within its limits in 1930; and this number increased to 1,080 in 1950.

Mayor A. L. Mansfield Councilman N. E. Moore, Jr. Councilman Councilman Councilman Manager Clerk Tay Collector Attorney Fire Chief Street Supt. C. R. Leman Cliff Lewis A. N. Goodson Stacey Thomas W. W. Carlyle Sam W. Johnson Addison Hewlett Jr. J. A. Knox W. H. Hardee

Carrboro



Carrboro (Orange County) was chartered in 1911 [Ch. 315, N. C. Pr. Laws, 1911 Session], and took its name from Julian S. Carr, who established a mill there. Carrboro was called Venable before 1913 [Ch. 97, N. C. Pr. Laws, 1913, Ext. Session].

Its real and personal poperty was valued in 1957 at \$5,230,493. Its tax rate for the fiscal year 1957-58 was \$.93. According to the U. S. Census, 1,129 people lived within its limits in 1920; and this number increased to 1,795 in 1950.

Mayor
Commissioner
Comk
Commissioner
Commiss

Carthage

Carthage (Moore County) was chartered in 1796 [Ch. 85, N. C. Laws, 1796 Session], and was called Fagansville until 1806 [Ch. 48, N. C. Laws, 1806 Session] when it was renamed for the ancient city in Africa.

Its real and personal property was valued in 1957 at \$1,837,139. Its tax rate for the fiscal year 1957-58 was \$1.70. According to the U. S. Census, 605 people lived within its limits in 1900; and this number increased to 1,194 in 1950.

Mayor George H. Carter
Commissioner Wilton H. Brown
Commissioner Lee R. McDonald
Commissioner William "Doyle" Miller
Commissioner G. K. Suggs
Clerk Jessie Wallace
Tax Collector Jessie Wallace
Attorney Boyette & Brogden
Chief of Police W. P. Lane
Fire Chief Hugh W. Jackson
Public Works Dir.

Cary

Cary (Wake County) was chartered in 1871 [Ch. 80, N. C. Pr. Laws, 1870-71 Session], and was first called Page or Page's Siding, but was renamed for Senator Cary of Ohio, a prohibitionist leader.

Its real and personal property was valued in 1957 at \$2,763,076. Its tax rate for the fiscal year 1957-58 was \$1.95. According to the U. S. Census, 333 people lived within its limits in 1900; and this number increased to 1,446 in 1950.

Mayor
Commissioner

Chadbourn

Chadbourn (Columbus County) was chartered in 1883 [Ch. 93, N. C. Pr. Laws, 1883 Session], and took its name from a family of lumber merchants.

Its real and personal property was valued in 1957 at \$1,925,133. Its tax rate for the fiscal year 1957-58 was \$1.85. According to the U. S. Census, 156 people lived within its limits in 1890; and this increased to 2,103 in 1950.

Mayor
Commissioner
Clerk
Clerk
Clerk
Clerk
Clerk
Clerk
Clerk
Cleft
Attorney
Clitief of Police
Fire Chief
Water & Sewer Supt.

F. M. Brown
David Thompson
W J. Rawis
Estelle
B. Carter
Hilliard
E. Kinlaw
Clitief of Police
D. C. Taylor
M. A. Carter
Water & Sewer Supt.

China Grove

China Grove (Rowan County) was chartered in 1889 [Ch. 180, N. C. Pr. Laws, 1889 Session], and took its name from a beautiful grove of chinaberry trees.

Its real and personal property was valued in 1957 at \$3,663,703. Its tax rate for the fiscal year 1957-58 was \$1.00. According to the U. S. Census, 174 people lived within its limits in 1890; and this number increased to 1,491 in 1950.

Mayor
Alderman
Alderman
Alderman
Alderman
Alderman
Alderman
Alderman
Alderman
C. E. Menius
Alderman
C. H. Safrit
Alderman
M. E. Whicker
Clerk
Tax Collector
Attorney
Attorney
Stahle Linn, Jr.
Chief of Police
Fire Chief
Street Supt.
Water Supt.
Alderman
M. E. Whicker
H. A. Lentz
Thomas G. Kyles
Fire Chief
A. Freeze
M. B. Kluttz
Water Supt.
M. B. Kluttz

Clayton

Clayton (Johnston County) was chartered in 1869 [Ch. 133, N. C. Pr. Laws, 1868-69 Session], and was first called Stallings Station for a local family, but changed to Clayton for an academy of that name established there.

Its real and personal property was valued in 1957 at \$2,463,766. Its tax rate for the fiscal year 1957-58 was \$1.00. According to the U. S. Census, 754 people lived within its limits in 1900; and this number increased to 2,229 in 1950.

Mayor
Commissioner
Commissioner
Commissioner
Commissioner
Commissioner
Clerk
Tax Collector
Attorncy
Chief of Police
Fire Chief
Water & Sewer Supt.

John W. Mayo Howard Hocutt M. W. Knott M. P. Stallings R. W. Sanders Charles J. Jones W. P. Creech W. P. Creech T. Yates Dobson C. D. Allen Delma Blinson Eugene Canady

Coats

Coats (Harnett County) was chartered in 1905 [Ch. 362, N. C. Pr. Laws, 1905 Session], and took its name from Elder Tom Coats, founder of the town.

Its real and personal property was valued in 1957 at \$876,363. Its tax rate for the fiscal year 1957-58 was \$1.20. According to the U. S. Census, 169 people lived within its limits in 1910; and this number has increased to 1,047 in 1950.

Mayor Commissioner Commissioner Commissioner Commissioner Clerk Tax Collector Attorney Chief of Police Fire Chief C. J. Turlington Lester B. Williams Sherrill Coats Grady Matthews J. D. Lamn Lester B. Williams L. A. McLeod B. F. McLeod W. P. Peagram Haywood Roberts

Columbia

Columbia (Tyrrell County) was chartered in 1793 [Ch. 41, N. C. Pr. Laws, 1793 Session], and was known as Heart's Desire and the town of Elizabeth, until renamed for the United States in 1855 Ch. 269.

Its real and personal property was valued in 1957 at \$1,576,758. Its tax rate for the fiscal year 1957-58 was \$1.10. According to the U. S. Census, 382 people lived within its limits in 1900; and this number increased to 1,161 in 1950.

Mayor H. T. T. Alderman Wiley Alderman E. S. Alderman Lloyd B. Alderman Ab. Alderman Bor Clerk Louis Tax Collector J. Attorney H. Chief of Police Street Supt. Water & Sewer Supt.

H. T. Davenport
Wiley Armstong
E. S. Brickhouse
Joyd B. Davenpo.t
Abner Harreil
Borden McCles
Louise A. Hales
J. L. Poston
H. L. Swain
J. L. Poston
J. L. Poston
J. L. Poston
J. L. Poston

Conover



Conover (Catawba County) was chartered in 1877 [Ch. 54, N. C. Pub. Laws, 1876-77 Session], and took its name from the Italian sculptor Canova, whose statue of George Washington was destroyed by a fire that leveled the Statehouse in Raleigh, 1831.

Its real and personal property was valued in 1957 at \$4,551,582. Its tax rate for the fiscal year 1957-58 was \$1.35. According to the U. S. Census, 337 people lived within its limits in 1890; and this number increased to 1,164 in 1950.

Mayor
Commissioner
Commissioner
Commissioner
Commissioner
Commissioner
Clerk
Tax Collector
Attorney
Chief of Police
Fire Chief
Public Works Dir.
Water & Sewer Supt.

Charles C. C. Bout
Floyd K. Brown, Sr.
James P. Isenhower
Fred Y. Fox
J. Olin Winters
Harvey O. Hawn
W. A. Moehlmann
W. A. Moehlmann
W. J. Sherrod
James A. Fairchild
John Alvin Bolick
Floyd K. Brown, Sr.
Alvin E. Flowers


Cornelius

Cornelius (Mecklenburg County) was chartered in 1905 [Ch. 367, N. C. Pr. Laws, 1905 Session], and took its name from John Cornelius, textile manufacturer.

Its real and personal proverty was valued in 1957 at \$2,754,882. Its tax rate for the fiscal year 1957-58 was \$.60. According to the U. S. Census, 833 people lived within its limits in 1910; and this number increased to 1,548 in 1950.

Mayor Commissioner Commissioner Commissioner Commissioner Commissioner Clerk Tax Collector Attorney Chief of Police Fire Chief Street Supt. B. S. Sherrill, Sr.
Kames L. McConnell, Jr.
Robert Goforth
Sam L. James
Bill Torrence
Clontz Robbins
Steve Brotherton
Steve Brotherton
William E. Poe
W. B. Jetton
S. M. Honeycutt
Kermit W. Ballard

Dallas



Dallas (Gaston County) was chartered in 1863 [Ch. 44, N. C. Pr. Laws 1862-63 Session], and took its name from George W. Dallas, Vice President of the United States (1845-49).

Its real and personal property was valued in 1957 at \$2,017,623. Its tax rate for the fiscal year 1957-58 was \$1.10. According to the U. S. Census, 441 people lived within its limits in 1890; and this number increased to 2,454 in 1950.

Mayor Alderman Alderman Alderman Alderman Clerk Tax Collector Chief of Police A. J. Maxwell Harry Shelten Howard W. Lay J. Harris Fields James W. Paysuer Willard F. Best J. J. Moore J. J. Moore S. R. Davidson Fire Chief Water & Sewer Supt. C. S. Cloninger W. D. Thornburg

Davidson

Davidson (Mecklenburg County) was chartered in 1879 [Ch. 32, N. C. Pub. Laws, 1879 Session], and took its name from General William Lee Davidson, Revolutionary leader.

Its real and personal property was valued in 1957 at \$3,020,034. Its tax rate for the fiscal year 1957-58 was \$.65. According to the U. S. Census, 481 people lived within its limits in 1890; and this number increased to 2,423 in 1950.

Mayor Commissioner Commissioner Commissioner Commissioner Commissioner Clerk Tax Collector Attorney Chief of Police Fire Chief F. L. Jackson
J. Barry Caldwell
J. T. Kimbrough
T. F. Lothery
E. T. McEver
C. A. Petts
M. W. McGill
Mrs. S. A. Thompson
H. B. Arbuckle
Joe Wally
James Fortner

East Spencer

East Spencer (Rowan County) was chartered in 1901 [Ch. 74, N. C. Pr. Laws, 1901 Session], and took its name from Spencer, to which it is adjacent. It was first known as Southern City.

Its real and personal property was valued in 1957 at \$1,663,083. Its tax rate for the fiscal year 1957-58 was \$1.2966. According to the U. S. Census, 1,729 people lived within its limits in 1910; and this number increased to 2,-444 in 1950.

Mayor Alderman Alderman Alderman Alderman Clerk Tax Collector Attorney Chief of Police Fire Chief Street Supt. Water Supt. J. R. Gobble
W. H. Rusher
G. L. Lyelly
C. A. Myeik
S. R. Secrest, Sr.
Mrs. William Thompson
Claudie Beck
George R. Uzzell
Claudie Beck
H. L. Waller, Jr.
Claudie Beck
Claudie Beck

Elizabethtown

Elizabethtown (Bladen County) was chartered in 1843 [Ch. 30, N. C. Laws, 1842-43 Session], and took its name either from Queen Elizabeth of England or from a sweetheart of Isaac Jones on whose land the town was laid out.

whose land the town was laid out. Its real and personal property was valued in 1957 at \$3,176,425. Its tax rate for the fiscal year 1957-58 was \$1.40. According to the U. S. Census, 144 people lived within its limits in 1900; and this number increased to 1,611 in 1950.

Mayor C. P. Edge
Alderman Chatham C. Clerk
Alderman Wilton H. Melvin
Alderman Roy Jessup
Clerk Mrs. Lillian J. Keth
Tax Collector H. H. Clark
Attorney Chief of Police
Fire Chief Street Supt.
Water & Sewer Supt.

Elon College

Elon College (Alamance County) was chartered in 1893 [Ch. 315, N. C. Pr. Laws, 1893 Session], and took its

name from the Hebrew word for oak because of a beautiful grove of oaks on the site. It was first called Mill Point because of a freight depot for mill products manufactured nearby.

Its real and personal property was valued in 1957 at \$925,833. Its tax rate for the fiscal year 1957-58 was \$1.15. According to the U. S. Census, 638 people lived within its limits in 1900; and this number increased to 1,-109 in 1950.

Mayor
Commissioner
Commissioner
Commissioner
Commissioner
Commissioner
Commissioner
Clerk
Tax Collector
Attorney
Chief of Police
Fire Chief
Street Supt.
Water & Sewer Supt.

J. D. Schmidt
E. S. Lankford
C. Dwight Wall
L. D. Martin
L. W. Wagoner
J. L. Dixon
Mrs. Walter E. lox
Mrs. Walter E. Ccx
John Zanthos
H. F. Hilliard
William F. Clark
H. F. Hilliard
H. F. Hilliard

Enfield



Enfield (Halifax County) was chartered in 1861 [Ch. 165, N. C. Pr. Laws, 1860-61 Session], and took its name from the birthplace of John Wesley in England. It was originally called Huckleberry Swamp.

Its real and personal property was valued in 1957 at \$3,398,834. Its tax rate for the fiscal year 1957-58 was \$1.40. According to the U. S. Census, 568 people lived within its limits in 1890; and this number increased to 2,361 in 1950.

Mayor
Commissioner
Commissioner
Commissioner
Coumissioner
Clerk
Attorney
Chief of Police
Fire Chief
Public Works Dir.
Water & Sewer Supt.

R. E. Shervette, Jr.
Tom Williams, Jr.
A. P. Coltrain
T. B. Slade, III
J. L. Bellamy
C. D. Graham
Rom B. Parker, ⁷r.
F. C. Sykes
Harold H. Burrows
C. N. Strickland
J. E. Forrest

Fair Bluff

Fair Bluff (Columbus County) was chartered in 1873 [Ch. 84, N. C. Pr. Laws, 1872-73 Session], and took its name from the physical characteristics of the region.

Its real and personal property was valued in 1957 at \$779,175. Its tax rate for the fiscal year 1957-58 was \$1.70. According to the U. S. Census, 243 people lived within its limits in 1890; and this number increased to 1,056 in 1950.

Mayor Commissioner Commissioner W. A. Braccy Spruell Britt Garlen Cole Commissioner Commissioner Commissioner Clerk Tax Collector Attorney Fire Chief M. J. Atkinson
J. L. Minten
W. D. Smail
Mrs. D. E. Parrish
J. B. Evre
Garlen Cole

Fairmont

Fairmont (Robeson County) was originally chartered in 1899 [Ch. 112, N. C. Pr. Laws, 1899 Session] as Union City. It had been known as Ashepole prior to 1899, and in 1901 it became Ashepole again [Ch. 82, N. C. Pr. Laws, 1901 Session]. Then, in 1907 its name was changed again, this time to Fairmont [Ch 42, N. C. Pr. Laws, 1907 Session].

Its real and personal property was valued in 1957 at \$2,148,234. Its tax rate for the fiscal year 1957-58 was \$1.80. According to the U. S. Census, 432 people lived within its limits in 1900; and this number increased to 2,319 in 1950.

Mayor
Commissioner
Commissioner
Commissioner
Commissioner
Clerk
Tax Collector
Attorney
Chief of Police
Fire Chief
Street Supt.
Water & Sewer Supt.

P. L. Fisher
G. H. Floyd
J. H. McCollum
J. Wilton Lewis
Herman Campbei
J. E. Bristow
W. R. Rogers
David M. Britt
W. R. Rogers
W. O. Jones
Marvin Pittman
Marvin Pittman

Franklin



Franklin (Macon County) was chartered in 1855 [Ch. 257, N. C. Pr. Laws, 1854-55 Session], and took its name from Jesse Franklin, Governor of North Carolina (1820-21).

Its real and personal property was valued in 1957 at \$3,427,440. Its tax rate for the fiscal year 1957-58 was \$1.20. According to the U. S. Census, 335 people lived within its limits in 1900; and this number increased to 1,975 in 1950.

Mayor
Alderman
Alderman
Alderman
Alderman
Alderman
Alderman
Clerk
Tax Collector
Attorney
Chief of Police
Fire Chief
Water Supt.

W. C. Burrell
A. G. Cagle
W. P. Bryant
E. C. Shock
Dr. J. W. Kahn
P. J. Dryman
Frank L. Herry, Jr.
Ray Swafford
Ray Swafford
R. S. Jones
C. D. Ba.1d
A. C. Tysinger
Herman L. Childers

Franklinton



Franklinton (Franklin County) was chartered in 1842 [Ch. 32, N. C. Pr. Laws, 1842-43 Session], and took its name from Benjamin Franklin.

Its real and personal property was valued in 1957 at \$1,698,905. Its tax rate for the fiscal year 1957-58 was \$1.75. According to the U. S. Census, 761 people lived within its limits in 1900; and this number increased to 1,-414 in 1950.

Mayor Commissioner Commissioner Commissioner Commissioner Commissioner Commissioner Clerk Tax Collector Attorney Fire Chief Street Supt. Water Supt. W. A. "Bill" Hardy
G. L. Appleford
G. L. Cocke
Raymond Harris
C. A. Paybe
W. P. Pearce, Jr.
Mrs. Ormond M. Collins
Mrs. Ormond M. Collins
T. F. East
E. V. Whitaker
W. W. Vaughan
C. G. Hight, Sr.

Fremont

Fremont (Wayne County) was chartered in 1867 [Ch. 23, N. C. Pr. Laws, 1866-67 Session], and took its name from an official of the old Weldon and Wilmington Railroad. It was called Nahunta until the name was changed to Fremont [Ch. 75, N. C. Pr. Laws, 1868-69 Session].

Its real and personal property was valued in 1957 at \$2,045,191. Its tax rate for the fiscal year 1957-58 was \$1 25. According to the U. S. Census, 425 people lived within its limits in 1900; and this number increased to 1,395 in 1950.

Alderman
Alderman
Alderman
Alderman
Alderman
Alderman
Tax Collector
Clerk
Attorney
Chief of Folice
Fire Chief
Street Supt.
Water & Sewer Supt.

Mayor

Robert L. Root
Thomas H. Whitford
Jesse S. Stewart
Leonard D. Hooks
R. Glenn Hooks
Paul C. Blalock, Jr.
Mrs. Gela F. Muagrave
Mrs. Gela F. Muagrave
B. F. Aycock
W. B. Rich
Oscar E. Turlington
M. C. Tew
M. C. Tew
M. C. Tew

Fuquay Springs

Fuquay Springs (Wake County) was chartered in 1909 [Ch. 292, N. C. Pr. Laws, 1909 Session], and took its name from David and Stephen Fuquay, early settlers.

Its real and personal property was valued in 1957 at \$3,806,212. Its tax rate for the fiscal year 1957-58 was \$1.50. According to the U. S. Census, 127 people lived within its limits in 1910; and this number increased to 1,992 in 1950.

Mayor S. I. Lane
Commissioner Lloyd Surg
Commissioner John Rogets
Commissioner G. W. Sectt
Commissioner G. W. Sectt
Commissioner James Adama
Manager W. O. Conneil
Clerk W. O. Conneil
Tax Collector W. O. Conneil
Attorney R. A. Cotten
Chef of Police Leon Smith
Fire Chief W. L. Rowland
Water & Sewer Supt. W. L. Rowland

Garner

Garner (Wake County) was originally chartered in 1883 [Ch. 88, N. C. Pr. Laws, 1883 Session], as Garner's Station and took its name from its founder, H. C. Garner. This charter was repealed in 1891 [Ch. 284, N. C. Pr. Laws, 1891 Session], and the town was reincorporated in 1905 [Ch. 358, N. C. Pr. Laws, 1905 Session], as Garner.

Its real and personal property was valued in 1957 at \$2,779,438. Its tax rate for the fiscal year 1957-58 was \$.80. According to the U. S. Census, 284 people lived within its limits in 1910; and this number increased to 1,180 in 1950.

Mayor Alderman Alderman Alderman Alderman Alderman Town Supt. Clerk Tax Collector Attorney Fire Chief G. Earl Weaver
W. R. Rand
John Wiley Jones
W. L. Lloyd
George A. Frising
Kenneth W. Hah
M. M. Peacock
Mrs. Evelyn C. Whitaker
Mrs. Evelyn C. Whitaker
Samuel H. Johnson
W. R. Johnson

Gaston

Gaston (Northampton County) was chartered in 1949 [Ch. 1153, N. C. Sess. Laws, 1949 Session], and probably took its name from William Gaston, North Carolina Supreme Court Justice who wrote the song "Old North State."

Its real and personal property was valued in 1957 at \$803,991. Its tax rate for the fiscal year 1957-58 was \$1.00. According to the U. S. Census, 1.218 people lived within its limits in 1950.

Mayor Commissioner Commissioner Commissioner Commissioner Commissioner Clerk Tax Collector Chief of Police Fire Chie John C. Gay R. L. Colston C. W. Poweli Aubrey L. Baird B. L. Cannon S. M. Copelanc Geraldine T. Jones Geraldine T. Jones Gradine T. Jones J. T. Knowles

Gibsonville



Gibsonville (Guilford County) was chartered in 1871 [Ch. 20, N. C. Pr.

Laws, 1870-71 Session], and took its name from Alfred and Joesph Gibson, local land and slave owners.

Its real and personal property was valued in 1957 at \$5,008,491. Its tax rate for the fiscal year 1957-58 was \$.98. According to the U. S. Census, 521 people lived within its limits in 1906; and this number increased to 1,866 in 1950.

Mayor Paul W. Edwarus
Alderman John O. Harper
Alderman Cannon B. May
Alderman Edward M. Burke
Alderman Edward M. Burke
Alderman Edward M. Burke
Clerk M. O. Wyrick
Tax Collector M. O. Wyrick
Attorney Beverly E. Moore
Chief of Police
Fire Chief Joe N. Ledbettor
Public Works Dir.
Water & Sewer Dir. C. S. Whitesell

Granite Falls

Granite Falls (Caldwell County) was chartered in 1899 [Ch. 323, N. C. Pr. Laws, 1899 Session], and took its name from a waterfall near the town.

Its real and personal property was valued in 1957 at \$8,683,556. Its tax rate for the fiscal year 1957-58 was \$.90. According to the U. S. Census, 277 people lived within its limits in 1900; and this number increased to 2,-286 in 1950.

Mayor Commissioner Commissioner Commissioner Commissioner Commissioner Commissioner Clerk Attorney Chief of Police Fire Chief Public Works Dir. Robert C. Wakefield
Mrs. Evelyn H. Kent
C. D. Macke
Boyce H. Mackie
Worth A. Yount
J. O. Terrell, Jr.
O. M. Hice
J. L. Putnam
L. M. Abernetny
Ralph H. Barlow
Junior T. Duffey
G. P. Marshall

Havelock

Havelock (Craven County) was chartered in 1959 [Ch. 952, N. C. Sess. Laws, 1959 Session]. It is said to have been named in honor of Sir Henry Havelock. Its population at the time of incorporation was estimated at 2,-200.

Mayor Commissioner Commissioner Commissioner Commissioner Commissioner Attorney George W. Griffin H. C. Wynne Jesse Lewis Norwood Sanders Irving Beck R. S. Lee Kennedy W. Ward

Hazelwood

Hazelwood (Haywood County) was chartered in 1905 [Ch. 91, N. C. Pr. Laws, 1905 Session], and took its name from the hazel bushes in the vicinity.

Its real and personal property was valued in 1957 at \$1,604,694. Its tax rate for the fiscal year 1957-58 was \$1.65. According to the U. S. Census, 428 people lived within its limits in 1910; and this number increased to 1,769 in 1950.

Mayor C. L. Fisher
Alderman L. B. Hooper
Alderman Glenn H. Wyatt
Cletk J. R. Carswell
Tax Collector
Attorney Chief of Police
Fire Chief
Street Supt.
Water & Sewer Supt.

C. L. Fisher
L. B. Hooper
Talmadge Woodar I
J. R. Carswell
Gene Wyat
William Medford
William Medford
O. L. Sutton
George Bischoft
Jerry Crawford
Jerry Crawford

Hertford



Hertford (Perquimans County) was chartered in 1758 [Ch. 6, N. C. Laws, 1758 Session], and took its name from the borough of Hertford, located in Hertfordshire, England.

Its real and personal property was valued in 1957 at \$1,804,575. Its tax rate for the fiscal year 1957-58 was \$1.35. According to the U. S. Census, 99 people lived within its limits in 1800; and this number increased to 369 in 1850, to 1,328 in 1900, and to 2,096 in 1950.

Mayor
Commissioner
Commissioner
Commissioner
Commissioner
Clerk
Tax Collector
Attorney
Chief of Police
Fire Chief
Street Supt.
Water & Sewer Supt.

V. N. Darden
R. L. Hollowell
A. W. Hefreu
W. A. White
H. C. Sullivau
R. C. Elliott
R. C. Elliott
Charles E. Johnson
V. N. Darden
R. C. Elliott
F. T. Britt
F. T. Britt

Hillsboro

Hillsboro (Orange County) was chartered in 1759 [Ch. 13, N. C. Laws, 1759 Session], as Childsburgh, for an attorney general of the colony; it was renamed by Governor Tryon in 1766 for the Earl of Hillsborough, English Secretary of State for America.

Its real and personal property was valued in 1957 at \$3,245,169. Its tax rate for the fiscal year 1957-58 was \$.75. According to the U. S. Census, 474 people lived within its limits in 1800; and this number increased to 857 in 1900, and to 1,329 in 1950.

Mayor Commissioner Commissioner Commissioner Commissioner Commissioner Tax Collector Attorney Chief of Police Fire Chief Water Supt. Ben G. Johnston
V. M. Forrest
Fred T. Claytor
Frank Walker
A. W. Crabtree
H. H. Strayhoru
Charlotte Coic
A. H. Graham
George W. Hunt
George W. Gilmore
M. P. Lloyd

Holly Ridge

Holly Ridge (Onslow County) was chartered August 15, 1941 by the Municipal Board of Control. It was named for the slight elevation and holly which once grew in the vicinity.

Its real and personal property was valued in 1957 at \$122,901. Its tax rate for the fiscal year 1957-58 was \$1.00. According to the U. S. Census, 1,082 people lived within its limits in 1950.

Mayor Commissioner Commissioner Commissioner W. Gerald Hines Earl M. Hines-K. E. Howard Calvin D. Kelly, Jr. Commissioner Commissioner Clerk Tax Collector Attorney Chief of Police Fire Chief Water Supt. William Rowe Ewell Woolard W. Gerald Hines William Rowe John D. Larkins, Jt. M. J. Wilson Robert E. Hines M. J. Wilson

Hope Mills

Hope Mills (Cumberland County) was chartered in 1891 [Ch. 349, N. C. Pr. Laws, 1891 Session], and was first named Rockfish until it was changed in 1891 to Hope Mills after the Civil War when the mills were rebuilt.

Its real and personal property was valued in 1957 at \$1,246,831. Its tax rate for the fiscal year 1957-58 was \$1.40. According to the U. S. Census, 881 people lived within its limits in 1900; and this number increased to 1,077 in 1950.

Mayor Commissioner Commissioner Commissioner Clerk Tax Collector Attorney Chief of Police Fire Chief James A. Gray
Paul K. Thames
Robert L. Jackson
Alfred N. Brafford
L. A. Priest
L. A. Priest
Coy E. Brewer
Burnice L. Short
Cicero Deaver

Jonesville

Jonesvi'le (Yadkin County) was chartered in 1852 [Ch. 212, N. C. Pr. Laws, 1852 Session], and took its name from a family of early settlers.

Its real and personal property was valued in 1957 at \$1,148,811. Its tex ate for the fiscal year 1957-58 was \$1.40. According to the U. S. Census, 621 people lived within its limits in 1910; and this number increased to 1,768 in 1950.

Mayor Commissioner Commissioner Commissioner Commissioner Commissioner Clerk Tax Collector Attorney Chief of Police Fne Chief Charles C. Check
Tom L. Osborne
M. Z. Smith
Aubrey Martia
D. S. Ingram
Walter Ros
Lon R. Vestal
Lon R. Vestal
H. B. Holcomb, Jr
Charlie Montgomery
Harold Holcomb

Kenly

Kenly (Johnston County) was chartered in 1887 [Ch. 92, N. C. Pr. Laws, 1887 Session], and took its name from J. I. Kenly, an official of the Atlantic Ccast Line Railroad.

Its real and personal property was valued in 1957 at \$1,014,891. Its tax rate for the fiscal year 1957-58 was \$1 00. According to the U. S. Census, 137 people lived within its limits in 1890; and this number increased to 1,129 in 1950.

Mayor Commissioner Commissioner Commissioner Commissioner Clerk Tax Collector Attorney Chief of Police Fire Chief Ernest Y. Wilkinson
Stephen A. Bass
Charles E. Boykın
Gilbert R. Whitlev
Havold Hinnant
Johnnie Wiggs
Hazel P. Alford
Hazel P. Alford
Paul D. Grady, Jr
N. E. Hinton
Blenn Hinnant

Kernersville

Kernersville (Forsyth County) was chartered in 1871 [Ch. 63, N. C. Pr.

Laws, 1870-71 Session], and took its name from the Körner family.

Its real and personal property was valued in 1957 at \$5,643,149. Its tax rate for the fiscal year 1957-58 was \$1.75. According to the U. S. Census, 652 people lived within its limits in 1900; and this number increased to 2,296 in 1950.

Mayor W. H. Morton
Alderman C. Leon Lasley
Alderman E. E. Shoro
Alderman J. M. Pinnix, Sr.
Alderman Mrs. Margaret Burks
Alderman J. F. Thompson
Clerk Ken B. Johnston
Attorney I. Carlyle
Fire Chief Oplice D. M. Syks
Fire Chief Ned Stuart
Public Works Dir. John T. Morgan

La Grange

La Grange (Lenoir County) was chartered in 1869 FCh, 100, N. C. Pr. Laws, 1868-69 Sessionl, and took its name from Lafayette's home near Paris.

Its real and personal property was valued in 1957 at \$1.939232. Its tax rate for the fiscal year 1957-58 was \$.80. According to the U. S. Census, \$53 people lived within its limits in 1000, and this number increased to 1,825 in 1950.

Mavot Sid J. Myers
Alderman Sid J. Myers
Alderman Treon H Creech
Alderman James B Corbin
Alderman James B Corbin
Alderman Roy L. Romse
Cleck Mrs. Velma C Faultener
Tax Collector Mrs. Velma C Faultener
Thomas B Griffin
Chief of Police P. O. James
E. W. Kinsey
Water & Sewer Supt.

H. C. Williams

Landis

Landis (Rowan County) was chartered in 1001 ICh, 245, N.C. Pr. Laws, 1001 Session], and took its name from Index Kenesaw Mountain Landis, who imposed a 20-million-dollar fine on the Standard Oil Company during the time when the community was selecting a name.

Its real and personal property was valued in 1957 at \$4.858.371. Its tax rate for the fiscal year 1957-58 was \$ 90. According to the U.S. Census, 437 people lived within the limits in 1910; and this number increased to 1,897 in 1950.

Mayor I Frank Lipe
Alderman Marshall L. Deadmin
Alderman Arthony A. Linn
Alderman Clav Wright
Clerk Bichard S. Carlisle
Attornev Chief of Police
Fire Chief
Public Works Dir.
Water & Sewer Supt.

Liberty

Liberty (Randolph County) was chartered in 1889 [Ch. 16, N. C. Pr. Laws, 1889 Session], and was named by John Leak, who established a plantation here in 1807.

Its real and personal property was

valued in 1957 at \$3,722,694. Its tax rate for the fiscal year 1957-58 was \$1.50. According to the U. S. Census, 366 people lived within its limits in 1890; and this number increased to 1,342 in 1950.

Mayor C. Troy Smith
Commissioner
Commissione

Lillington

Lillington (Harnett County) was chartered in 1859 [Ch. 220, N. C. Pr. Laws, 1858-59 Session], and took its name from Colonel Alexander Lillington, Revolutionary leader.

Its real and personal property was valued in 1957 at \$2,359,370. Its tax rate for the fiscal year 1957-58 was \$1.70. According to the U. S. Census, 65 people lived within its limits in 1900; and this number increased to 1,061 in 1950.

Mayor
Commissioner
Commissioner
Commissioner
Commissioner
Commissioner
Commissioner
Commissioner
Click
Tax Collector
Attorney
Fire Chief
Street Supt.
W. F. Hockaday, Jr.
W. F. Hockaday, Jr.

Littleton

Littleton (Halifax and Warren Counties) was chartered in 1877 [Ch. 475, N. C. Pub. Laws, 1876-77 Session], and took its name from William P. Little.

Its real and personal property was valued in 1957 at \$1,767,702. Its tax rate for the fiscal year 1957-58 was \$1.50. According to the U. S. Census, 534 people lived within its limits in 1890; and this number increased to 1,173 in 1950.

Mayor
Commissioner
Clerk
Tax Collector
Attorney
Chief of Police
Fire Chief
Public Works Dir.

D. A. Rose
Mrs. Nancy P. Myrick
R. G. Gupton
B. M. Hawfield
J. M. Stokes
Jos. P. Newsom
Jesse D. Pegram, Jr.

Longview

Longview (Catawba County) was chartered in 1907 [Ch. 430, N. C. Pr. Laws, 1907 Session].

Its real and personal property was valued in 1957 at \$3,966,620. Its tax rate for the fiscal year 1957-58 was \$1.40. According to the U. S. Census, 243 people lived within its limits in 1910; and this number increased to 2,-291 in 1950.

Mayor
Alderman
Alderman
Alderman
Alderman
Alderman
Clerk
Tax Collector
Attorney
Chief of Police
Fire Chief
Supt. of Public Works

S. Burl Winebarger
I. M. Frye
P. A. Sherrili
Joe Brannock
A. D. Frye
Carl Yates
Gerald K. Fleming
G. K. Fleming
Joe P. Whitener
James E. Parker
Charlie Eggers
Roy D. Hoffman

Lowell

Lowell (Gaston County) was chartered in 1879 [Ch. 62, N. C. Pr. Laws, 1879 Session], and took its name from the textile center, Lowell, Massachusetts.

Its real and personal property was valued in 1957 at \$2,449,053. Its tax rate for the fiscal year 1957-58 was \$.75. According to the U. S. Census, 290 people lived within its limits in 1900; and this number increased to 2.313 in 1950.

Mayor
Alderman
Alderman
Alderman
Alderman
Alderman
Clerk
Tax Collector
Attorney
Chief of Police
Fire Chief
Street Supt.
Water Supt.

Banks L. McArver, r.
Coit M. Robinson, Jr.
James M. Blair
Fred D. Fullbright
Woods Mitch-II
Harold Rankin
W. H. Holmes
W. H. Holmes
Wade W. Mitchem
Jack Ridley
Joe T. Roberts
Harold Rankin
S. J. Hand

McAdenville

McAdenville (Gaston County) was chartered in 1883[?], and took its name from R. Y. McAden, textile mill operator.

According to the U. S. Census, 1,144 people lived within its limits in 1900; and this number decreased to 1,060 in 1950.

Mayor Commissioner Commissioner Commissioner Clerk Water Supt. W. J. Pharr
W. Neal Pharr
W. D. Lucas
George A. Costner
J. Crawford Poag
L. M. Devinnev

Madison



Madison (Rockingham County) was chartered in 1815 [Ch. 62, N. C. Pr. Laws, 1815 Session], and took its name from James Madison, President of the United States.

Its real and personal property was valued in 1957 at \$5,093,692. Its tax rate for the fiscal year 1957-58 was \$1.25. According to the U. S. Census, 813 people lived within its limits in 1900; and this number increased to 1,789 in 1950.

Mayor
Commissioner
Commissioner
Commissioner
Commissioner
Commissioner
Commissioner
Manager
Clerk
Tax Collector
Attorney
Chief of Police
Fire Chief
Water & Sewer Supt.

W. N. Shuitz
R. A. Cardwell, Jr.
John S. Webster
John S. Yow, Jr.
T. A. Burton
Thomas O. Tuttie
S. F. Webster
R. F. Scott
S. F. Webster
R. F. Scott
Junius C. Brown
Paul C. Case
T. W. Highfill
G. T. Martin

Maiden

Maiden (Catawba County) was chartered in 1883 [Ch. 103, N. C. Pr. Laws, 1883 Session], and took its name from Maiden Creek.

Its real and personal property was valued in 1957 at \$3,092,168. Its tax rate for the fiscal year 1957-58 was \$1.20. According to the U. S. Census, 264 people lived within its limits in 1890; and this number increased to 1,952 in 1950.

Mayor Alderman Alderman Alderman Alderman Clerk Tax Collector Attorney Chief of Police Fire Chief Water & Sewer Supt. Paul A. Wilkinson
David Bolyk
Glenn Hodges
Glenn Manes
Tom Carpenter
Webb Wilkinson
Grady A. Hewitt
Grady A. Howitt
Richard A. Williams
Garland A. Biggerstaff
C. Banks Whisenant
E. A. Hawn

Mars Hill

Mars Hill (Madison County) was chartered in 1893 FCh. 20, N C. Pr. Laws, 1803 Session, and took its name from a hill in Athens, Greece.

Its real and nersonal property was valued in 1957 at \$791,228. Its tax rate for the fiscal year 1957-58 was \$1.20 According to the U. S. Census, 289 people lived within its limits in 1900; and this number increased to 1,404 in 1950.

Mayor Alderman Alderman Alderman Clerk Tax Collector Attorney Chief of Police Fire Chief Street Supt. John O. Tilson R. Bruce Sams Paul A. Turman Arthur Wood Paul A. Turman John P. Smith Joseph B. Huff Charles A. Duca Carl Eiler Manuel Briscoe

Marshville

Marshville (Union County) was chartered in 1877 [Ch. 94, N. C. Laws, 1876-77 Session], and took its name from the Marsh family who donated land for school and churches. The town was first known as Beaverdam and later as Griffinsville until the name was changed to Marshville in 1897 [Ch. 209, N. C. Pub. Laws, 1897 Session].

Its real and personal property was valued in 1957 at \$1,500,383. Its tax rate for the fiscal year 1957-58 was \$2.00. According to the U. S. Census, 349 people lived within its limits in 1900; and this number increased to 1,-258 in 1950.

Mayor R. B. Stegall
Alderman J. L. Bivens
Alderman Frank M. Morgan
Alderman B. H. Walters
Clerk Fred L. Plyler
Tax Collector Fred L. Plyler
Attorney Thomas & Griffin
Chief of Police W. E. Ashecraf:

Fire Chief Street Supt. Water & Sewer Supt. J. C. Griffin, Jr. Lloyd B. Efird Lloyd B. Efird

Maxton

Maxton (Robeson County) was chartered in 1874 [Ch. 121, N. C. Pr. Laws. 1873-74 Session], and was first called Quehele (Gaelic, shoe heel, for shape of stream), and later, Mackstown, because of the numerous Scottish settlers whose name began with Mac. The name was shortened by postal authorities to Maxton.

Its real and personal property was valued in 1957 at \$1,620,343. Its tax rate for the fiscal year 1957-58 was \$1.85. According to the U. S. Census, 935 people lived within its limits in 1900; and this number increased to 1,974 in 1950.

Mayor Commissioner Commissioner Commissioner Commissioner Clerk Tax Collector Attorney Chief of Police Fire Chief Public Works Dir. Water Supt. W. Howard Hasty
F. E. James
G. B. Stearns
W. A. Johnson
W. H. Stewart
I. L. McConegly
C. M. Castevens, Sr.
A. G. Williamston
R. W. Fisher
James Drennan
J. A. Jones, Sr.
J. A. Jones, Jr.

Mayodan



Mayodan (Rockingham County) was chartered in 1899 [Ch. 69, N. C. P.:. Laws, 1899 Session], and so named because it is located at the junction of the Mayo and the Dan Rivers.

Its real and personal property was valued in 1957 at \$4,364,792. Its tax rate for the fiscal year 1957-58 was \$.80. According to the U. S. Census, 904 people lived within its limits in 1900; and this number has increased to 2,246 in 1950.

Mayor Commissioner Commissioner Commissioner Commissioner Commissioner Clerk Tax Collector Attorney Chief of Police Robah C. Veach
Clyde H. Dalton
R. L. Blackard, Jr.
James A. Collinz
John V. Highfid
Albert R. O'Steen
Mrs. Gladys M. Lundcen
Eddie Weston
J. C. Johnson, Jr.
Eddie Weston
Eddie Weston
Eddie Weston

Mebane

Mebane (Alamance and Orange Counties) was chartered in 1880 [Ch. 7, N. C. Pr. Laws, 1880 Session], and took its name from the Mebane family, whose ancestors were Revolutionary soldiers. It was first called Mebansville until its name was changed in 1883 [Ch. 132, N. C. Pr. Laws, 1883 Session].

Its real and personal property was valued in 1957 at \$5,133,514. Its tax rate for the fiscal year 1957-58 was \$1.80. According to the U. S. Census, 218 people lived within its limits in 1900; and this number increased to 2,068 in 1950.

Mayor M. G. Walker
Commissioner B. F. Warren, Sr.
Commissioner J. W. Latta
Commissioner C. L. Malone
Commissioner C. L. Malone
Commissioner L. C. Gardner
Tax Collector
Attorney Lee W. Settle
Chief of Police D. W. Smith
Fire Chief J. E. Copley
Street Supt. A. M. Michael
Water Supt. A. M. Michael

Mocksville

Mocksville (Davie County) was chartered in 1839 [Ch. 66, N. C. Pr. Laws, 1838-39 Session], and took its name from the Mock family, who owned the site on which the town was founded.

Its real and personal property was valued in 1957 at \$6,306,837. Its tax rate for the fiscal year 1957-58 was \$1.00. According to the U. S. Census, 745 people lived within its limits in 1900; and this number increased to 1,-909 in 1950.

Mayor Commissioner C. F. Arndi
Commissioner L. S. Bowden
Commissioner R. W. Collette
Commissioner J. G. Hartley
Commissioner C. W. Young
Clerk H. C. Tomlinson
Attorney L. P. Martin, Jr.
Public Works Dir. Andrew Lagle
Fire Chief C. H. Tomlinson

Mount Gilead

Mount Gilead (Montgomery County) was chartered in 1899 [Ch. 90, N. C. Pr. Laws, 1899 Session], and took its name from a nearby mountain, which in turn took its name from the Biblical place name.

Its real and personal property was valued in 1957 at \$2,551,884. Its tax rate for the fiscal year 1957-58 was \$1.30. According to the U. S. Census, 395 people lived within its limits in 1900: and this number increased to 1,-201 in 1950.

Mayor
Commissioner
Commissioner
Commissioner
Commissioner
Clerk
Fire Chief
Water Supt.
Linw

Homer Haywood
Albert L. McAulay
R. B. Jordan, IiI
Billy Frank Haywood
Jerry M. Ingram
Albert L. McAulay
John J. Russell
Linwood M. Scarborough

Mount Holly

Mount Holly (Gaston County) was chartered in 1879 [Ch. 94, N. C. Pr. Laws, 1879 Session], and took its name from Mount Holly, N. J., where fine yarns were manufactured. It was first called Woodlawn.

Its real and personal property was valued in 1957 at \$5,903,973. Its tax rate for the fiscal year 1957-58 was \$1.65. According to the U. S. Census, 472 people lived within its limits in 1890; and this number increased to 2,241 in 1950.

Mayor
Alderman
Alderman
Alderman
Alderman
Alderman
Alderman
Alderman
Alderman
Alderman
Manager
Clerk
Mrs. June B. Patterson
Attorney
Chief of Police
Fire Chief
Street Supt.
W. G. Alligood
W. M. Beaty
A. L. Davenport
Lewis Price
B. Patterson
Mrs. June B. Patterson
Attorney
Max L. Childers
W. L. McKinney
Fire Chief
J. F. Dameron, Sr.
C. D. Beatty
Water & Sewer Supt.
C. D. Beatty

Mount Pleasant

Mount Pleasant (Cabarrus County) was chartered in 1859 [Ch. 208, N. C. Pr. Laws, 1858-59 Session], and took its name from the elevated site between Buffalo and Adams Creeks.

Its real and personal property was valued in 1957 at \$1,324,271. Its tax rate for the fiscal year 1957-58 was \$1.20. According to the U. S. Census, 444 people lived within its limits in 1900; and this number increased to 1,019 in 1950.

Mayor Hoy A. Moose
Commissioner L. Herman Barringer
Commissioner Archie B. Fisher
Commissioner Michael L. Polk
Commissioner H. L. Fisher
Tax Collector H. L. Fisher
Attorney Webster S. Medlut,
Chief of Police D. W. Colege
Fire Chief L. Herman Barringer

Murfreesboro

Murfreesboro (Hertford County) was chartered in 1786 [Ch. 59, N. C. Laws, 1786-87 Session], and took its name from William Murfree who gave land at Murfree's Landing for the town site

Its real and personal property was valued in 1957 at \$2,698.741. Its tax rate for the fiscal year 1957-58 was \$1.50. According to the U. S. Census, 253 people lived within its limits in 1800: and this number increased to 466 in 1860, to 809 in 1900, and to 2,140 in 1950.

Mayor Richard T. Van
Commissioner Albert E. H.il
Commissioner W. Vanghan Wiggine
Commissioner C. M. Forehand, Jr.
Commissioner C. M. Forehand, Jr.
Commissioner C. M. Forehand, Jr.
R. A. Parker
H. C. Councill
Tax Collector
Attornev J. Wm. Copeland
Chief of Police
Fire Chief E. P. Banks
Street Supt. W. T. Liverman
Water & Sewer Supt.

Murphy

Muruhy (Cherokee County) was chartered in 1851 fCh, 342. N. C. Pr. Laws. 1850-51 Session. and took its name from Archibald Debow Muruhev. "father of public education in North Carolina." Through a clerical error the "e" was dropped in the Legislative Act incorporating the town.

Its real and personal property was valued in 1957 at \$3.338.384. Its tax rate for the fiscal year 1957-58 was \$1.80. According to the U. S. Census, 803 people lived within its limits in 1890: an this number increased to 2,-433 in 1950.

Mayor L. L. Mason, Jr.
Councilman Cloe Moore
Councilman W. A. Singleton

Councilman
Councilman
Councilman
Councilman
Manager
Clerk
Tax Collector
Attorney
Chief of Police
Fire Chief
Water Supt.

Dr. Wm. R. Gossett
F. Bourne, Jr.
Alvin Buchanan
John Jordan
C. E. Johnson
C. E. Johnson
McKeever & Edwarrs
Neil Sneed
W. S. Dickey
Max Sneed

Nashville

Nashville (Nash County) was originally chartered in 1784 [Ch. 47, N. C. Laws, April 1784 Session], and took its name from General Francis Nash, brilliant young Revolutionary officer who fell at Germantown.

Its real and personal property was valued in 1957 at \$2,242,786. Its tax rate for the fiscal year 1957-58 was \$150. According to the U. S. Census, 479 people lived within its limits in 1900; and this number increased to 1,302 in 1950.

Mayor
Commissioner
Commissioner
Commissioner
Commissioner
Clerk
Tax Collector
Attorney
Chief of Police
Fire Chief
Street Supt.
Water Supt.

Milton Strickland
J. R. Nelm,
John M. Evans
Paul A. Moore
Allen C. Cooper, Jr.
Billie G. Kennedy
Billie G. Kennedy
L. L. Davenport
Thurman S. Hyde
W. W. Ward, Jr.
J. B. Manning, Jr.
J. B. Manning, Jr.

Norwood

Norwood (Stanley County) was chartered in 1881 [Ch. 18, N. C. Pr. Laws, 1881 Session], and took its name from the Norwood family. William Norwood was the first postmaster.

Its real and personal property was valued in 1957 at \$2,263,249. Its tax rate for the fiscal year 1957-58 was \$1 50. According to the U. S. Census, 159 people lived within its limits in 1890; and this number increased to 1,735 in 1950.

Mayor Commissioner Commissioner Commissioner Commissioner Commissioner Clerk Tax Collector Attorney Chief of Police Fire Chief Street Comm. Water Supt. Herbert J. Lentz
George W. Heafner
Robert L. Isenhour
Jeter L. Lee, Sr.
Kermit L. Young
W. Crowell Thompson
Mrs, Dorothy H. Tecter
Mrs. Fred E. Teeter
R. L. Smith
Floyd W. Lucas
Franklin Hutchinson
W. Crowell Thompson
C. S. Russell

Pembroke



Pembroke (Robeson County) was chartered in 1895 [Ch. 171, N. C. Pr. Laws, 1895 Session], and took its name from Pembroke Jones, an official of the Atlantic Coast Line Railroad.

Its real and personal property was valued in 1957 at \$1,150,532. Its tax rate for the fiscal year 1957-58 was \$1.90. According to the U. S. Census, 258 people lived within its limits in 1910; and this number increased to 1,212 in 1950.

Mayor James C. Oxendine
Commissioner Commissioner
Commissioner Commissioner
Commissioner
Commissioner
Commissioner
Commissioner
Commissioner
Clerk James A. Jacobs
Tax Collector
Attorney
Police Chief (Act.)
Fire Chief
Water Supt.
Sewer Supt.
James A. Jacobs
James A. Jacobs
James A. Jacobs
James A. Jacobs
Herry W. Locklear
R. Seavie Lowry
R. Seavie Lowry

Pilot Mountain

Pilot Mountain (Surry County) was chartered in 1889 [Ch. 138, N. C. Pr. Laws, 1889 Session], and took its name from the nearby mountain, which had served as a guide to Indian hunters and trappers.

Its real and personal property was valued in 1957 at \$2.034,945. Its tax rate for the fiscal year 1957-58 was \$140. According to the U. S. Census, 710 people lived within its limits in 1900; and this number increased to 1,092 in 1950.

Mayor Walter B. Thomas, Jr
Commissioner Glenn Stone
Commissioner Carl Clifton
Commissioner Clem Thomas
Commissioner Henry Harding
Clerk Edward W. Elliott
Tax Cellector Edward W. W. Norman
Chief of Police S. C. Patton
Fire Chief V. I. Boyles
Public Works Dir. Frank M. Adams

Pinetops

Pinetops (Edgecombe County) was chartered in 1903 [Ch. 164, N. C. Pr. Laws, 1903 Session], and took its name from the tree tops left by timber cutters.

Its real and personal property was valued in 1957 at \$1,094,396. Its tax rate for the fiscal year 1957-58 was \$1.25. According to the U. S. Census, 211 people lived within its limits in 1910; and this number increased to 1,031 in 1950.

Mayor W. E. Phillips, Jr.
Councilman J. C. Dunn
Councilman H. P. Jenkins
Councilman M. V. Scott
Councilman A. W. Hedgepeth
Councilman Sam G. Crist
Clerk Milton Carlton
Tax Collector Milton Carlton
Attorney D. C. Sessoms
Chief of Police Walter A. Fulford
Fire Chief R. R. Langley
Water Supt. R. R. Langley

Pineville

Pineville (Mecklenburg County) was chartered in 1873 [Ch. 41, N. C. Pr. Laws, 1872-73 Session], and took its name from the pine forests of the region.

Its real and personal property was valued in 1957 at \$2,915,573. Its tax rate for the fiscal year 1957-58 was \$85. According to the U. S. Census, 585 people lived within its limits in 1900; and this number increased to 1,-372 in 1950.

Mayor Commissioner Commissioner Commissioner Clerk Tax Collector Chief of Police Fire Chief Sewer Supt. Frank A. Ferguson Charles R. Yandell Hoyt J. Wiggonton, Jr. T. C. Robertson J. K. Farnis Jack G. Crump Jack G. Crump Barney O. Sutton Wm. E. Co.k Lewis R. Osborle

Pittsboro

Pittsboro (Chatham County) was chartered in 1785 [Ch. 60, N. C. Laws, 1785 Session], and took its name from William Pitt, Earl of Chatham, defender of the Colonists rights in the British Parliament.

Its real and personal property was valued in 1957 at \$2.086.730. Its tax rate for the fiscal year 1957-58 was \$1.25 According to the U. S. Census, 185 people lived within its limits in 1800; and this number increased to 424 in 1900, and to 1,094 in 1950.

Mayor
Commissioner
Clerk
Tax Collector
Attornev
Chief of Police
Fire Chief
Sam Beard
Street Supt.
Waler
Land A B. Johnson
A B. Johnson

Raeford

Rasford (Hoke County) was chartered in 1901 FCh. 125. N. C. Pr. Laws, 1901 Session, and took its name from the last syllables of two of the town's founders, J. A. MacRae and A. A. Williford.

Its real and personal property was valued in 1957 at \$6.061.715 Its tax rate for the fiscal year 1957-58 was \$1.05. According to the U. S. Census, 700 people lived within its limits in 1910; and this number increased to 2.030 in 1950.

Mayor
Commissioner
Commissioner
Commissioner
Commissioner
Commissioner
Cler's
Tax Collector
Attorney
Chief of Police
Fire Chief
Street Supt.
Water Supt.
Sewer Supt.

Alfred Cole
Angus J. Currie
Marion H. Gatlin
J. D. McMillian
John K. McNeill, Jr
Clyde E. Unchurch, Jr.
Charles E. Morrison
Charles E. Morrison
H. D. Harrison, Jr
Lawrence W. Stanton
H. A. Green
Vance Wiggins
J. C. McKenzie
J. C. McKenzie

Ramseur



Ramseur (Randolph County) was chartered in 1895 [Ch. 308, N. C. Pr. Laws, 1895 Session], and took its name

from General Stephen D. Ramseur, a Confederate commander.

Its real and personal property was valued in 1957 at \$3,070,510. Its tax rate for the fiscal year 1957-58 was \$1.40. According to the U. S. Census, 769 people lived within its limits in 100; and this number increased to 1,134 in 1950.

Mayor Fred A. Thomas
Commissioner M. A. Teague
Commissioner June L. Beane
Commissioner Odell Cox
Commissioner Clerk
Tax Collector Mrs. Betty J. Dorsett
Attorney Archie L. Smith
Chief of Police
Fire Chief C. Reece Hodgin
Street Supt. G. E. Kivett
Water Plant Supt.

Randleman

Randleman (Randolph County) was chartered in 1880 [Ch. 2, N. C. Pr. Laws, 1880 Session], and took its name from John B. Randleman, who, with John H. Ferree in 1872, acquired a cotton mill in the town.

Its real and personal property was valued in 1957 at \$3,050,532. Its tax rate for the fiscal year 1957-58 was \$1.55. According to the U. S. Census, 1.754 people lived within its limits in 1890; and this number increased to 2,066 in 1950.

Mayor Alderman Alderman Alderman Alderman Alderman Clerk Tax Collector Attorney Chief of Police Fire Chief Water Supt. J. I. Memory
Leland E. Smith
Millard Wright
Watt Cooley
Harold Myers
Dennis H. Redding
Charles Lassiter
Charles Lassiter
L. T. Hammord
Wade H. Harris
Worth Greeson
Jennings Curtis

Red Springs



Red Springs (Robeson County) was chartered in 1887 [Ch. 129, N. C. Pr. Laws, 1887 Session], and took its name from mineral springs whose waters were colored by red pigment.

Its real and personal property was valued in 1957 at \$1,996,065. Its tax rate for the fiscal year 1957-58 was \$1.60. According to the U. S. Census, \$58 people lived within its limits in 1960; and this number increased to 2,245 in 1950.

Mayor Commissioner Commissioner Commissioner Commissioner Commissioner Clerk Tax Collector Attorney W. S. Barham
Earle A. Watson
Hiram Grantham
L. E. Baldwin
Duncan McGoogan
Glenn E. Parler
Coit Norwood
W. D. Hines
W. D. Hines
Z. V. McMillan

Chief of Police Fire Chief Street Supt. Water Supt. Murray McNeili Murray McNeill H. A. Beacham H. A. Beacham

Robbins



Robbins (Moore County) was chartered in 1935 [Ch. 63, N. C. Pr. Laws, 1935 Session]. It was once called Mechanicsville, later Elsie, and then Hemp before becoming Robbins.

Its real and personal property was valued in 1957 at \$2,554,107. Its tax rate for the fiscal year 1957-58 was

Its real and personal property was valued in 1957 at \$2,554,107. Its tax rate for the fiscal year 1957-58 was \$1.25. According to the U. S. Census, 1,158 people lived within its limits in 1950.

Mayor
Commissioner
Commissioner
Commissioner
Commissioner
Commissioner
Commissioner
Commissioner
Commissioner
Clerk
Tax Collector
Attorney
Chief of Police
Fire Chief
Water & Sewer
Supt.

J. W. Cranford
H. L. McLaurin
C. F. Barringer, Jr.
C. B. Brooks
Mrs. Marjorie M. Turbevilie
Mrs. Marjorie M. Turbevilie
Boyette & Brogden
Roy F. Alexander
Wayland R. Kennedy
Wayland R. Kennedy

Robersonville

Robersonville (Martin County) was chartered in 1870 [Ch. 29, N. C. Pr. Laws, 1869-70 Session], and took its name from Henry D. Roberson, local landowner.

Its real and personal property was valued in 1957 at \$2,527,952. Its tax rate for the fiscal year 1957-58 was \$1.50. According to the U. S. Census, 275 people lived within its limits in 1900; and this number increased to 1,414 in 1950.

Mayor
Commissioner
Commissioner
Commissioner
Commissioner
Commissioner
Commissioner
Manager
Clerk
Tax Collector
Attorney
Chief of Police
File Chief
Street Supt.
Water & Sewer Supt.

H. S. Everett
Charles R. Gray
Dr. Walter E. Ward
Charles L. Wilson, Jr.
J. Gilbert Smith
Vance L. Roberson
James E. Gray
James E. Gray
James E. Gray
Paul D. Roberson
William T. Smith
Wiley B. Rogerson
J. S. Simpson
J. S. Simpson

Roseboro

Roseboro (Sampson County) was chartered in 1891 [Ch. 279, N. C. Pr. Laws, 1891 Session], and took its name from Colonel Charles M. Rose of Fayetteville, chief counsel of the Cape Fear and Yadkin Valley Railroad.

Its real and personal property was valued in 1957 at \$1,180,421. Its tax rate for the fiscal year 1957-58 was \$1.60. According to the U. S. Census, 63 people lived within its limits in 1900; and this number increased to 1,241 in 1950.

Mayor Commissioner Commissioner Commissioner Commissioner Commissioner Clerk Tax Collector Cnief of Police Fire Chief Street Supt. Water & Sewer Supt. Dr. A. D. Underwood
Murray H. Butler
Faison Butler
J. P. Caison
H. J. Carr
Rupert Holland
Ossie L. Butler
Ossie L. Butler
W. L. Johnson
C. A. Herring
W. L. Johnson
W. L. Johnson

Rowland

Rewland (Robeson County) was chartered in 1889 [Ch. 266, N. C. Pr. Laws, 1889 Session], and took its name from Colonel Alfred Rowland, II, a Confederate officer. It was originally called Alfordville and then Plainview.

Its real and personal property was valued in 1957 at \$1,176,003. Its tax rate for the fiscal year 1957-58 was \$2.00. According to the U. S. Census, 72 people lived within its limits in 1890; and this number increased to 1,292 in 1950.

Mayor
Commissioner
Commissioner
Commissioner
Commissioner
Commissioner
Clerk
Clerk
Clark
Clark
Cletcor
Attorney
Chief of Police
Fire Chief
Street Supt.
Water & Sewer

Commissioner
Clerk
Mrs. Virginia P. Lynch
J. W. McPhait
J. W. McPhait
J. H. Godfrey
Water & Sewer

Supt.
J. H. Godfrey

Saint Paul's

Saint Paul's (Robeson County) was chartered in 1909 [Ch. 119, N. C. Pr. Laws, 1909 Session], and took its name from the early Presbyterian church.

Its real and personal property was valued in 1957 at \$1,867,791. Its tax rate for the fiscal year 1957-58 was \$1.75. According to the U. S. Census, 1,062 people lived within its limits in 1910; and this number increased to 2,251 in 1950.

Mayor Commissioner Commissioner Commissioner Commissioner Commissioner Attorney Chef of Police Fire Chief Street Supt. Dr. L. A. Cameron
N. T. Alford
E. Z. Musselwhite
James Powers
M. L. Everett
Jesse Welsh
Dr. R. E. Hooks
John B. Regan
H. H. Epps
J. C. Dunear
Daniel Green
Daniel Green

Scotland Neck

Scotland Neck (Halifax County) was chartered in 1867 [Ch. 39, N. C. Pr. Laws, 1866-67 Session], and was named for a bend in the Roanoke River by Scottish settlers from Virginia.

Its real and personal property was valued in 1957 at \$3,315,909. Its tax rate for the fiscal year 1957-58 was \$1.50. According to the U. S. Census, 1,348 people lived within its limits in 1900; and this number increased to 2,730 in 1950.

Mayor Commissioner Commissioner Commissioner Commissioner Clerk Tax Collector Attorney Fred L. Harrison
F. G. Shearin
J. I. Walston
R. R. Blackwell, Jr.
W. T. Partin
J. A. McDowell
J. A. McDowell
Stuart Smith

Chief of Police Fire Chief Water Supt. W. C. Brown, Jr. Alton Cobb S. R. Williams

Southport

Southport (Brunswick County) was originally chartered in 1792 [Ch. 62, N. C. Laws, 1792 Session], and took its name from the fact that it was the most southerly seaport in North Carolina. It was originally named Smithville in honor of Governor Benjamin Smith (1810-11). The name was changed in 1887 to Southport [Ch. 76, N. C. Fr. Laws, 1887 Session].

Its real and personal property was valued in 1907 at \$1,484,008. Its tax rate for the fiscal year 1907-08 was \$2.00. According to the U.S. Census, 1,336 people lived within its limits in 1900; and this number increased to 1,748 in 1950.

Mayor
Algerman
Algerman
Alderman
Alderman
Alderman
Alderman
Alderman
Manager
Clerk
Tax Collector
Attorney
Chief of Police
Fire Chief
Electric & Water Supt.
Street Supt.

Roy Robinson
Crawford Kourk
Otto Hickman
Fred Spencer
Harold Aldridge
John Vereen
G. C. Kirkpathick
C. D. Pickerrell
Crawford Knark
Walter Aldridge
James C. Bowman
James F. Howard
Ormond Leggett
Joe Spencer
Hubert Livingston

Spring Hope

Spring Hope (Nash County) was chartered in 1889 [Ch. 55, N. C. Pr. Laws, 1889 Session], and took its name from the hope of earlier settlers that success would spring from their enterprise.

Its real and personal property was valued in 1957 at \$1,691,865. Its tax rate for the fiscal year 1957-58 was \$1.75. According to the U. S. Census, 248 people lived within its limits in 1890; and this number increased to 1,275 in 1950.

Mayor Commissioner Commissioner Commissioner Commissioner Clerk Tax Collector Attorney Chief of Police Fire Chief Water Supt. Jimmie Pearce S. L. Lamm W. E. Scott Dr. A. G. Insloe Ray Collie John J. Dunlap O. B. Moss J. N. Jeffries Johnnie Sykes J. N. Jeffries

Spruce Pine

Spruce Pine (Mitchell County) was chartered in 1907 [Ch. 31, N. C. Pr. Laws, 1907 Session], and took its name from a large Carolina hemlock (spruce pine) that grew near a tavern operated by Issac English.

Its real and personal property was valued in 1957 at \$2,912,149. Its tax rate for the fiscal year 1957-58 was \$2.00. According to the U. S. Census, 717 people lived within its limits in 1920; and this number increased to 2.280 in 1950.

Mayor Alderman Alderman Clerk Tax Collector Attorney Chief of Police Fire Chief Street Supt. Water Supt. Ed Boone
Claude Parker
David G. Blevins
Lewis Jarrett
Lewis Jarrett
Warren Pricharl
James F. Burleson
George Barlette
Hobart Pitman
Clifton Gibbs

Stanley



Stanley (Gaston County) was chartered in 1879 [Ch. 20, N. C. Pr. Laws, 1879 Session], and took its name from an old prospector. It was first known as Brevard Station for Robert Alexander Brevard, who donated land for the old Carolina Central Railroad in 1861. It was later called Stanley Creek where prospectors lived, [Ch. 68, N. C. Pr. Laws, 1893 Session] and in 1911 it was shortened to Stanley [Ch. 233, N. C. Pr. Laws, 1911 Session].

N. C. Pr. Laws, 1911 Session].

Its real and personal property was valued in 1957 at \$4,053,445. Its tax rate for the fiscal year 1957-58 was \$1.50. According to the U. S. Census, 441 people lived within its limits in 1900; and this number increased to 1,644 in 1950.

Alderman
Alderman
Alderman
Alderman
Alderman
Manager
Clerk
Tax Collector
Attorney
Chief of Police
Fire Chief
Water & Sewer Supt.

Robert Glenn Rhyne
ames V. Stroupe, Jr.
John H. Derr
George Derr
J. V. Lineberger
Ralph Handsel
Wm. S. Withers
Oscar F. Mason
Ralph Handsel
Ralph Handsel
Ralph Handsel

Sylva



Sylva (Jackson County) was chartered in 1889 [Ch. 139, N. C. Pr. Laws, 1889 Session], and took its name from William Sylva, a Dane employed as a carpenter by General E. R. Hampton, who erected buildings on the site.

Its real aand personal property was valued in 1957 at \$3,555,546. Its tax rate for the fiscal year 1957-58 was \$1.42. According to the U. S. Census, 281 people lived within its limits in 1900; and this number increased to 1,382 in 1950.

Mayor Alderman Alderman Alderman Alderman Manager Clerk Tax Collector Attorney Chief of Police Fire Chief Roscoe Poteet
Lawrence Reed
Grayson Cope
H. J. Landis
Andrew Wilson
Edwin Allison
W. B. Cope
W. B. Cope
W. B. Cope
Marcellus
Buchanan, III
George Evans
W. B. Cope

Tabor City

Tabor City (Columbus County) was chartered in 1905 [Ch. 40, N. C. Pr. Laws, 1905 Session], and took its name from Mount Tabor Presbyterian Church which was named for the Biblical mountain.

Its real and personal property was valued in 1957 at \$1,891,800. Its tax rate for the fiscal year 1957-58 was \$2.00. According to the U. S. Census, 418 people lived within its limits in 1910; and this number increased to 2,033 in 1950.

Mayor
Commissioner
Commissioner
Commissioner
Commissioner
Cort
Tax Collector
Attorney
Cinef of Police
Fire Chief
Public Works Dir.
Water & Sewer Dir.

Howard Harrelsor
Willard C. Wright
Phil Hughes
W. W. Woody
Kenneth Ray
Marion G. Garrell
Marion G. Garrell
D. F. McGougan, Jr.
J. R. Barker
Bruce Watts
H. D. Stevens, Jr.
H. D. Stevens, Jr.

Taylorsville

Taylorsville (Alexander County) was chartered in 1851 [Ch. 327, N. C. Pr. Laws, 1850-51 Session], and took its name from either John Louis Taylor, Chief Justice of the North Carolina Supreme Court or from President Zachary Taylor.

Its real and personal property was valued in 1957 at \$3,132,360. Its tax rate for the fiscal year 1957-58 was \$1.35. According to the U. S. Census, 413 people lived within its limits in 1900; and this number increased to 1,310 in 1950.

Mayor Commissioner Commissioner Commissioner Clerk Tax Collector Attorney Chief of Police Fire Chief Water Supt. C. K. Sherril!

Mrs. Asa Thurstor:
W. D. Cooke
Waverly Moose
Mrs. Dan Fineannon
Mrs. Dan Fineannon
J. H. Burke
Joe James
Henkle Mills
G. S. Carrigan

Troy



Troy (Montgomery County) was chartered in 1852 [Ch. 220, N. C. Pr. Laws, 1852 Session], and took its name from J. B. Troy, North Carolina legislator.

Its real and personal property was valued in 1957 at \$3,757,709. Its tax rate for the fiscal year 1957-58 was \$1.25. According to the U. S. Census, 81.25 people lived within its limits in 1900; and this number increased to 2,213 in 1950.

Mayor Commissioner Commissioner Ralph L. White J. Quincy Deaton J. I. Hickman Commissioner Commissioner Commissioner Attorney Chief of Police Fire Chief Water Supt.

J. H. Lemons Eben R. Wallace, Jr. Harry B. Lewis, Jr. Garland S. Garriss M. L. Green H. R. Hoot Wiley R. Howell

Tryon

Tryon (Polk County) was chartered in 1885 [Ch. 106, N. C. Pr. Laws, 1885 Session], and took its name from Tryon Peak, in turn named for William Tryon, Governor of North Carolina (1765-1771).

Its real and personal property was valued in 1957 at \$1,905,703. Its tax rate for the fiscal year 1957-58 was \$1.75. According to the U. S. Census, 324 people lived within its limits in 1900; and this number increased to 1,985 in 1950.

Mayor Commissioner Commissioner Manager Clerk Tax Collector Attorney Chief of Police Fire Chief Street Supt. Water Supt. R. E. Brantley
Bob Adams
Raymond McGuinn
Charles Lankford
Alex Arledge
Alex Arledge
Alex Arledge
M. R. McCown
W. B. Foster
Jack Ford
Jack Ford
E. B. Arledge

Wallace

Wallace (Duplin County) was organized in 1899 [Ch. 211, N. C. Pr. Laws, 1899 Session], and took its name from a local family.

Its real and personal property was valued in 1957 at \$5,185,102. Its tax rate for the fiscal year 1957-58 was \$1.50. According to the U. S. Census, 218 people lived within its limits in 1900; and this number increased to 1,622 in 1950.

Gommissioner Commissioner Commissioner Commissioner Commissioner Clerk Tax Collector Attorney Chief of Police Fire Chief Street Supt. Melvin G. Cording
S. W. Gowan
T. J. Baker
G. G. Walker
Roy S. Cavenaugh
W. N. Rose
J. Luther Powell
J. Luther Powell
J. Luther Powell
E. W. Whitaker
Robert F. Boone
J. W. Hilliar

Walnut Cove

Walnut Cove (Stokes County) was chartered in 1889 [Ch. 60, N. C. Pr. Laws, 1889 Session], and took its name from a grove of walnut trees.

Its real and personal property was valued in 1957 at \$1,286,093. Its tax rate for the fiscal year 1957-58 was \$1.65. According to the U. S. Census, 320 people lived within its limits in 1890; and this number increased to 1,132 in 1950.

Mayor Commissioner Commissioner Commissioner Corrk Tax Collector Attorney Chief of Police Jack D. Gentry
Ralph D. Tuttle
H. J. Fowler
Jack Tutte
Charles G. Hill
James H. Mitchel
James H. Mitchel
Alfred J. Ellington
Burke Smith
Carlton Dunlap

Warrenton

Warrenton (Warren County) was chartered in 1779 [Ch. 20, N. C. Laws,

1779 Session], and took its name from the county, in turn named for Joseph Warren killed at Bunker Hill.

Its real and personal property was valued in 1957 at \$2,332,176. Its tax rate for the fiscal year 1957-58 was \$1.15. According to the U. S. Census, 238 people lived within its limits in 1800; and this number increased to 1,242 in 1850, decreased to 836 in 1900, and increased to 1,166 in 1950.

Mayor W. A. Miles
Commissioner A. C. Blalock
Commissioner A. C. Fair
Commissioner H. W. Holt
Commissioner Walker P. Burwell
Commissioner B. G. White
Commissioner W. L. Wood
Clerk R. E. Hunter
Tax Collector R. E. Hunter
Tax Collector W. W. Taylor
Chief of Police H. H. Salmon
Fire Chief W. P. Burwell
Street Supt. H. H. Skillman
Water & Sewer Supt.

Warsaw



Warsaw (Duplin County) was chartered in 1855 [Ch. 258. N. C. Pr. Laws. 1854-55 Session,] and probably took its name from the Polish capital city.

Its real and personal property was valued in 1957 at \$3,420,910. Its tax rate for the fiscal year 1957-58 was \$1.20. According to the U. S. Census, 576 people lived within its limits in 1900; and this number increased to 1,598 in 1950.

Mayor
Commissioner
Commissioner
Commissioner
Commissioner
Commissioner
Commissioner
Clerk
Tax Collector
Attorney
Chief of Police
Fire Chief
Street Supt.
W. J. E. Strickland
D. J. Rivenbark, Jr.
Sanford Packer
U. E. Bartlett
John A. Johnson
W. J. Middleton, Jr.
Mrs. Annie T. Harmon
A. Mitchell Britt
W. E. Coombs
R. Carroll Best
Street Supt.
W. E. Coombs
W. E. Coombs

Weaverville

Weaverville (Buncombe) was chartered in 1875 [Ch. 108, N. C. Pr. Laws, 1874-75 Session], and took its name from Mentraville Weaver, who owned most of the original town site.

Its real and personal property was valued in 1957 at \$1,368,943. Its tax rate for the fiscal year 1957-58 was \$1.30. According to the U. S. Census, 216 people lived within its limits in 1890; and this number increased to 1,111 in 1950.

Mayor W. W. Shope
Commissioner Dr. L. T. Sprinkle
Commissioner F. W. Reagan
Commissioner J. R. Reagan
Commissioner T. H. Sawyer
Commissioner T. W. West
Clerk A. D. Closson
Tax Collector A. D. Closson
Attorney E. L. Loftin
Chief of Police A. B. Ken.
Fire Chief Glen West, Jr.
Street Supt. S. S. Hensley
Water & Sewer Supt. S. S. Hensley

Weldon

Weldon (Halifax County) was chartered in 1843 [Ch. 28, N. C. Pr.Laws, 1842-43 Session], and took its name from Daniel Weldon, on whose land was built the terminus of the railroad from Virginia.

Its real and personal property was valued in 1957 at \$2,873,446. Its tax rate for the fiscal year 1957-58 was \$1.83. According to the U. S. Census, 1,433 people lived within its limits in 1900; and this number increased to 2,295 in 1950.

Mayor
Commissioner
Commissioner
Commissioner
Commissioner
Commissioner
Commissioner
Clerk
Clerk
Clark
Cletcor
Attorney
Chief of Police
Fire Chief
Street Supt.
Water & Sewer Supt.

Star Nathalie V. Cole
C. R. Daniel
Floyd Whitman, Jr.
Floyd Whitman, Jr.
C. R. Morris
U. Bixby Pierce

Wendell

Wendell (Wake County) was chartered in 1903 [Ch. 316, N. C. Pr. Laws, 1903 Session], and took its name from Oliver Wendell Holmes, the American writer.

Its real and personal property was valued in 1957 at \$2,558,542. Its tax rate for the fiscal year 1957-58 was \$1.50. According to the U. S. Census, 759 people lived within its limits in 1910; and this number increased to 1,253 in 1950.

Mayor
Commissioner
Commissioner
Commissioner
Commissioner
Commissioner
Mossey E. Faison
Commissioner
Manager
Clerk
Tax Collecter
Attorney
Chief of Police
Fire Chief
Street Supt.
Willard E. Perry
Mossey E. Faison
Curtis Todd
R. R. Thompson
R. R. Thompson
Alex Wail
Dover Hinton
John Edwards
Water & Sewer Supt.
S. S. Creech

Wilkesboro

Wilkesboro (Wilkes County) was chartered in 1847 [Ch. 205, N. C. Laws, 1847 Session], and took its name from John Wilkes, English politician, Lord Mayor of London who on April 10, 1775, presented to the King a "remonstrance of the livery" with reference to coercion of the American Colonies.

Its real and personal property was valued in 1957 at \$1,894,816. Its tax rate for the fiscal year 1957-58 was \$1.50. According to the U. S. Census, 635 people lived within its limits in 1900; and this number increased to 1,370 in 1950.

Mayor
Alderman
Alderman
Alderman
Alderman
Clerk
Tax Collector
Attorney
Clinef of Police
Fire Chief
Street Supt.
Water Supt.

C. G. Bumgarner
George D. Kennedy
Joe H. Pearson
D. M. G. Edwarda
Dr. James T. Kinlaw
Mrs. DeLoss Holbrook
Mrs. DeLoss Holbrook
Kyle Hayes
Eugene Joines
Carl Bullis
Eugene Joines
Engene Joines

Windsor

Windsor (Bertie County) was originally chartered in 1766 [Ch. 26, N. C. Laws, 1766 Session], and took its name from the royal castle near London, England.

Its real and personal property was valued in 1957 at \$1,880,800. Its tax rate for the fiscal year 1957-58 was \$1.25. According to the U. S. Census, 597 people lived within its limits in 1900; and this number increased to 1,781 in 1950.

Mayor
Councilman
Counc

Zebulon



Zebulon (Wake County) was chartered in 1907 [Ch. 84, N. C. Pr. Laws, 1907 Session], and took its name from Zebulon B. Vance, Governor of North Carolina (1862-65).

Its real and personal property was valued in 1957 at \$2,170,019. Its tax rate for the fiscal year 1957-58 was \$1.85. According to the U. S. Census, 483 people lived within its limits in 1910; and this number increased to 1,378 in 1950.

Mayor T. E. Hales
Councilman G. K. Corbett
Councilman J. Raleigh Alford
Councilman P. O. Farmer
Councilman Thurman Hepler
Councilman Mrs. Elizabeth Ellette
Manager W. B. Hopkins
Clerk W. B. Hopkins
Clerk W. B. Hopkins
Attorney Ferd L. Davia
Chief of Police W. B. Hopkins
Chief Supt. W. B. Hopkins

V. Cities with Populations of Less Than 1,000

Alexander Mills

Alexander Mills (Rutherford County) was chartered in 1925 [Ch. 5, N. C. Pr. Laws, 1925 Session], and took its name from a textile plant, founded by J. F. Alexander, pioneer industrialist, philosopher and philanthropist of Rutherford County.

Its real and personal property was valued in 1957 at \$716,743. Its tax rate for the fiscal year 1957-58 was \$.15. According to the U. S. Census, 831 people lived within its limits in 1930; and this number increased to 885 in 1950.

Mayor Clerk

M. G. Allen, Jr G. B. Hollan

Ansonville

Ansonville (Anson County) was chartered in 1885 [Ch. 107, N. C. Pr. Laws, 1885 Session], and took its name from Admiral Lord George Anson, English circumnavigator who was sent to protect the Carolinas' coast from pirates and Spanish invaders between 1723 and 1735.

Its real and personal property was valued in 1957 at \$267,332. Its tax rate for the fiscal year 1957-58 was \$.80. According to the U. S. Census, 486 people lived within its limits in 1910; and this number increased to 545 in 1950.

Mayor Clerk Ray Hendley T. B. Dunlau

Arlington

Arlington (Yadkin County) was chartered in 1893 [Ch. 275, N. C. Pr. Laws, 1893 Session].

Its real and personal property was valued in 1957 at \$295,366. Its tax rate for the fiscal year 1957-58 was \$.50. According to the U. S. Census, 440 people lived within its limits in 1940; and this number increased to 525 in 1950.

Mayor Clerk Horace Vestal Kenneth Brown

Atkinson

Atkinson (Pender County) was chartered in 1909 [Ch. 125, N. C. Pr. Laws, 1909 Session], and took its name from an engineer involved in completing the Cape Fear & Yadkin Valley Railroad.

Its real and personal property was valued in 1957 at \$271,100. Its tax rate for the fiscal year 1957-58 was \$.50. According to the U. S. Census, 115 people lived within its limits in 1910; and this number increased to 294 in 1950.

Mayor Clerk Frederick Covilic F. R. Foyles

Atlantic Beach

Atlantic Beach (Carteret County) was chartered in 1937 [Ch. 433, N. C. Pub. Loc. Laws, 1937 Session], and took its name from its location on the

Atlantic coast. According to the U. S. Census 49 people lived within its limits in 1950.

Mayor

A. B. Coope: Milton G. Coyie

Aurora

Aurora (Beaufort County) was chartered in 1880 [Ch. 5, N. C. Pr. Laws, 1880 Session], and took its name from a former county newspaper, AURORA BOREALIS. It was originally a free Negro settlement called Betty Town.

Its real and personal property was valued in 1957 at \$615,445. Its tax rate for the fiscal year 1957-58 was \$1.00. According to the U. S. Census, 314 people lived within its limits in 1900; and this number increased to 525 in 1950.

Mayor Clerk W. P. Bryan Frank M. Beacham

Autryville

Autryville (Sampson County) was chartered in 1891 [Ch. 191, N. C. Pr. Laws, 1891 Session], and took its name to induce Captain James W. Autry, turpentine distiller, to subscribe \$10,000 for stock in the Cape Fear and Yadkin Valley Railroad.

Its real and personal property was valued in 1957 at \$102,400. Its tax rate for the fiscal year 1957-58 was \$.6666. According to the U. S. Census, 61 people lived within its limits in 1900; and this number increased to 151 in 1950.

Mayor

I. L. Vinsor Margaret V. Jaynes

Bailey's

Bailey's (Nash County) was chartered in 1908 [Ch. 36, N. C. Pr. Laws, 1908 Ext. Session], and took its name from Joe Bailey, an early settler.

Its real and personal property was valued in 1957 at \$951,986. Its tax rate for the fiscal year 1957-58 was \$1.50. According to the U. S. Census, 195 people lived within its limits in 1910; and this number increased to 743 in 1950.

Mayor Clerk Roland C. Glover Mrs. Belle Batts

Bakersville

Bakersville (Mitchell County) was chartered in 1870 [Ch. 116, N. C. Pr. Laws, 870 Session], and took its name from an early settler, Josiah Baker. It was first called Dayis.

Its real and personal property was valued in 1957 at \$372,903. Its tax rate for the fiscal year 1957-58 was \$1.00. According to the U. S. Census, 332 people lived within its limits in 1920; and this number increased to 428 in 1950.

Mayor

Fred G. Brummitt Mrs. Ruth B. Vinson

Banner Elk

Banner Elk (Avery County) was chartered in 1911 [Ch. 158, N. C. Pr. Laws, 1911 Session], and took its name from the Banner family, early settlers on the Elk River.

Its real and personal property was valued in 1957 at \$277,429. Its tax rate for the fiscal year 1957-58 was \$.65. According to the U. S. Census, 264 people lived within its limits in 1920; and this number increased to 462 in 1950.

Mayor Clerk Lawson Tate A. M. Kalbfleisch

Barnardsville

Barnardsville (Buncombe County) was chartered in 1959 [Ch. 841, N. C. Sess. Laws, 1959 Session].

Mayor

E. W. Cannon

Bath



Bath (Beaufort County) was orginally chartered in 1705 [Ch. 52, N. C. Laws, 1715 Session, states that Bath was incorporated by an Act of the General Assembly, passed March 8, 1705.], and took its name from the English town of Bath.

Its real and personal property was valued in 1957 at \$285,577. Its tax rate for the fiscal year 1957-58 was \$.40. According to the U. S. Census, 100 people lived within its limits in 1800; and this number increased to 381 in 1950.

Mayor

B. A. Brooks Mrs. B. A. Brooks

Battleboro

Battleboro (Nash and Edgecombe Counties) was chartered in 1872 [Ch. 99, N. C. Pr. Laws, 1871-72 Session], and took its name from James and Joseph Battle, large stockholders in the Wilmington & Raleigh Railroad.

Its real and personal property was valued in 1957 at \$556,252. Its tax rate for the fiscal year 1957-58 was \$1.00. Accoding to the U. S. Census, 229 people lived within its limits in

1900; and this number increased to 329 in 1950.

Mayor Clerk C. B. Hardee, Jr. F. H. Collin:

Bayboro

Bayboro (Pamlico County) was chartered in 1881 [Ch. 54, N. C. Pr. Laws, 1881 Session], and took its name from its location in a section where the bay tree, the Carolina magnolia, is extremely luxurious.

Its real and personal property was valued in 1957 at \$628,962. Its tax rate for the fiscal year 1957-58 was \$.50. According to the U. S. Census, 252 people lived within its limits in 1890; and this number increased to 453 in 1950.

Mayor Clerk Lawrence Harris Juanita B. Miller

Bay Shore Park

Bay Shore Park (Carteret County) was chartered in 1959 [Ch. 699, N. C. Sess. Laws, 1959 Session].

Мауог

Randolph Fravil

Beaulaville



Beaulaville (Duplin County) was chartered in 1915 [Ch. 378, N. C. Pr. Laws, 1915 Session].

Its real and personal property was valued in 1957 at \$1,271,082. Its tax rate for the fiscal year 1957-58 was \$1.15. According to the U. S. Census, 354 people lived within its limits in 1920; and this number increased to 724 in 1950.

Mayor

C. S. Muldrow H. J. Brown

Bertie

Bertie (Bertie County) was chartered Nov. 18, 1939 [by Municipal Board of Control].

Its real and personal property was value in 1957 at \$142,422. Its tax rate for the fiscal year 1957-58 was \$.50. According to the U. S. Census, 259 people lived within its limits in 1950.

Mayor Clerk L. L. Craig A. C. Mitche'l

Biltmore Forest

Biltmore Forest (Buncombe County) was chartered in 1893 [Ch. 318, N. C. Pr. Laws, 1893 Session] as

Biltmore. It was reincorporated in 1923 as Biltmore Forest [Ch. 32, N. C. Pr. Laws, 1923 Session. It took its name from the forest plantations created by Gifford Pinchot on George W. Vanderbilt's estate, and on which this residential village was established. Its real and personal property was valued in 1957 at \$5,145,817. Its tax rate for the fiscal year 1957-58 was \$1.35. According to the U. S. Census, 96 people lived within its, limits in 1930; and this number increased to 657 in 1950.

Mayor Edwin S. Hartshort Clerk J. T. Sevier

Black Creek

Black Creek (Wilson County) was chartered in 1870 [Ch. 104, N. C. Pr. Laws, 1869-70 Session]. Its real and personal property was valued in 1957 at \$209,434. Its tax rate for the fiscal year 1957-58 was \$.50. According to the U. S. Census, 191 people lived within its limits in 1890; and this number increased to 316 in 1950.

Mayor Clerk J. Y. Aycock J. D. Boyette

Bladenboro

Bladenboro (Bladen County) was organized in 1903 [Ch. 66, N. C. Pr. Laws, 1903 Session], and took its name from Martin Bladen, one of the Lord Commissioners of Trade and Plantations (1717-46). Its real and personal property was valued in 1957 at \$1, 215,551. Its tax rate for the fiscal year 1957-58 was \$2.00. According to the U. S. Census, 276 people lived within its limits in 1910; and this number increased to 796 in 1950.

Mayor Clerk C. B. Hasbrouck Pauline S. Pa't

Blowing Rock

Blowing Rock (Caldwell and Watauga Counties) was chartered in 1889 [Ch. 199, N. C. Pr. Laws, 1889 Session], and took its name from a peculiar rock formation rising above the Johns River Gorge which creates a current of air that returns to the sender a light article thrown over the void. Its real and personal property was valued in 1957 at \$4,292,119. Its tax rate for the fiscal year 1957-58 was \$1.60. According to the U. S. Census, 331 people lived within its limits in 1900; and this number increased to 661 in 1950.

Mayor Clerk R B. Hardin Nettie S. Green

Bolivia

Bolivia (Brunswick County) was chartered in 1911 [Ch. 119, N. C. Fr. Laws, 1911 Session], and took its name because of importation of fertilizer from Bolivia. According to the U. S. Census, 199 people lived within its limits in 1920; and this number has increased to 215 in 1950.

Mayor

S. H. Hilbor. H. Foster Mintz

Bolton

Bolton (Columbus County) was chartered in 1915 [Ch. 240, N. C. Pr. Laws, 1915 Session], and took its name from the Bolton Lumber Company. Its real and personal property was valued in 1957 at \$359,142. Its tax rate for the fiscal year 1957-58 was \$.50. According to the U. S. Census, 699 people lived within its limits in 1920; and this number decreased to 606 in 1950.

Mayor Clerk E. S. Thornton Miss Bertha L. Long

Boonville

Booneville (Yadkin County) was chartered in 1895 [Ch. 44, N. C. Pr. Laws, 1895 Session], and was named for Daniel Boone, who once camped on this site. Its real and personal property was valued in 1957 at \$660,000. Its tax rate for the fiscal year 1957-58 was \$.60. According to the U. S. Census, 205 people lived within its limits in 1940; and this number increased to 502 in 1950.

Mayor Cierk Harvey Smith G. V. Stinson

Bostic

Bostic (Rutherford County) was chartered in 1893 [Ch. 234, N. C. Pr. Laws, 1893 Session]. Its real and personal property was valued in 1957 at \$212,300. Its tax rate for the fiscal year 1957-58 was \$.50. According to the U. S. Census, 97 people lived within its limits in 1900; and this number increased to 227 in 1950.

Mayor Clerk J. G. Michael Sherman H. Padgett

Bridgeton

Bridgeton (Craven County) was chartered in 1907 [Ch. 208, N. C. Fr. Laws, 1907 Session], and took its name from the bridge across the Neuse River, connecting with New Bern. Its real and personal property was valued in 1957 at \$428,801. Its tax rate for the fiscal year 1957-58 was \$1.00. According to the U. S. Census, 348 people lived within its limits in 1910; and this number increased to 805 in 1950.

Mayor

J. W. Rhodes Ruby Y. Liff;

Broadway

Broadway (Lee County) was chartered in 1907 [Ch. 398, N. C. Pr. Laws. 1907 Session], and took its name from the local Broadway Lumber Company mill. Its real and personal property was valued in 1957 at \$685,274. Its tax rate for the fiscal year 1957-52 was \$.90. According to the U. S. Census, 149 people lived within its limits in 1910; and this number increased to 469 in 1950.

Mayor

Mrs. Thelma C. Sloan Eva C. Hayes

Brookford

Brookford (Catawba County) was chartered in 1907 [Ch. 230, N. C. Pr.

Laws, 1907 Session]. Its real and personal property was valued in 1957 at \$1,062,137. Its tax rate for the fiscal year 1957-58 was \$1.20. According to the U. S. Census, 725 people lived within its limits in 1910; and this number increased to 768 in 1950.

Mayor Clerk Willard H. Overcash Mrs. Katherine Y. Pope

Brunswick

Brunswick (Columbus County) was originally chartered in 1745 [Ch. 12, N. C. Laws, 1745 Session], and took its name from the Prince of Brunswick. Its real and personal property was valued in 1957 at \$91,602. Its tax rate for the fiscal year 1957-58 was \$30. According to the U. S. Census, 416 people lived within its limits in 1920; and this number decreased to 190 in 1950.

Mayor Clerk Clyde R. Williams Mrs. Hugh M. Williamson

Bunn

Bunn (Franklin County) was chartered in 1913 [Ch. 214, N. C. Pr. Laws, 1913 Session], and took its name from a local resident. Green Bunn. Its real and personal property was valued in 1957 at \$240,201. Its tax rate for the fiscal year 1957-58 was \$.80. According to the U. S. Census, 150 people lived within its limits in 1920; and this number increased to 255 in 1950.

Mayor Clerk Wilbur V. Green J. C. Murphy

Calypso

Calypso (Duplin County) was chartered in 1913 [Ch. 264, N. C. Pr. Laws, 1913 Session], and took its name from the sea nymph in the Odyssey. Its real and personal property was valued in 1957 at \$797.363. Its tax rate for the fiscal year 1957-58 was \$1.10. According to the U. S. Census. 405 people lived within its limits in 1920; and this number increased to 688 in 1950.

Mayor Clerk W. H. Hurdle Slanton Barwick

Cameron

Cameron (Moore County) was chartered in 1876 [Ch. 14, N. C. Pr. Laws, 1876-77 Session], and took its name from the Cameron family of Virginia Its real and personal property was valued in 1957 at \$275,541. Its tax rate for the fiscal year 1957-58 was \$.30. According to the U. S. Census, 236 people lived within its limits in 1890; and this number increased to 284 in 1950.

Mayor Clerk Hubert Nicken² Albert Co'e

Candor

Candor (Montgomery County) was chartered in 1891 [Ch. 189, N. C. Laws, 1891 Session], and took its name from the term given by three local merchants who visioned a "town of frankness and sincerity." Its real and personal property was valued in 1957 at \$1,216,692.

Its tax rate for the fiscal year 1957-58 was \$1.45. According to the U. S. Census, 160 people lived within its limits in 1910; and this number increased to 617 in 1950.

Mayor Clerk V. W. Burkhead Robert M. Gero

Cape Carteret

Cape Carteret (Carteret County) was chartered in 1959 [Ch. 727, N. C. Sess. Laws, 1959 Session].

Mayor

Howard C. Cobb

Castalia

Castalia (Nash County) was chartered in 1873 [Ch. 64, N. C. Pr. Laws, 1872-73 Session], and probably took its name from an early settler. According to the U. S. Census, 159 people lived within its limits in 1890; and this number increased to 421 in 1950.

Mayor Clerk R. C. Pullen Mrs. J. E. Harper

Catawba

Catawba (Catawba County) was chartered in 1893 [Ch. 274, N. C. Pr. Laws, 1893 Session], and took its name from the Catawba Indians who once inhabited the region. Its real and personal property was valued in 1957 at \$1,127.817. Its tax rate for the fiscal year 1957-58 was \$.85. According to the U. S. Census, 196 people lived within its limits in 1890; and this number increased to 506 in 1950.

Mayor Clerk R. Wayne Lowrance David A. Hunsucker

Claremont

Claremont (Catawba County) was chartered in 1893 [Ch. 11, N. C. Pr. Laws, 1893 Session], and probably took its name from Claremont Female College. Its real and personal property was valued in 1957 at \$1,071,754. Its tax rate for the fiscal year 1957-58 was \$.90. According to the U. S. Census, 160 people lived within its limits in 1900; and this number increased to 669 in 1950.

Mayor Clerk W. J. Kirkman Mrs. Rowe Morrow

Clarkton

Clarkton (Bladen County) was chartered in 1901 [Ch. 299, N. C. Pr. Laws, 1901 Session], and took its name from General Thomas Clark, prominent colonial resident. Its real and personal property was valued in 1957 at \$1,-249.169. Its tax rate for the fiscal year 1957-58 was \$1.60. According to the U. S. Census, 276 people lived within its limits in 1910; and this number increased to 589 in 1950.

Mayor Clerk Dr. Julian F. Keith, Jr Mrs. Madeline G. Clark

Cleveland

Cleveland (Rowan County) was chartered in 1883 [Ch. 71, N. C. Pr. Laws, 1883 Session] as Third Creek. Its name was changed in 1909 to Cleve-

land [Ch. 289, N. C. Pr. Laws, 1909 Session] in honor of either (a) Grover Cleveland, or (b) Colonel Benjamin Cleveland, Revolutionary leader. Its real and personal property was valued in 1957 at \$770,627. Its tax rate for the fiscal year 1957-58 was \$.80. According to the U. S. Census, 198 people lived within limits in 1900; and this number increased to 580 in 1950.

Mayor

S. Page Graham W. Preston Barber

Clyde

Clyde (Haywood County) was chartered in 1889 [Ch. 189, N. C. Pr. Laws, 1889 Session], and took its name from a member of a firm of railroad construction engineers. It was first known as Lower Pigeon. Its real and personal property was valued in 1957 at \$614,006. Its tax rate for the fiscal year 1957-58 was \$1.85. According to the U. S. Census, 90 people lived within its limits in 1890; and this number increased to 598 in 1950.

Mayor Clerk Amos Medforo Mrs. Phyllis McCracken

Colerain

Colerain (Bertie County) was chartered in 1794 [Ch. 90, N. C. Laws, 1794 Session], and took its name from the town in Londonderry County, Ireland. It was named by its founder, John Campbell. Its real and personal property was valued in 1957 at \$548,-277. Its tax rate for the fiscal year 1957-58 was \$1.35. According to the U. S. Census, 14 people lived within its limits in 1800; and this number increased to 367 in 1950.

Mayor

J. L. Parker, Jr E. L. Stokes, Jr

Columbus

Columbus (Polk County) was chartered in 1857 [Ch. 124, N. C. Pr. Laws. 1856-57 Session], and took its name from Dr. Columbus Mills, state legislator who was instrumental in the formation of the county. Its real and personal property was valued in 1957 at \$347,624. Its tax rate for the fiscal year 1957-58 was \$1.50. According to the U. S. Census, 334 people lived within its limits in 1900; and this number increased to 486 in 1950.

Mayor Clerk Paul T. Smita Mrs. Barbara S. Smith

Conetoe

Conetoe (Edgecombe County) was chartered in 1887 [Ch. 154, N. C. Pr. Laws, 1887 Session], and took its name from a tribe of Judeans. It was once called Shotsuch and later Warren's Station. Its real and personal property was valued in 1957 at \$146,295. Its tax rate for the fiscal year 1957-58 was \$.80. According to the U. S. Census 132 people lived within its limits in 1900; and this number increased to 172 in 1950.

Mayor Clerk G. H. Bennett W. W. Roberson

Conway

Conway (Northampton County) was chartered in 1913 [Ch. 161, N. C. Pr. Laws, 1913 Session], and took its name from the wife of the first president of the Seaboard Airline Railroad Co. It was known as Martin's Crossroads until 1888. Its real and personal property was valued in 1957 at \$1,246,194. Its tax rate for the fiscal year 1957-58 was \$1.35. According to the U. S. Census, 618 people lived within its limits in 1950.

Mayor Clerk F. Ennis Martin Wilson Bridgers

Cove City

Cove City (Craven County) was chartered in 1907 [Ch. 64, N. C. Pr. Laws, 1907 Session]. It was known as Core Creek until the name was changed to eliminate confusion with a Corepoint, and the word City substituted by a Mr. Rickwah who planned to establish a knitting mill there. Its real and personal property was valued in 1957 at \$234,135. Its tax rate for the fiscal year 1957-58 was \$.25. According to the U. S. Census, 308 people lived within its limits in 1910 and this number increased to 465 in 1950.

Mayor Clerk D. M. Grady Mrs. B. A. Woolard

Creedmoor

Creedmoor (Granville County) was chartered in 1905 [Ch. 398, N. C. Pr. Laws, 1905 Session]. Its real and personal property was valued in 1957 at \$1,134,958. Its tax rate for the fiscal year 1957-58 was \$1.15. According to the U. S. Census, 324 people lived within its limits in 1910; and this number increased to 852 in 1950.

Mayor Clerk I. E. Harris Katie L. Fleming

Creswell

Creswell (Washington County) was chartered in 1874 [Ch. 60, N. C. Pr. Laws, 1873-74 Session], and took its name from John A. J. Creswell, U. S. Postmaster General. Its real and personal property was valued in 1957 at \$329,417. Its tax rate for the fiscal year 1957-58 was \$1.00. According to the U. S. Census, 224 people lived within its limits in 1900; and this number increased to 425 in 1950.

Mayor Clerk C. N. Davenport, Jr. Mrs. Kitty D. Norman

Crossnore

Crossnore (Avery County) was chartered in 1925 [Ch. 86, N. C. Pr. Laws, 1925 Session], and took its name from a general store keeper, George Crossnore. According to the U. S. Census, 240 people lived within its limits in 1950.

Clerk

H. L. Moldenhaver Obie Johnson

Danbury

Danbury (Stokes County) was chartered in 1957 [Ch. 1302, N. C. Sess Laws, 1957 Session]. According to the U. S. Census, 400 people lived within its limits in 1950.

Mayor

James Joyca

Denton

Denton (Davidson County) was chartered in 1907 [Ch. 490, N. C. Pr. Laws, 1907 Session]. It was first named Finch Roads (1875) and later Sycamore. In 1885 the Post Office Department asked for suggested names and selected Denton, proposed by a former resident of Denton, Texas. Its real and personal property was valued in 1957 at \$2,139,537. Its tax rate for the fiscal year 1957-58 was \$1.25. According to the U. S. Census, 320 people lived within its limits in 1910; and this number increased to 766 in 1950.

Mayor Clerk Wesley P. Morris Allen Myers

Dillsboro

Dillsboro (Jackson County) was chartered in 1889 [Ch. 177, N. C. Pr. Laws, 1889 Session], and took its name from William Dills, member of the General Assembly (1889-91). Its real and personal property was valued in 1957 at \$241,529. Its tax rate for the fiscal year 1957-58 was \$.50. According to the U. S. Census, 279 people lived within its limits in 1900; and this number decreased to 198 in 1950.

Mayor

M. Y. Jarrett J. C. Cannon, Jr.

Dobson

Dobson (Surry County) was chartered in 1891 [Ch. 282, N. C. Pr. Laws 1891 Session], and took its name from William P. Dobson, justice of Surry County in 1776. Its real and personal property was valued in 1957 at \$1.088.736. Its tax rate for the fiscal year 1957-58 was \$1.10. According to the U. S. Census, 327 people lived within its limits in 1900; and this number increased to 609 in 1950.

Mayor

W. B. White J. Herman Coe

Dover

Dover (Craven County) was chartered in 1901 [Ch. 375, N. C. Pr. Laws, 1901 Session], and took its name from Dover, England. Its real and personal property was valued in 1957 at \$197,-699. Its tax rate for the fiscal year 1957-58 was \$.50. According to the U. S. Census, 737 people lived within its limits in 1910; and this number decreased to 638 in 1950.

Mayor

S. L. Wes: C. L. Humphrey

Drexel



Drexel (Burke County) was chartered in 1913 [Ch. 24, N. C. Pr. Laws, 1913 Session], and took its name from the only switch to a railroad siding between Hickory and Morganton on the Southern Railway, at which site the town was located. It was originally called Baker. Its real and personal property was valued in 1957 at \$3,-620,522. Its tax rate for the fiscal year 1957-58 was \$.90. According to the U. S. Census, 988 people lived within its limits in 1950.

Mayor

Charles E. (Pat) Poteat John C. Ramsey

Dublin

Dublin (Bladen County) was chartered in 1913 [Ch. 23, N. C. Pr. Laws, 1913 Ext. Session]. Its real and per sonal property was valued in 1957 at \$332,459. Its tax rate for the fiscal year 1957-58 was \$1.00. According to the U. S. Census, 99 people lived within its limits in 1920; and this number increased to 243 in 1950.

Mayor

Wade Taylor, Jr. Edith B. McIntyre

East Bend

East Bend Yadkin County) was chartered in 1887 [Ch. 144, N. C. Pt. Laws, 1887 Session], and took its name from its location near the east bend of the Yadkin River. Its real and personal property was valued in 1957 at \$326,400. Its tax rate for the fiscal year 1957-58 was \$.50. According to the U. S. Census, 444 people lived within its limits in 1900; and this number increased to 475 in 1950.

Clerk

Frank H. Pickett K. M. Matthews

East Laurinburg

East Laurinburg (Scotland County) was chartered in 1903 [Ch. 224, N. c. Pr. Laws. 1903 Session], and took its name from the McLaurin family, who were Scotland Village until 1909 when the name was changed [Ch. 221, N. C. Pr. Laws, 1909 Session]. According to the U. S. Census, 577 people lived within its limits in 1910; and this number increased to 745 in 1950.

Mayor Clerk William C. Clarke J. A. Hardwick

Elk Park

Elk Park (Avery County) was chartered in 1885 [Ch. 130, N. C. Pr. Laws. 1885 Session], and took its name from

elk that once were numerous in the vicinity. Its real and personal property was valued in 1957 at \$182,730. Its tax rate for the fiscal year 1957-58 was \$1.00. According to the U.S. Census, 498 people lived within its limits in 1900; and this number increased to 545 in 1950.

Mayor Clerk B. H. Winters Mrs. F. P. Guinn

Ellenboro

Ellenboro (Rutherford County) was chartered in 1889 [Ch. 64, N. C. Fr. Laws, 1889 Session], and took its name from Miss Ellen Robinson, daughter of the president of the Carolina Central Railroad. Its real and personal property was valued in 1957 at \$420,000. Its tax rate for the fiscal year 1957-58 was \$.50. According to the U. S. Census, 172 people lived within its linits in 1900; and this number increased to 537 in 1950.

Mayor Clerk O. R. Coffield A. B. Harrin

Ellerbe

Ellerbe (Richmond County) was chartered in 1911 [Ch. 25. N. C. Pr. Laws, 1911 Session], and took its name from a family of settlers. It was first called Adams Fair Ground. Its real and personal property was valued in 1957 at \$993,159. Its tax rate for the fiscal year 1957-58 was \$1.50. According to the U. S. Census, 473 people lived within its limits in 1920; and this number increased to 773 in 1950.

Mayor

Joe Comer W. K. Aubry

Elm City

Elm City (Wilson County) was chartered in 1873 [Ch. 17, N. C. Pr. Laws, 1873-74 Session], and took its name from elm trees in the town. Its real and personal property was valued in 1957 at \$801.502. Its tax rate for the fiscal year 1957-58 was \$1.70. According to the U. S. Census, 725 people lived within its limits in 1920; and this number increased to 839 in 1950.

Mayor

George E. Tyson Mrs. Pauline B. Harrison

Emerald Isle

Emerald Isle (Carteret County) was chartered in 1957 [Ch. 1291, N. C. Session Laws, 1957 Session], and probably took its name from the physical characteristics of the island.

Mayor

A. L. Nichols

Eureka

Eureka (Wayne County) was chartered in 1879 [Ch. 90, N. C. Pr. Laws, 1879 Session]. It was called Saul's Cross Roads until 1901. Its real and personal property was valued in 1957 at \$254,312. Its tax rate for the fiscal year 1957-58 was \$1.50. According to the U. S. Census, 123 people lived within its limits in 1900; and this number increased to 192 in 1950.

Mayor Clerk Wiley E. Sauls G. E. Yelvertor.

Everetts

Everetts (Martin County) was chartered in 1891 [Ch. 70, N. C. Pr. Laws. 1891 Session], and took its name from Simon P. Everett, who donated the railroad station site. Its real and personal property was valued in 1957 at \$234,184. Its tax rate for the fiscal year 1957-58 was \$1.00. According to the U. S. Census, 127 people lived within its limits in 1900; and this number increased to 244 in 1950.

Mayor Clerk J. W. Peel George W. Taylo

Faison

Faison (Duplin County) was chartered in 1872 [Ch. 125, N. C. Pr. Laws, 1871-72 Session], and took its name from Elias Faison, landowner and stockholder in Wilmington & Raleigh Ry. Its real and personal property was valued in 1957 at \$1,404,426. Its tax rate for the fiscal year 1957-58 was \$1.00. According to the U. S. Census, 256 people lived within its limits in 1890; and this number increased to 768 in 1950.

Mayor Clerk C. D. McCullen Mrs. Dorothy Armstrong

Faith

Faith (Rowan County) was chartered in 1903 [Ch. 363, N. C. Pr. Laws, 1903 Session], and tock its name from Faith [Quarry, a granite quarry opened by J. T. Wyatt. Its real and personal property was valued in 1957 at \$670,368. Its tax rate for the fiscal year 1957-58 was \$.55. According to the U. S. Census, 352 people lived within its limits in 1910; and this number increased to 490 in 1950.

Mayor Clerk Eugene McCombs Mrs. Carol R. Retallick

Falkland

Falkland (Pitt County) was chartered in 1887 [Ch. 109, N. C. Pr. Laws, 1887 Session], and supposedly took its name from Falkland, in Scotland, long the home of Scottish kings. Its real and personal property was valued in 1957 at \$111,960. Its tax rate for the fiscal year 1957-58 was \$1.20. According to the U. S. Census, 139 people lived within its limits in 1900; and this number increased to 174 in 1950.

Mayor Clerk Carson R. Jones Lewis S. Lawrence

Fountain

Fountain (Pitt County) was chartered in 1903 [Ch. 115, N. C. Pr. Laws, 1903 Session], and took its name from J. L. Fountain, a local resident. Its real and personal property was valued in 1957 at \$529,195. Its tax rate for the fiscal year 1957-58 was \$1.25. According to the U. S. Census, 189 people lived within its limits in 1910; and this number increased to 451 in 1950.

Mayor

J. M. Horton P. M. Cory

Four Oaks

Four Oaks (Johnston County) was chartered in 1889 [Ch. 185, N. C. Pr. Laws, 1889 Session], and took its name from four oaks growing from the stump of a tree that had been cut down in an opposum hunt. Its real and personal property was valued in 1957 at \$1,096,151. Its tax rate for the fiscal year 1957-58 was \$1.10. According to the U. S. Census, 62 people lived within its limits in 1890; and this number increased to 942 in 1950.

Mayor

R. L. Hockaday C. W. Bandy

Franklinville

Franklinville (Randolph County) was chartered in 1847 [Ch. 200, N. C Pr. Laws, 1846-47 Session], and took its name from Jesse Franklin, Governor of North Carolina (1820-21). Its real and personal property was valued in 1957 at \$1,468,972. Its tax rate for the fiscal year 1957-58 was \$.50. According to the U. S. Census, 778 people lived within its limits in 1950.

Mayor Clerk B. C. Jones H. A. Saunders

Garland

Garland (Sampson County) wachartered in 1907 [Ch. 44, N. C. Pr Laws, 1907 Session]. Its real and personal property was valued in 1957 at 546,604. Its tax rate for the fiscal year 1957-58 was \$2.00. According to the U. S. Census, 301 people lived within its limits in 1920; and this number increased to 539 in 1950.

Mayor

Milton Carter Mrs. Sarah M. Tingle

Garysburg

Garysburg (Northampton County) was chartered in 1891 [Ch. 334, N. C Pr. Laws, 1891 Session], and took its name from Rodney Gary, an early innkeeper. Its real and personal property was valued in 1957 at \$358,854. Its tax rate for the fiscal year 1957-58 was 25. According to the U. S. Census, 344 people lived within its limits in 1950.

Mayor Clerk William C. Conwell Mrs. L. I. Howell

Gatesville

Gatesville (Gates County) was chartered in 1830 [Ch. 69, N. C. Laws, 1830 Session], and took its name from General Horatio Gates, commander of the Revolutionary army forces that defeated Burgoyne at Saratoga, October 1777. Its real and personal property was valued in 1957 at \$654,105. Its tax rate for the fiscal year 1957-58 was \$.75. According to the U. S. Census, 200 people lived within its limits in 1900; and this number increased to 323 in 1950.

Mayor

Paul F. Edmond R. C. Hawkins, Jr

Gibson

Gibson (Scotland County) was chartered in 1899 [Ch. 163, N. C. Pr. Laws. 1899 Session]. Its real and personal property was valued in 1957 at \$692,-216. Its tax rate for the fiscal year 1957-58 was \$1.60. According to the U. S. Census, 264 people lived within its limits in 1920; and this number increased to 609 in 1950.

Mayor

L. T. Gibson J. M. Joye

Glen Alpine

Glen Alpine (Burke County) was chartered in 1883 [Ch. 61 N. C. Pr. Laws, 1883 Session], and took its name from its physical characteristics. It was first called Turkey Tail from an old tree roost which resembled a gobbler's tail, and then Sigmonsburg for the General Store keepers. Its real and personal property was valued in 1957 at \$854,302. Its tax rate for the fisca' year 1957-58 was \$.85. According to the U. S. Census, 252 people lived within its limits in 1890; and this number increased to 695 in 1950.

Mayor Cierk Crawford C. Melton Robert T. Pitts

Goldston

Goldston (Chatham County) was chartered in 1907 [Ch. 108, N. C. Pr. Laws, 1907 Session], and took its name from Joe W. Goldston, on whose land the town was built. Its real and personal property was valued in 1957 at \$617,379. Its tax rate for the fiscal year 1957-58 was \$.50. According to the U. S. Census, 246 people lived within its limits in 1910; and this number increased to 372 in 1950.

Mayor

F. M. Barber, Sr. A. D. Pearce

Granite Quarry

Granite Quarry (Rowan County) was chartered in 1901 [Ch. 259, N. C Pr. Laws, 1901 Session], and took its name from local quarries. It was called Woodside before 1905. Its real and personal property was valued in 1957 at \$1,702,692. Its tax rate for the fiscal year 1957-58 was \$.25. According to the U. S. Census, 363 people lived within its limits in 1910; and this number increased to 591 in 1950.

Mayor Clerk L. W. Brown Arnold A. Walton, Sr.

Grifton

Grifton (Pitt County) was chartered in 1883 [Ch. 72, N. C. Pr. Laws, 1883 Session], and took its name from the Grifton family of New York and North Carolina. It was first called Bell's Ferry. Its real and personal property was valued in 1957 at \$1,579,489. Its tax rate for the fiscal year 1957-58 was \$1.60. According to the U. S. Census, 121 people lived within its limits in 1890; and this number increased to 510 in 1950.

Mayor Clerk W. A. Gaskins Joyce Braxton

Grimesland

Grimesland (Pitt County) was chartered in 1893 [Ch. 222, N. C. Pr. Laws, 1893 Session], and took its name from the Grimes Plantation founded by Dempsie Grimes I, in 1793. Its real and personal property was valued in 1957 at \$297,173. Its tax rate for the fiscal year 1957-58 was \$.50. According to the U. S. Census, 277 people lived within its limits in 1900; and this number increased to 414 in 1950.

Mayor Clerk Leslie Elks Della M. Galloway

Grover



Grover (Cleveland County) was chartered in 1885 [Ch. 12, N. C. Pr. Laws, 1885 Session], and took its name from President Grover Cleveland. It was first called Whitaker for a nearby mountain. Its real and personal property was valued in 1957 at \$824,262 Its tax rate for the fiscal year 1957-58 was \$.50. According to the U. S. Census, 126 people lived within its limits in 1890; and this number increased to 535 in 1950.

Mayor Clerk C. F. Harry, Jr. Carley Martin

Halifax

Halifax (Halifax County) was chartered in 1757 [Ch. 5, N. C. Laws, 1757 Session], and took its name from George Montagu Dunk, Earl of Halifax (1716-71) and president of the British Board of Trade. Its real and personal property was valued in 1957 at \$622,259. Its tax rate for the fiscal year 1957-58 was \$.80. According to the U. S. Census, 382 people lived within its limits in 1800; and this number decreased to 192 in 1860, and increased to 346 in 1950.

Mayor

C. E. Shaw P. A. Harriss

Hamilton

Hamilton (Martin County) was chartered in 1804 [Ch. 45, N. C. Pr. Laws, 1804-05 Session]. The town was called Milton prior to 1804. Its real and personal property was valued in 1957 at \$337,540. Its tax rate for the fiscal year 1957-58 was \$.50. According to the U. S. Census, 781 people lived within its limits in 1890; and this number decreased to 514 in 1950.

Mayor

J. H. Harrell Alvin D. Everett

Harmony

Harmony (Iredell County) was char tered Feb. 10, 1927 [by Municipal Board of Control], and took its name from the "protracted" or "harmony meetings held for many years in the vicinity by religious organizations. Its real and personal property was valued in 1957 at \$423,973. Its tax rate for the fiscal year 1957-58 was \$.40. According to the U. S. Census, 374 people lived within its limits in 1950.

Mayor

O. A. Dearman, Sr. T. B. Wetmore

Harrellsville

Harrellsville (Hertford County) was chartered in 1883 [Ch. 138, N. C. Pr. Laws, 1883 Session], and took its name from the Harrell family, donors of the townsite. Its real and personal property was valued in 1957 at \$259,-133. Its tax rate for the fiscal year 1957-58 was \$1.00. According to the U. S. Census, 110 people lived within its limits in 1890; and this number increased to 167 in 1950.

Mayor Clerk J. C. Evans E. L. Holloman

Hassell

Hassell (Martin County) was chartered in 1903 [Ch. 96, N. C. Pr. Laws, 1903 Session], and took its name from Elder Sylvester Hassell, Primitive Baptist preacher. It was first called Sycamore Grove. According to the C. S. Census, 90 people lived within its limits in 1910; and this number increased to 137 in 1950.

Mayor

E. C. Edmondson George H. Leggett

Hayesville

Hayesville (Clay County) was chartered in 1891 [Ch. 79, N. C. Pr. Laws, 1891 Session], and took its name from George W. Hayes, member of the General Assembly who was instrumental in the formation of Clay County. Its real and personal property was valued in 1957 at \$472,341. Its tax rate for the fiscal year 1957-58 was \$1.50. According to the U. S. Census, 257 people lived within its limits in 1920; and this number increased to 356 in 1959.

Mayor Clerk James H. Walker William E. Carter

Highlands



Highlands (Macon County) was chartered in 1879 [Ch. 43, N. C. Pr.

Laws, 1879 Session], and took its name from its high elevation. Its real and personal property was valued in 1957 at \$918,206. Its tax rate for the fiscal year 1957-58 was \$2.25. According to the U. S. Census, 238 people lived within its limits in 1890; and this number increased to 515 in 1950.

Mayor Clerk Charles C. Potts Louis E. Potts

Hobgood

Hobgood (Halifax County) was chartered in 1891 [Ch. 160, N. C. Pr. Laws, 1891 Session], and took its name from the principal of the Oxford Female Academy. Its real and persona property was valued in 1957 at \$478,801. Its tax rate for the fiscal year 1957-58 was \$.35. According to the U. S. Census, 122 people lived within its limits in 1900; and this number increased to 603 in 1950.

Mayor Clerk R. G. Anthony Mrs. Helen C. Lawrence

Hoffman

Hoffman (Richmond County) was chartered in 1899 [Ch. 74, N. C. Pr. Laws, 1899 Session], and took its name from R. C. Hoffman, president of the Raleigh and Charleston and Seaboard Airline Railways. Its real and persona' property was valued in 1957 at \$240,438. Its tax rate for the fiscal year year 1957-58 was \$.20. According to the U. S. Census, 184 people lived within its limits in 1900; and this number increased to 398 in 1950.

Mayor Clerk D. M. Bryant J. B. Teal

Holly Springs

Holly Springs (Wake County) was organized in 1877 [Ch. 55, N. C. Pub. Laws, 1876-77 Session], and took its name from the holly trees growing near a spring in the vicinity. Its real and personal property was valued in 1957 at \$346,497. Its tax rate for the fiscal year 1957-58 was \$.50. According to the U. S. Census, 218 people lived within its limits in 1890; and this number increased to 406 in 1950.

Mayor

T. B. Johnson R. A. Jones

Hookerton

Hookerton (Greene County) was originally chartered in 1817 [Ch. 52. N. C. Pr. Laws, 1817 Session], and took its name from a family of settlers. Its real and personal property was valued in 1957 at \$210,817. Its tax rate for the fiscal year 1957-58 was \$1.00. According to the U. S. Census, 173 people lived within its limits in 1890; and this number increased to 253 in 1950.

Mayor

George D. Allen Mrs. Irene L. Coston

Hot Springs

Hot Springs (Madison County) was chartered in 1889 [Ch. 24, N. C. Pr. Laws, 1889 Session], and took its name from the thermal springs in the vicinity. It was first called Warm Springs. Its real and personal property was valued in 1957 at \$938,179. Its tax rate for the fiscal year 1957-58 was \$1.50. According to the U. S. Census, 695 people lived within its limits in 1890; and this number increased to 721 in 1950.

Mayor Clerk Joe R. Henderson Bill Whitten

Hudson



Hudson (Caldwell County) was chartered in 1905 [Ch. 239, N. C. Pr. Laws. 1905 Session], and took its name from David Hudson, the town's founder. Its real and personal property was valued in 1957 at \$2,443,146. Its tax rate for the fiscal year 1957-58 was \$.50. According to the U. S. Census, 411 people lived within its limits in 1910; and this number increased to 922 in 1950

Mayor Clerk Ernest M. Bear Evelyn Raby

Huntersville

Huntersville (Mecklenburg County) was chartered in 1873 [Ch. 44, N. C. Pr. Laws, 1872-73 Session], and took its name from Robert Hunter, who lived here in 1860. Its real and personal property was valued in 1957 at \$1,239,582. Its tax rate for the fiscal year 1957-58 was \$.50. According to the U. S. Census, 431 people lived within its limits in 1890; and this number increased to 916 in 1950.

Mayor

Thomas L. Ward H. E. Whitener

Indian Trail

Indian Trail (Union County) was chartered in 1907 [Ch. 322, N. C. Pr. Laws, 1907 Session]. Its real and personal property was valued in 1957 at \$166,065. Its tax rate for the fiscal year 1957-58 was \$.30. According to the U. S. Census, 154 people lived within its limits in 1910; and this number increased to 308 in 1950.

Mayor

Jackson

Jackson (Northampton County) was chartered in 1818 [Ch. 40, N. C. Pr. Laws, 1818 Session], and took its name from Andrew Jackson, after the Battle of New Orleans. It was first known as Smithville & Northampton Courthouse. Its real and personal property was valued in 1957 at \$1,105,309. Its tax rate for the fiscal year 1957-58 was \$1.50. According to the U. S. Census, 750 people lived within its limits in 1890; and this number increased to 843 in 1950.

Mayor Clerk A. A. McKellor Ruby H. Spivey

Jamestown

Jamestown (Guilford County) was chartered in 1816 [Ch. 109, N. C. Laws, 1816 Session], and took its name from James Mendenhall, an early settler. The first name was used after the Quaker fashion, to avoid ostentation. Its real and personal property was valued in 1957 at \$4,475,111. Its tax rate for the fiscal year 1957-58 was \$.55. According to the U. S. Census, 69 people lived within its limits in 1800; and this number increased to 748 in 1950.

Mayor Clerk T. C. Ragsdale S. H. Strickland

Jamesville

Jamesville (Martin County) was chartered in 1785 [Ch. 62, N. C. Laws, 1785-86 Session], and took its name from the James family. The town became Jamesville in 1854 [Ch. 278, N. C. Pr. Laws, 1854-55 Session]. Its real and personal property was valued in 1957 at \$407,461. Its tax rate for the fiscal year 1957-58 was \$1.00. According to the U. S. Census, 346 people lived within its limits in 1890; and this number increased to 529 in 1950.

Mayo: Clerk O. W. Hamiltor Muriel Holliday

Jefferson

Jefferson (Ashe County) was chartered in 1855 [Ch. 255, N. C. Pr. Laws, 1854-55 Session], and took its name from Thomas Jefferson. Its real and personal property was valued in 1957 at \$835,138. Its tax rate for the fiscal year 1957-58 was \$.40. According to the U. S. Census, 413 people lived within its limits in 1890; and this number decreased to 359 in 1950.

Mayor

Tom Corherhom L. P. Colvard

Kelford

Kelford (Bertie County) was chartered in 1893 [Ch. 27, N. C. Pr. Laws, 1893 Session], and took its name from a ford in Scotland. Its real and personal property was valued in 1957 at \$278,928. Its tax rate for the fiscal year 1957-58 was \$.50. According to the U. S. Census, 167 people lived within its limits in 1900; and this number increased to 405 in 1950.

Mayor

J. G. Hall Mrs. D. M. Humphrey

Allen Hargett

Kenansville

Kenansville (Duplin County) was chartered in 1816 [Ch. 134, N. C. Laws, 1816 Session], and took its name from Thomas Kenan, Congressman (1805-11). It was known as Grovemont and Duplin Courthouse until 1820. Its real and personal property was valued in 1957 at \$1,120,090. Its tax rate for the fiscal year 1957-58 was \$1.00. According to the U. S. Census, 674 people lived within its limits in 1950.

Mayor Clerk Lauren R. Sharve C. C. Hester

Kill Devil Hills

Kill Devil Hills (Dare County) was chartered in 1953 [Ch. 220, N. C. Sess. Laws, 1953 Session], and one story has it that it took its name from a rum made in the region so potent it would "kill the devil". Its real and personal property was valued in 1957 at \$2,577,703. Its tax rate for the fiscal year 1957-58 was \$.25. According to the U. S. Census, 735 people lived within its limits in 1950.

Mayor Clerk R. H. Cock Mrs. Love D. Register

Kittrell

Kittrell (Vance County) was chartered in 1885 [Ch. 136, N. C. Pr. Laws, 1885 Session], and took its name from George Kittrell, who gave the land for the railroad station. Its real and personal property was valued in 1957 at \$80,710. Its tax rate for the fiscal year 1957-58 was \$.50. According to the U. S. Census, 168 people lived within its limits in 1900; and this number increased to 189 in 1950.

Mayor Clerk O. E. Perkinson Stuart Woodlief

Knightdale

Knightdale (Wake County) was chartered in 1927 [Ch. 155, N. C. Pr. Laws, 1927 Session], and took its name from its founder, H. H. Knight. Its real and personal property was valued in 1957 at \$503,100. Its tax rate for the fiscal year 1957-58 was \$1.25. According to the U. S. Census, 461 people lived within its limits in 1950.

Mayor

E. F. Harper O. W. Hedrick

Kure Beach

Kure Beach (New Hanover County) was chartered in 1947 [Ch. 1248, N. C. Sess. Laws, 1947 Session], and took its name from the Kure family, who came here from Denmark. Its real and personal property was valued in 1957 at \$699,120. Its tax rate for the fiscal year 1957-58 was \$1.90. According to the U. S. Census, 228 people lived within its limits in 1950.

Mayor Clerk Stanley G. Cheek Mrs. W. O. Fickling

Lake Lure

Lake Lure (Rutherford County) was chartered in 1927 [Ch. 179, N. C. Pr. Laws, 1927 Session], and took its name from the scenic attractions of the region. Its real and personal property was valued in 1957 at \$1,098,434. Its tax rate for the fiscal year 1957-58 was \$1.45. According to the U. S. Census, 204 people lived within its limits in 1930; and this number decreased to 174 in 1950.

Mayor Clerk J. Paul Wilson Mrs. Blanche B. Liles

Lake Waccamaw

Lake Waccamaw (Columbus County) was chartered in 1911 [Ch. 282, N. C. Pr. Laws, 1911 Session], and took its name from the Lake in turn named for an Indian tribe that once inhabited the region. Its real and personal property was valued in 1957 at \$953,075. Its tax rate for the fiscal year 1957-58 was \$.70. According to the U. S. Census, 237 people lived within its limits in 1920; and this number increased to 575 in 1950.

Mayor Clerk W. Avery Thompson A. J. Williamson, Jr.

Lansing

Lansing (Ashe County) was chartered in 1928 by the Municipal Board of Control. Its real and personal property was valued in 1957 at \$279,917. Its tax rate for the fiscal year 1957-58 was \$.40.

Mayor Clerk Roey G. Hart Walter Osborne

Lasker

Lasker (Northampton County) was chartered in 1895 [Ch. 281, N. C. Pr. Laws, 1895 Session], and took its name from Hezekiah Lasker, conductor on the Seaboard Air Line Railroad. According to the U. S. Census, 121 people lived within its limits in 1900; and this number increased to 177 in 1950.

Lattimore

Lattimore (Cleveland County) was chartered in 1899 [Ch. 52, N. C. Pr. Laws, 1899 Session], and took its name from Confederate Captain Audley M Lattimore. Its real and personal property was valued in 1957 at \$383,870 Its tax rate for the fiscal year 1957-58 was \$.30. According to the U. S. Census, 108 people lived within its limits in 1900; and this number increased to 286 in 1950.

Mayor

D. B. Washburn

Laurel Park

Laurel Park (Henderson County) was chartered in 1925 [Ch. 100, N. C. Pr. Laws, 1925 Session]. Its real and personal property was valued in 1957 at \$1,659,120. Its tax rate for the fiscal year 1957-58 was \$1.30. According to the U. S. Census, 127 people lived within its limits in 1930; and this number increased to 302 in 1950.

Mayor Clerk W. R. Royall, Jr. T. H. Roberts

Lawndale

Lawndale (Cleveland County) was chartered in 1903 [Ch. 105, N. C. Pr. Laws, 1903 Session], and took its name from the spreading green lawns of Maj. H. F. Schenck, owner of mills and power company in the town. Its real and personal property was valued in 1957 at \$995,530. Its tax rate for the fiscal year 1957-58 was \$.75. According to the U. S. Census, 568 people lived within its limits in 1910; and this number increased to 964 in 1950.

Mayor

Durham Whisnant Mrs. Foy Southards

Lewiston

Lewiston (Bertie County) was chartered in 1881 [Ch. 91, N. C. Pr. Laws. 1881 Session], and took its name from an early settler. Its real and personal property was valued in 1957 at \$353,353. Its tax rate for the fiscal year 1957-58 was \$.75. According to the U. S. Census, 373 people lived within its limits in 1890; and this number decreased to 339 in 1950.

Mayor Clerk T. Lester Jones Roy L. Lowe

Lilesville

Lilesville (Anson County) was chartered in 1874 [Ch. 66, N. C. Pr. Laws, 1873-74 Session], and took its name from Nelson P. Liles, one of its earliest settlers. Its real and personal property was valued in 1957 at \$421,657. Its tax rate for the fiscal year 1957-58 was \$2.00. According to the U. S. Census, 222 people lived within its limits in 1890; and this number increased to 605 in 1950.

Mayor Clerk Rubye Hed**rick** Mrs. Juanita R. Williams

Linden '

Linden (Cumberland County) was chartered in 1913 [Ch. 398, N. C. Pr. Laws, 1913 Session], and took its name from a grove of linden trees nearby. It was first known as Cheefington and later Little River Academy until 1910 when it became Linden. Its real and personal property was valued in 195/at \$118,216. Its tax rate for the fiscal year 1957-58 was \$.10. According to the U. S. Census, 191 people lived within its limits in 1920; and this number increased to 194 in 1950.

Mayor Clerk K. C. Raynor Jesse H. Byrd, J1.

Long Beach

Long Beach (Brunswick County) was chartered in 1955 [Ch. 1067, N. C. Session Laws, 1955 Session], and took its name from its physical characteristics. Its real and personal property was valued in 1957 at \$617,271. Its tax rate for the fiscal year 1957-58 was \$1.00. According to the U. S. Census, 43 people lived within its limits in 1950.

Mayor Clerk E. M. Underwood, Jr. Dan Shannou

Lucama



Lacama (Wilson County) was chartered in 1889 [Ch. 209, N. C. Pr. Laws, 1889 Session]. Legend has it that three girls were asked by Governor Aycock to name or rather suggest a name for this town. Their names were Lucy, Carrie, and Mary. The first two letters of each name spells "LUCAMA". Its real and personal property was valued in 1957 at \$552,296. Its tax rate for the fiscal year 1957-58 was \$.50. According to the U. S. Census, 236 people lived within its limits in 1900, and this number increased to 405 in 1950.

Mayor Clerk C. R. Harn Mrs. Letha J. Watson

Lumber Bridge

Lumber Bridge (Robeson County) was chartered in 1891 [Ch. 151, N. C Pr. Laws, 1891 Session], and took its name from the wooden bridge across Little Marsh Swamp. According to the U. S. Census, 181 people lived within its limits in 1900; and this number decreased to 154 in 1950.

Mayor Clerk W. H. Schell J. N. Maxwell

McDonald

McDonald (Robeson County) was chartered in 1911 [Ch. 443, N. C. Pr. Laws, 1911 Session], and took its name from Donald MacDonald, leader of the Tory forces at the Battle of Moores Creek Bridge. Its real and personal property was valued in 1957 at \$89,580. Its tax rate for the fiscal year 1957-58 was \$.50. According to the U. S. Census, 120 people lived within its limits in 1920; and this number decreased to 78 in 1950.

Mayor Clerk Arther V. Britt Mrs. Margaret Price

Macclesfield

Macclesfield (Edgecombe County) was chartered in 1901 [Ch. 365, N. C. Pr. Laws, 1901 Session], and took its name from Macclesfield, England. Its real and personal property was valued in 1957 at \$505,675. Its tax rate for the fiscal year 1957-58 was \$1.35. According to the U. S. Census, 294 people lived within its limits in 1920; and this number increased to 370 in 1950.

Mayor Clerk D. F. Batts, Jr. Mamie F. Pittman

McFarlan

McFarlan (Anson County) was chartered in 1885 [Ch. 102, N. C. Fr Laws, 1885 Session], and took its name from Allan MacFarlan (1819-69), a native of Scotland. According to the U. S. Census, 112 people lived within its limits in 1900; and this number increased to 136 in 1950.

Mayor

G. C. Northcutt

Macon

Macon (Warren County) was chartered in 1889 [Ch. 260, N. C. Pr. Laws, 1889 Session], and took its name from Nathaniel Macon, U. S. Senator (1815-28) and president of North Carolina Constitutional Convention (1835). Its real and personal property was valued in 1957 at \$197,117. Its tax rate for the fiscal year 1957-58 was \$.50. According to the U. S. Census, 159 people lived within its limits in 1900; and this number increased to 238 in 1950.

Magnolia

Magnolia (Duplin County) was chartered in 1870 [Ch. 71, N. C. Pr. Laws, 1869-70 Session], and took its name from magnolia trees in the vicinity. It was first called Strickland's Depot until 1858, being settled by the Strickland family. Its real and personal property was valued in 1957 at \$692,863. Its tax rate for the fiscal year 1957-58 was \$1.00. According to the U. S. Census, 460 people lived within its limits in 1890; and this number increased to 585 in 1950.

Mayor

L. H. Fussel! Marjorie B. Pickett

Manteo



Manteo (Dare County) was chartered in 1899 [Ch. 66, N. C. Pr. Laws, 1899 Session], and took its name from an Indian taken to England by Amadas and Barlow in 1584. Its real and personal property was valued in 1957 at \$1,526,595. Its tax rate for the fiscal year 1957-58 was \$1.05. According to the U. S. Census, 312 people lived within its limits in 1900; and this number increased to 635 in 1950.

Mayor Clerk G. T. Westcott Juanita Parker

Marshall

Marshall (Madison County) was chartered in 1863 [Ch. 48, N. C. Pr. Laws, 1862-63 Adj. Session], and took its name from John Marshall, Chief Justice of the U.S. Supreme Court (1801-35). Its real and personal property was valued in 1957 at \$2,132,203. Its tax rate for the fiscal year 1957-58 was \$1.10. According to the U.S. Census, 203 people lived within its limits in 1890; and this number increased to 983 in 1950.

Mayor

Clarence S. Nix J. C. Dodson

Matthews

Matthews (Mecklenburg County) was chartered in 1879 [Ch. 60, N. C. Pr. Laws, 1879 Session]. Its real and personal property was valued in 1957 at \$1,179,096. Its tax rate for the fiscal year 1957-58 was \$.50. According to the U. S. Census, 335 people lived within its limits in 1890; and this number increased to 589 in 1950.

Mayor Clerk W. Alexis Hood Clyde Baucom

Maysville

Maysville (Jones County) was chartered in 1897 [Ch. 171, N. C. Pr. Laws, 1897 Session], and took its name from the Mays family, landowners in the vicinity. Its real and personal property was valued in 1957 at \$552,348. Its tax rate for the fiscal year 1957-58 was \$.70. According to the U. S. Census, 98 people lived within its limits in 1900; and this number increased to \$18 in 1950.

Mayor Clerk John R. Holdon Milan O. La Roque

Micro

Micro (Johnston Connty) was chartered in 1899 [Ch. 254, N. C. Pr. Laws, 1899 Session], and took its name from its small size. It was first called Jerome for Jerome Creech, a landowner. Its real and personal property was valued in 1957 at \$298,032. Its tax rate for the fiscal year 1957-58 was \$.80. According to the U. S. Census, 61 people lived within its limits in 1900; and this number increased to 310 in 1950.

Mayor Clerk Ira Creech Earl Thorne

Middleburg

Middleburg (Vance County) was chartered in 1880 [Ch. 3, N. C. Pr. Laws, 1880 Special Session], and took its name from the fact that it was midway between the terminais of the Raleigh and Gaston Railroad. Its real and personal property was valued in 1957 at \$84,344. Its tax rate for the fiscal year 1957-58 was \$.50. According to the U. S. Census, 104 people lived within its limits in 1920; and this number increased to 217 in 1950.

Mayor Clerk I. J. Jackson, Jr. Fannie M. Fuller

Middlesex

Middlesex (Nash County) was chartered in 1908 [Ch. 21, N. C. Pr. Laws, 1908 Ext. Session], and took its name from the English town, Middlesex. Its

real and personal property was valued in 1957 at \$451,468. Its tax rate for the fiscal year 1957-58 was \$1.00. According to the U. S. Census, 467 people lived within its limits in 1910; and this number decreased to 446 in 1950.

Mayor Clerk G. G. Fulgherm Hazel David

Milton

Milton (Caswell County) was chartered in 1796 [Ch. 48, N. C. Laws, 1796 Session], and took its name from (a) Robert Milton, Virginian, who settled on the Dan River nearby; (b) Thomas Milton, who operated a mill where planters held community meetings in the early days. Its real and personal property was valued in 1957 at \$147,057. Its tax rate for the fiscal year 1957-58 was \$.40. According to the U. S. Census, 705 people lived within its limits in 1890; and this number decreased to 317 in 1950.

Mayor Clerk M. S. Angle Lottie Tucker

Morrisville

Morrisville (Wake County) was originally chartered in 1875 [Ch. 40, N. C. Pr. Laws, 1874-75 Session], and took its name from Jerry Morris, who owned the town site. Morrisville's charter was repealed in 1933 [Ch. 190, N. C. Pr. Laws, 1933 Session], and the town was re-incorporated in 1947 [Ch. 776, N. C. Sess. Laws, 1947 Session]. Its real and personal property was valued in 1957 at \$192,681. Its tax rate for the fiscal year 1957-58 was \$.50. According to the U. S. Census, 149 people lived within its limits in 1890; and this number increased to 221 in 1950.

Mayor Clerk Johnnie H. Robertson Mrs. D. H. Ferrell

Morven

Morven (Anson County) was chartered in 1883 [Ch. 130, N. C. Pr. Laws. 1883 Session]. Its real and personal property was valued in 1957 at \$558,755. Its tax rate for the fiscal year 1957-58 was \$1.40. According to the U. S. Census, 447 people lived within its limits in 1900; and this number increased to 601 in 1950.

Mayor Clerk John S. Robinsor. J. L. Staton

Newland

Newland (Avery County) was chartered in 1913 [Ch. 275, N. C. Pr. Laws. 1913 Session], and took its name from Lieutenant Governor William C. Newland (1909-1913). It was first called Old Fields of Toe, because of its proximity to the Toe River. Its real and personal property was valued in 1957 at \$419,615. Its tax rate for the fiscal year 1957-58 was \$1.75. According to the U. S. Census, 289 people lived within its limits in 1900; and this number was increased to 425 in 1950.

Mayor

Frank M. Hoilman Ruth H. Colloway

New London



New London (Stanly County) was chartered in 1891 [Ch. 285, N. C. Pr. Laws, 1891 Session], and took its name from London, England. It is believed that the town was once called Bilesville. Its real and personal property was valued in 1957 at \$202,032. Its tax rate for the fiscal year 1957-58 was \$.50. According to the U. S. Census, 299 people lived within its limits in 1900; and this number decreased to 285 in 1950.

Mayor Clerk C. B. Casper W. P. Austin

Newport

Newport (Carteret County) was chartered in 1866 [Ch. 17, N. C. Pr. Laws, 1866 Session], and took its name from Newport, Rhode Island. It was first called Bell's Corners but when Quakers from Rhode Island came to the section they changed the name. Its real and personal property was valued in 1957 at \$838,086. Its tax rate for the fiscal year 1957-58 was \$.95. According to the U. S. Census, 218 people lived within its limits in 1890; and this number increased to 676 in 1950.

Mayor Clerk Leon A. Mann, Jr. Edith Lockey

Newton Grove

Newton Grove (Sampson County) was chartered in 1879 [Ch. 53, N. C. Pr. Laws, 1879 Session], and took its name from Sir Isaac Newton, the English scientist. Its real and personal property was valued in 1957 at \$580, 178. Its tax rate for the fiscal year 1957-58 was \$1.00. According to the U. S. Census, 63 people lived within its limits in 1890; and this number increased to 374 in 1950.

Mayor Clerk Maddrey W. Bass Warren J. Smith

Norlina

Norlina (Warren County) was chartered in 1913 [Ch. 119, N. C. Pr. Laws. 1913 Session], and took its name from a contraction of the words, North Carolina. Its real and personal property was valued in 1957 at \$1,079,220. Its tax rate for the fiscal year 1957-58

was \$1.50. According to the U. S. Census, 673 people lived within its limits in 1920; and this number increased to 874 in 1950.

Mayer Clork Graham P. Grissom Mae C. Gums

Oakboro

Oakboro (Stanly County) was chartered in 1915 [Ch. 51, N. C. Pr. Laws, 1915 Session], and its name dates from about 1905 with the establishment of a blacksmith shop near the village of Big Lick. It was once called Furr City. Its real and personal property was valued in 1957 at \$517,549. Its tax rate for the fiscal year 1957-58 was \$1.35. According to the U. S. Census, 282 people lived within its limits in 1920; and this number increased to 631 in 1950.

Mayor Clerk Bryce Whitley Helen Austin

Oak City

Oak City (Martin County) was chartered in 1891 [Ch. 100, N. C. Pr. Laws, 1891 Session], and was formerly called Goose Nest. It was incorporated in 1891 as Conoho and in 1905 changed its name to Oak City [Ch. 155, N. C. Pr. Laws, 1905 Session]. Its real and personal property was valued in 1957 at \$424,559. Its tax rate for the fiscal year 1957-58 was \$1.10. According to the U. S. Census, 115 people lived within its limits in 1900; and this number increased to 518 in 1950.

Mayor Clerk J. C. Johnson M. C. Allsbrook

Ocean Isle Beach

Ocean Isle Beach (Brunswick County) was chartered in 1959 [Ch. 887, N. C. Sess. Laws, 1959 Session].

Mayor

Odell Williamson Mrs. Willa Rae Sloane

Old Fort



Old Fort (McDowell County) was chartered originally in 1872 [Ch. 70, N. C. Pr. Laws, 1871-72 Session], and took its name from the fort built in 1757 for protection of the settlers and the friendly Catawba Indians from the Cherokee. It was called Catawba Vale until the name was changed in 1873 [Ch. 24, N. C. Pr. Laws, 1872-73 Session]. Its real and personal property was valued in 1957 at \$798,665. It. tax rate for the fiscal year 1957-58 was \$1.75. According to the U. S. Census, 249 people lived within its limits in

1890: and this number increased to 771 in 1950.

Mayer

Vann Hughes Mrs. Lorean Burnette

Oriental

Oriental (Pamlico County) was chartered in 1899 [Ch. 184, N. C. Pr. Laws, 1899 Session], and took its name from a ship wrecked off Pamlico Sound. It was selected after 13 names had been submitted to the Post Office Department. Its real and personal property was valued in 1957 at \$960,296. Its tax rate for the fiscal year 1957-58 was \$.60. According to the U. S. Census, 300 people lived within its limits in 1900; and this number increased to 590 in 1950.

Mayor Clerk Amy W. Lupton H. H. Smith

Orrum

Orrum (Robeson County) was chartered in 1903 [Ch. 128, N. C. Pr. Laws, 1903 Session]. According to the U. S. Census, 214 people lived within its limits in 1910; and this number decreased to 162 in 1950.

Mayor Clerk J. H. Lovell J. D. Teague

Pantego

Pantego (Beaufort County) was chartered in 1881 [Ch. 93, N. C. Pr. Laws, 1881 Session], and probably took its name from Pantego Creek. According to the U. S. Census, 151 people lived within its limits in 1890; and this number increased to 275 in 1950.

Mayor Clerk John L. Ratcliff Frank Thompson

Parkersburg

Parkersburg (Sampson County) was chartered in 1891 [Ch. 78, N. C. Pr. Laws, 1891 Session], and took its name from William J. Parker, who subscribed for stock in the railroad when it was built. It is possible that Parkersborough (New Hanover County), which was authorized to be established in 1798 [Ch. 72, N. C. Laws, 1798 Session], was the forerunner of Parkersburg. According to the U. S. Census, 57 people lived within its limits in 1900; and this number increased to 114 in 1950.

Parkton

Parkton (Robeson County) was chartered in 1901 [Ch. 165, N. C. Pr. Laws, 1901 Session], and some say that it took its name from a British officer in Cornwallis' army. Its real and personal property was valued in 1957 at \$466, 650. Its tax rate for the fiscal year 1957-58 was \$1.50. According to the U. S. Census, 219 people lived within its limits in 1910; and this number increased to 527 in 1950.

Mayor

L. L. McDonald Mrs. Muriel Canady

Parmele

Parmele (Martin County) was chartered in 1893 [Ch. 60, N. C. Pr. Laws 1893 Session], and took its name from a partner in the Parmele-Eccleston Lumber Company, which once operated at this site. Its real and personal property was valued in 1957 at \$228,807. Its tax rate for the fiscal year 1957-58 was \$.30. According to the U. S. Census, 336 people lived within its limits in 1900; and this number increased to 406 in 1950.

Mayor Clerk Earl R. Flemming G. C. James

Peachland

Peachland (Anson County) was chartered in 1895 [Ch. 197, N. C. Pr. Laws, 1895 Session]. Its real and personal property was valued in 1957 at \$209,587. Its tax rate for the fiscal year 1957-58 was \$.60. According to the U. S. Census. 156 people lived within its limits in 1900; and this number increased to 485 in 1950.

Mayor Clerk M. F. Cordell J. David Harris

Pikeville

Pikeville (Wayne County) was char tered in 1891 [Ch. 108, N. C. Pr. Laws, 1891 Session], and took its name from a local inn keeper, Nathan Pike. Its real and personal property was valued in 1957 at \$765,489. Its tax rate for the fiscal year 1957-58 was \$.75. According to the U. S. Census, 168 people lived within its limits in 1900; and this number increased to 464 in 1950.


Mayor Clerk Martin A. Vail Mrs. Janet F. Price

Pinebluf^e

Pinebluff (Moore County) was chartered in 1899 [Ch. 340. N. C. Pr. Laws, 1899 Session], and took its name from the long leaf pine of the region. Its real and personal property was valued in 1957 at \$656,073. Its tax rate for the fiscal year 1957-58 was \$1.80. According to the U. S. Census, 92 people lived within its limits in 1910; and this number increased to 575 in 1950.

Mayor Clerk E. H. Mills Mrs. Adelaide M. Schne!

Pine Level



Pine Level (Johnston County) was chartered in 1874 [Ch. 43, N. C. Pr. Laws, 1873-74 Session], and took its name from the pine forest and level

land of the region. Its real and personal property was valued in 1957 at \$658,452. Its tax rate for the fiscal year 1957-58 was \$1.00. According to the U. S. Census, 264 people lived within its limits in 1890; and this number increased to 602 in 1950.

Mayor Clerk Edward L. White Alvin Kornegay, Jr.

Pink Hill

Pink Hill (Lenoir County) was chartered in 1907 [Ch. 487, N. C. Pr. Laws, 1907 Session]. Its real and personal property was valued in 1957 at \$779,-950. Its tax rate for the fiscal year 1957-58 was \$1.00. According to the U. S. Census, 58 people lived within its limits in 1910; and this number increased to 386 in 1950.

Mayor Clerk Ethro D. Hill A. H. Strond

Polkton

Polkton (Anson County) was chartered in 1875 [Ch. 158, N. C. Pr. Laws, 1874-75 Session], and took its name from Bishop Leonidas L. Polk, who was also a Confederate brigadier general. Its real and personal property was valued in 1957 at \$315,772. Its tax rate for the fiscal year 1957-58 was \$.75. According to the U. S. Census, 247 people lived within its limits in 1890; and this number increased to 459 in 1950.

Mayor Clerk E. F. Billingslev Vernon S. Godwir

Pollocksville

Pollocksville (Jones Connty), was originally chartered in 1834 [Ch. 139. N. C. Pr. Laws, 1834 Session], and took its name from George Pollock, holder of a land grant in the vicinity It was first known as Trent Bridge because of its location on the Trent River. According to the U. S. Census 143 people lived within its limits in 1890; and this number increased to 420 in 1950.

Mayor Clerk J. B. Simmons W. H. Parker

Powellsville

Powellsville (Bertie County) was chartered in 1887 [Ch. 166, N. C. Pr. Laws, 1887 Session], and took its name from a local resident. Its real and personal property was valued in 1957 at \$208,827. Its tax rate for the fiscal year 1957-58 was \$.40. According to the U. S. Census, 44 people lived within its limits in 1900; and this number increased to 250 in 1950.

Mayor Clerk W. S. Tayloe E. Rawls Carter

Princeton

Princeton (Johnston County) was chartered in 1861 [Ch. 161, N. C. Pr. Laws, 1860-61 Session], and took its name from the town in New Jersey. It was first known as Boone Hill. Its real and personal property was valued in 1957 at \$707,425. Its tax rate for

the fiscal year 1957-58 was \$1.50. According to the U. S. Census, 248 people lived within its limits in 1890; and this number increased to 608 in 1956.

Mayor

S. S. Lee, Sr. Mrs. G. B. Ray

Princeville

Princeville (Edgecombe County) was chartered in 1885 [Ch. 29, N. C. Pr. Laws, 1885 Session], and took its name from Turner Prince, a local resident. It was first called Freedom Hill as a result of its being settled by slaves. Its real and personal property was valued in 1957 at \$112,029. Its tax rate for the fiscal year 1957-58 was \$.3F. According to the U. S. Census, 428 people lived within its limits in 1890; and this number increased to 919 in 1950.

Mayor Clerk W. Ray Matthewson Rosa B. Dancy

Proctorville

Proctorville (Robeson County) was chartered in 1913 [Ch. 369, N. C. Fr Laws, 1913 Session], and took its name from Edward Knox Proctor, Jr., promoter of the Raleigh and Charleston Railway. Its real and personal property was valued in 1957 at \$144,500. Its tax rate for the fiscal year 1957-58 was \$.50. According to the U. S. Census, 204 people lived within its limits in 1920; and this number increased to 232 in 1950.

Mayor Clerk W. P. Graham Romulus C. Hedgpeth

Rhodhiss

Rhedhiss (Burke and Caldwell Counties) was chartered in 1903 [Ch. 84, N. C. Pr. Laws, 1903 Session], and took its name from the Messrs. Rhodes and Hiss who established a local cotton mill in 1902. Its real and personal property was valued in 1957 at \$2,407,862. Its tax rate for the fiscal year 1957-58 was \$.3850. According to the U. S. Census, 370 people lived within its limits in 1910; and this number increased to 923 in 1950.

Mayor Clerk W. M. Childers Ben S. Pearson

Richfield

Richfield (Stanly County) was chartered in 1899 [Ch. 341, N. C. Pr. Laws 1899 Session], and took its name from the Ritchie family. According to the U. S. Census, 73 people lived within its limits in 1900; and this number increased to 237 in 1950.

Mayor Clerk David L. Maunev Clarence H. Barriev

Richlands

Richlands (Onslow County) was chartered in 1880 [Ch. 8, N. C. Pr. Laws, 1880 Special Session], and took its name from the fertile soil of the region. Its real and personal property was valued in 1957 at \$1,513,684. Its tax rate for the fiscal year 1957-58 was \$1.20. According to the U. S. Census,

198 people lived within its limits in 1890; and this number increased to 877 in 1950.

Mayor Clerk Larry B. Jones Mrs. Eva M. Grady

Rich Square

Rich Square (Northampton County) was chartered in 1869 [Ch. 111, N. C. Pr. Laws, 1868-69 Session], and took its name from corruption of Ricks Square which was so named in honor of the owner of the town site. Its real and personal property was valued in 1957 at \$3,418,647. Its tax rate for the fiscal year 1957-58 was \$1.25. According to the U. S. Census, 643 people lived within its limits in 1890; and this number increased to 971 in 1950.

Mayor Clerk J. G. Collier Grover C. Parker

Robbinsville

Robbinsville (Graham County) was chartered in 1893 [Ch. 126, N. C. Pr. Laws, 1893 Session], and took its name from the Robbins family, early settlers. Its real and personal property was valued in 1957 at \$885,245. Its tax rate for the fiscal year 1957-58 was \$1.40. According to the U. S. Census, 122 people lived within its limits in 1910; and this number increased to 515 in 1950.

Mayor Clerk J. S. Howell Eloise D. Wall

Rockwell

Rockwell (Rowan County) was chartered in 1911 [Ch. 93, N. C. Pr. Laws, 1911 Session], and took its name from a rock well nearby. Its real and personal property was valued in 1957 at \$1,959,086. Its tax rate for the fiscal year 1957-58 was \$.90. According to the U. S. Census, 453 people lived within its limits in 1920; and this number increased to 852 in 1950.

Mayor Clerk Samuel A. Troxell E. W. Poole

Rolesville

Rolesville (Wake County) was chartered in 1941 [Ch. 84, N. C. Pr. Laws, 1941 Session], and took its name from William Roles, the first settler. Its real and personal property was valued in 1957 at \$355.600. Its tax rate for the fiscal year 1957-58 was \$.50. According to the U. S. Census. 150 people lived within its limits in 1890; and this number increased to 288 in 1950.

Mayor Clerk H. E. Perry A. V. Gulley

Ronda

Ronda (Wilkes County) was chartered in 1907 [Ch. 79, N. C. Pr. Laws, 1907 Session], and took its name from the Cleveland plantation, "Roundabout," so called because of bends of the river. Its real and personal property was valued in 1957 at \$377.792. Its tax rate for the fiscal year 1957-58 was \$.75. According to the U. S. Census, 344 people lived within its lim-

its in 1930; and this number increased to 545 in 1950.

Mayor Clerk A. C. Hendrix Mrs. Richard Martin

Roper

Roper (Washington County) was chartered in 1907 [Ch. 24, N. C. Pr. Laws, 1907 Session], and took its name from the John Roper Lumber Company. It was first called Lee's Mill for Thomas Lee who operated a mill on the site. Its real and personal property was valued in 1957 at \$402,320. Its tax rate for the fiscal year 1957-58 was \$1.25. According to the U. S. Census, 819 people lived within its limits in 1910; and this number decreased to 793 in 1950.

Mayor

T. R. Spruill A. R. Phelps

Rose Hill

Rose Hill (Duplin County) was chartered in 1875 [Ch. 84, N. C. Pr. Laws, 1874-75 Sessions], and took its name from the wild roses of the region. Its real and personal property was valued in 1957 at \$1,818,963. Its tax rate for the fiscal year 1957-58 was \$.80. According to the U. S. Census, 364 people lived within its limits in 1910; and this number increased to 896 in 1950.

Mayor Clerk C. W. Surratt, Jr. C. T. Fussell, Jr.

Rosman

Rosman (Transylvania County) was originally chartered in 1901 [Ch. 172, N. C. Pr. Laws, 1901 Session], and was named by an industrialist, J. S. Silverstern, who formed the word from the names of two associates, Rosenthal and Osmansky. It has been known at various times as Toxaway, Estator, and Rosman. Its real and personal property was valued in 1957 at \$265, 213. Its tax rate for the fiscal year 1957-58 was \$.90. According to the U. S. Census, 145 people lived within its limits in 1910; and this number increased to 535 in 1950.

Mayor Clerk A. M. White Mrs. B. E. White

Roxobel

Roxobel (Bertie County) was chartered in 1895 [Ch. 238, N. C. Pr. Laws, 1895 Session]. Its real and personal property was valued in 1957 at \$250,000. Its tax rate for the fiscal year 1957-58 was \$.40. According to the U. S. Census, 330 people lived within its limits in 1920; and this number increased to 394 in 1950.

Ruth

Ruth (Rutherford County) was chartered in 1893 [Ch. 55, N. C. Pr. Laws, 1895 Session], and took its name from the first four letters of the name of the county. It was known before 1906 as Hampton, which was named for S. D. Hampton, its first mayor. Its real and personal property was valued in

1957 at \$172,904. Its tax rate for the fiscal year 1957-58 was \$.65. According to the U. S. Census, 175 people lived within its limits in 1920; and this number increased to 324 in 1950.

Mayor Clerk David H. Briscoe J. G. Haynes

Salemburg

Salemburg (Sampson County) was chartered in 1905 [Ch. 129, N. C. Pr. Laws, 1905 Session], and was just named by Rev. Isham Royal as Salem, a biblical word meaning peace. It changed to its present name to avoid confusion with the town of Salem, now a part of Winston-Salem. Its real and personal property was valued in 1957 at \$426,126. Its tax rate for the fiscal year 1957-58 was \$.66. According to the U. S. Census, 215 people lived within its limits in 1920; and this number increased to 435 in 1950.

Mayor Clerk J. V. Boggett John A. Tew, Jr

Saluda

Saluda (Polk County) was chartered in 1881 [Ch. 5, N. C. Pr. Laws, 1881 Session], and took its name from the Indian word "salutah", meaning river of corn. Its real and personal property was valued in 1957 at \$526,185. Its tax rate for the fiscal year 1957-58 was \$2.00. According to the U. S. Census, 211 people lived within its limits in 1900; and this number increased to 547 in 1950.

Mayor Clerk John T. Coates Lucile G. Robertson

Saratoga

Saratoga (Wilson County) was chartered in 1874 [Ch. 81, N. C. Pr. Laws, 1873-74 Session]. Its real and personal property was valued in 1957 at \$311,-250. Its tax rate for the fiscal year 1957-58 was \$1.50. According to the U. S. Census, 102 people lived within its limits in 1890; and this number increased to 366 in 1950.

Mayor Clerk James V. Sawrey

Seaboard

Seaboard (Northampton County) was chartered in 1877 [Ch. 208, N. C. Pr. Laws, 1876-77 Session], and took its name from the Seaboard Airline Railroad. It was originally called Concord. Its real and personal property was valued in 1957 at \$836,243. Its tax rate for the fiscal year 1957-58 was \$1.25. According to the U. S. Census, 201 people lived within its limits 1a 1890; and this number increased to 745 in 1950.

Mayor

Henry Russell Harris, Jr. L. S. Ford, Jr.

Seagrove

Seagrove (Randolph County) was chartered in 1913 [Ch. 270, N. C. Pr. Laws, 1913 Session], and took its name from Edward Seagrove, a railroad official. Its real and personal property was valued in 1957 at \$436,832. Its tax rate for the fiscal year 1957-58 was \$.40. According to the U. S. Census, 189 people lived within its limits in 1920; and this number increased to 319 in 1950.

Mayor Clerk Ray Hogan O. W. Parks

Seven Springs

Seven Springs (Wayne County) was chartered in 1881 [Ch. 44, N. C. Pr Laws, 1881 Session], and took its name from the seven mineral springs in the region. It was first called White Hall. Its real and personal property was valued in 1957 at \$230,505. Its tax rate for the fiscal year 1957-58 was \$.50. According to the U. S. Census, 197 people lived within its limits in 1950.

Mayor Clerk Horace L. Shivar David R. Shivar

Severn

Severn (Northampton County) was chartered in 1919 [Ch. 39, N. C. Pr. Laws, 1919 Session], and took its name from Severn Ayers, a stockholder in the Seaboard Airline Railroad. It was first called Meherrin for an Indian tribe which once had a town on Menerin River nearby. Its real and personal property was valued in 1957 at \$515,404. Its tax rate for the fiscal year 1957-58 was \$1.00. According to the U. S. Census, 284 people lived within its limits in 1920; and this number increased to 340 in 1950.

Mayor Clerk R. D. Johnson Stuart M. Martin

Shallotte

Shallotte (Brunswick County) was chartered in 1899 [Ch. 339, N. C. Pr. Laws, 1899 Session], and took its name from Shalot Inlet mentioned in Colonial Records, 1761, which may have been named for the shallot, an onion like plant growing in the vicinity. Its real and personal property was valued in 1957 at \$504.581. Its tax rate for the fiscal year 1957-58 was \$.75. According to the U. S. Census, 149 people lived within its limits in 1900; and this number increased to 493 in 1950

Mayor Clerk Roney White Cheers Henry Carter

Sharpsburg

Sharpsburg (Edgecombe, Nash and Wilson Counties) was chartered in 1883 [Ch. 62, N. C. Pr. Laws, 1885 Session], and took its name from John L. Sharp, a state representative. Its real and personal property was valued in 1957 at \$359,703. Its tax rate for the fiscal year 1957-58 was \$1,00. According to the U. S. Census, 121 people lived within its limits in 1910: and this number increased to 415 in 1950.

Mayor

W. O. Batchelor Mrs. Estelle Esson

Sims

Sims (Wilson County) was chartered in 1913 [Ch. 293, N. C. Pr. Laws, 1913 Session]. Its real and personal property was valued in 1957 at \$136,-865. Its tax rate for the fiscal year 1957-58 was \$.50. According to the U. S. Census, 122 people lived within its limits in 1930; and this number increased to 207 in 1950.

Mayor Clerk C. S. Nichols A. J. Nichols

Snow Hill

Snow Hill (Greene County) was chartered in 1811 [Ch. 69, N. C. Pr. Laws, 1811-12 Session], and took its name from a nearby hill covered with white sand. Its real and personal property was valued in 1957 at \$1,437,046. Its tax rate for the fiscal year 1957-58 was \$1.65. According to the U. S. Census, 283 people lived within its limits in 1890; and this number increased to 946 in 1950.

Mayor Clerk Melvin Oliver Ray B. Rayford

Sparta

Sparta (Alleghany County) was chartered in 1879 [Ch. 22, N. C. Pr Laws, 1879 Session], and took its name from the ancient city of Greece. Its real and personal property was valued in 1957 at \$700,403. Its tax rate for the fiscal year 1957-58 was \$.90. According to the U. S. Census, 95 people lived within its limits in 1890; and this number increased to 820 in 1950.

Mayor Clerk G. Glenn Nichols Ethel M. Fender

Speed

Speed (Edgecombe Connty) was chartered in 1901 [Ch. 319, N. C. Pr. Laws, 1901 Session]. Its real and personal property was valued in 1957 at \$212,851. Its tax rate for the fiscal year 1957-58 was \$.60. According to the U. S. Census, 95 people lived within its limits in 1930; and this number increased to 103 in 1950.

Mayor Clerk J. K. Turner Mrs. Pattie Godwin

Spring Lake

Spring Lake (Cumberland County) was chartered in 1951 [Ch. 670, N. C. Sess. Laws, 1951 Session]. Its rea' and personal property was valued in 1957 at \$1,625,144. Its tax rate for the fiscal year 1957-58 was \$1.15.

Mayor Clerk Grady Howard Mrs. Frances Bell

Staley

Staley (Randolph County) was chartered in 1901 [Ch. 386, N. C. Pr. Laws, 1901 Session], and took its name from the pioneer Staley family or from Colonel John W. Staley, a Confederate officer. Its real and personal property was valued in 1957 at \$264,279. Its tax rate for the fiscal year 1957-58 was \$.25. According to the U. S. Census,

157 people lived within its limits in 1920; and this number increased to 236 in 1950.

Mayor Clerk Stamey E. Denton Mrs. Mary W. Siler

Stanfield

Stanfield (Stanly County) was chartered in 1955 [Ch. 1210, N. C. Sess. Laws, 1955 Session]. Its real and personal property was valued in 1957 at \$356,254. Its tax rate for the fiscal year 1957-58 was \$.50. According to the U. S. Census, 528 people lived within its limits in 1950.

Mayor Clerk Wade H. Love Brooks Jerome

Stantonsburg

Stantonsburg (Wilson County) was chartered in 1835 [Ch. 133, N. C. Pr Laws, 1835 Session]. Its real and personal property was valued in 1957 at \$838,621. Its tax rate for the fiscal year 1957-58 was \$1.00. According to the U. S. Census, 204 people lived within its limits in 1910; and this number increased to 627 in 1950.

Mayor Clerk L. F. Hales Mrs. Pauline C. Batts

Star

Star (Montgomery County) was chartered in 1897 [Ch. 50, N. C. Pr. Laws, 1897 Session], and was named by Angus Leach, a merchant, who predicted that the place would become a star-town of upper Montgomery County. Its real and personal property was valued in 1957 at \$1.156,440. Its tax rate for the fiscal year 1957-58 was \$1.25. According to the U. S. Census 211 people lived within its limits in 1900; and this number increased to 677 in 1950.

Mayor

O. T. Stuart Mrs. Ruby M. Hanlon

Stedman

Stedman (Cumberland County) was chartered in 1913 [Ch. 67, N. C. Pr. Laws, 1913 Session], and took its name from Major Charles M. Stedman of Greensboro, a Congressman. Its real and personal property was valued in 1957 at \$395,486. Its tax rate for the fiscal year 1957-58 was \$.30. According to the U. S. Census. 121 people lived within its limits in 1920; and this number increased to 424 in 1956.

Mayor Clerk B. C. Blake Mrs. Thomas McDonald

Stem

Stem (Granville County) was chartered in 1911 [Ch. 183, N. C. Pr. Law, 1911 Session], and probably took its name from Thad Stem, a poet from Granville County. Its real and personal property was valued in 1957 at \$315,-789. Its tax rate for the fiscal year 1957-58 was \$.25. According to the U. S. Census, 245 people lived within its limits in 1920; and this number decreased to 217 in 1950.

Mayor Clerk L. D. Franklin George H. Gooch

Stokes

Stokes (Pitt County) was chartered in 1903 [Ch. 58, N. C. Pr. Laws, 1903 Session], and took its name from William Stokes, a local land owner. According to the U. S. Census, 79 people lived within its limits in 1910; and this number increased to 217 in 1950.

Stoneville

Stoneville (Rockingham County) was chartered in 1877 [Ch. 183, N. C. Pub. Laws, 1876-77 Session], and took its name from Pinckney M. and Francis J. Stone, who operated a store here. Its real and personal property was valued in 1957 at \$2,376,946. Its tax rate for the fiscal year 1957-58 was \$.60. According to the U. S. Census, 115 people lived within its limits in 1890; and this number increased to 786 in 1950.

Mayor Clerk Robert B. Stone Mrs. Gertrude G. Joyce

Stovall



Stovall (Granville County) was chartered in 1883 [Ch. 134, N. C. Pr. Laws, 1883 Session], and took its name from John W. Stovall, who gave the site for the railroad station. It was first called Sassafras Fork because of a large sassafras tree on the crossroads. Its real and personal property was valued in 1957 at \$378,839. Its tax rate for the fiscal year 1957-58 was \$.60. According to the U. S. Census, 305 people lived within its limits in 1910; and this number increased to 410 in 1950.

Mayor

G. E. Crutcher J. B. Pittard

Surf City

Surf City (Pender) was chartered in 1949 [Ch. 512, N. C. Pr. Laws, 1949 Session] and was named probably because of its proximity to the Ocean.

Mayor

R. T. Batts Charles L. Gaskins

Swansboro

Swansboro (Onslow County) was chartered in 1816 [Ch. 132, N. C. Laws. 1816 Session], and took its name from the wild swans in the vicinity. Its real and personal property was valued in 1957 at \$1,045,045. Its tax rate for the fiscal year 1957-58 was \$1.00 According to the U. S. Census, 149 people lived within its limits in 1800; and this number increased to 559 in 1950.

Mayor

Mrs. Frances E. Woolerton

Teachev

Teachey (Duplin County) was chartered in 1874 [Ch. 45, N. C. Pr. Laws, 1873-74 Session]. Its real and personal property was valued in 1957 at \$243,066. Its tax rate for the fiscal year 1957-58 was \$.50. According to the U. S. Census, 154 people lived within its limits in 1910; and this number increased to 226 in 1950.

Mayor

Jack C. Stuart Mrs. Charles H. Hearn

Trenton



Trenton (Jones County) was chartered in 1784 [Ch. 43, N. C. Laws, 1784 Session], and took its name from the town and battle site in New Jersey, Its real and personal property was valued in 1957 at \$450,416. Its tax rate for the fiscal year 1957-58 was \$.80. According to the U. S. Census, 207 people lived within its limits in 1890; and this number increased to 469 in 1950.

Mayor Clerk M. E. Henis Lois Brock

Trent Woods

Trent Woods (Craven County) was chartered in 1959 [Ch. 718, N. C. Sess. Laws, 1959 Session].

Mayor

George R. Scott

Troutman

Troutman (Iredell County) was chartered in 1905 [Ch. 44, N. C. Pr. Laws, 1905 Session], and took its name from Mrs. Annie Troutman and her sons, Sydney and Jacob, who settled here and opened a wagon shop. Its real and personal property was valued in 1957 at \$959,579. Its tax rate for the fiscal year 1957-58 was \$1.00. According to the U. S. Census, 230 people lived within its limits in 1910; and this number increased to 613 in 1950.

Mayor

J. U. Massey J. P. Sherrill

Turkey

Turkey (Sampson County) was chartered in 1913 [Ch. 82, N. C. Pr. Laws, 1913 Session], and took its name from the abundance of wild turkeys in the area. Its real and personal property was valued in 1957 at \$136,754. Its tax rate for the fiscal year 1957-58 was \$.50. According to the U. S. Census, 146 people lived within its limits in 1920; and this number increased to 223 in 1950.

Mayor Clerk J. E. Wright Lena H. Wright

Vanceboro

Vanceboro (Craven County) was originally chartered in 1877 [Ch. 114, N. C. Pr. Laws, 1876-77 Session], and took its name from Zebulan B. Vance, Governor of North Carolina (1862-65, 1877-79) after he delivered a campaign speech here. It was first called Swift Creek. Its real and personal property was valued in 1957 at \$691,334. Its tax rate for the fiscal year 1957-58 was \$1.25. According to the U. S. Census, 291 people lived within its limits in 1900; and this number increased to 753 in 1950.

Mayor Clerk Jather McLawhorn A. F. Whitley

Vandermere

Vandermere (Pamlico County) was chartered in 1871-74 [Ch. 132, N. C. Pr. Laws, 1873-74 Session]. Its real and personal property was valued in 1957 at \$395,229. Its tax rate for the fiscal year 1957-58 was \$.40. According to the U. S. Census, 90 people lived within its limits in 1890; and this number increased to 475 in 1950.

Mayor Clerk E. H. Holton Ivy W. Morris

Vass

Vass (Moore County) was chartered in 1907 [Ch. 407, N. C. Pr. Laws, 1907 Session], and took its name from Wliliam Worrell Vass, Treasurer of the Raleigh and Gaston Railroad from 1845-1890. Its real and personal property was valued in 1957 at \$823,364. Its tax rate for the fiscal year 1957-58 was \$1.75. According to the U. S. Census, 273 people lived within its limits in 1910; and this number increased to 757 in 1950.

Mayor Clerk A. G. Edwards Mrs. Irene F. Mullinix

Waco

Waco (Cleveland County) was chartered in 1887 [Ch. 22, N. C. Pr. Laws, 1887 Session], and was named by George W. Hendrick for Waco, Texas. Its real and personal property was valued in 1957 at \$187,232. Its tax rate for the fiscal year 1957-58 was \$.15. According to the U. S. Census, 105 people lived within its limits in 1890; and this number increased to 310 in 1950.

Mayor

M. C. Whitworth Walter H. Sellers

Wagram

Wagram (Scotland County) was chartered in 1911 [Ch. 161, N. C. Pr. Laws, 1911 Session], and reputedly took its name from a town in lower Austria where a battle was fought in the Napoleonic Wars (1809). Its real and personal property was valued in 1957 at \$368,176. Its tax rate for the fiscal year 1957-58 was \$1.30. According to the U. S. Census, 174 people lived within its limits in 1920; and this number increased to 397 in 1950.

Mayor John A. McKay, II Clerk A. E. Shaw, III

Walstonburg

Walstonburg (Greene County) was chartered in 1908 [Ch. 34, N. C. Pr. Laws, 1908 Ext. Session]. Its real and personal property was valued in 1957 at \$289,327. Its tax rate for the fiscal year 1957-58 was \$.75. According to the U. S. Census, 127 people lived within its limits in 1910; and this number increased to 177 in 1950.

Mayor

H. L. Shackelford Isaac J. Rouse

Washington Park

Washington Park (Beaufort County) was chartered August 28, 1923 [by Municipal Board of Control]. Its real and personal propety was valued in 1957 at \$930,284. Its tax rate for the fiscal year 1957-58 was \$1.00 According to the U. S. Census, 421 people lived within its limits in 1950.

Mayor Clerk W. Z. Kennedy R. A. Dunston

Waxhaw

Waxhaw (Union County) was chartered in 1889 [Ch. 119, N. C. Pr. Laws, 1889 Session], and took its name from the Waxhaw settlements (N. C. and S. C.) made by Scotch-Irish and Germans in 1740. The name Waxhaw comes from the Waxhaw Indians who once claimed the land between Rocky and Catawba Rivers. Its real and personal property was valued in 1957 at \$530,-084. Its tax rate for the fiscal year 1957-58 was \$160. According to the U. S. Census, 752 people lived within its limits in 1900; and this number increased to 818 in 1950.

Mayor Clerk Collins D. Thompson Mrs. Martha M. Steele

West Jefferson

West Jefferson (Ashe County) was chartered in 1915 [Ch. 36, N. C. Pr. Laws, 1915 Session], and took its name from Thomas Jefferson. Its real and personal property was valued in 1957 at \$3,358,718. Its tax rate for the fiscal year 1957-58 was \$1.00. According to the U. S. Census, 462 people lived within its limits in 1920; and this number increased to 871 in 1950.

Mayor Clerk Carl B. Graybeal Harold Stringer

Whitakers

Whitakers (Edgecombe and Nash Counties) was chartered in 1872 [Ch. 44, N. C. Pr. Laws, 1871-72 Session], and took its name from Richard and Elizabeth Carey Whitaker, first settlers. Its real and personal property was valued in 1957 at \$1,001,392. Its tax rate for the fiscal year 1957-58 was \$1.50. According to the U. S. Census, 388 people lived within its limits in 1900; and this number increased to 962 in 1950.

Mayor

R. S. Cutchin W. F. Overman

White Lake

White Lake (Bladen County) was chartered in 1951 [Ch. 511, N. C. Sess. Laws, 1951 Session]. It was originally chartered in 1922 [Ch. 206, N. C. Pr. Laws, 1923 Session] and this charter was repealed in 1925 [Ch. 151, N. C. Pr. Laws, 1925 Session]. Its real and personal property was valued in 1957 at \$860,251. Its tax rate for the fiscal year 1957-58 was \$1.25.

Mayor

J. Jack Womble Mrs. Sara Ann Hester

Winfall

Winfall (Perquimans County) was chartered in 1887 [Ch. 145, N. C. Pr. Laws, 1887 Session], and took its name from a church blown from its foundation by a high wind. Its real and personal property was valued in 1957 at \$204,526. Its tax rate for the fiscal year 1957-58 was \$.30. According to the U. S. Census, 222 people lived within its limits in 1900; and this number increased to 421 in 1950.

Mayor Clerk Elijah White J. H. Jordan

Wingate

Wingate (Union County) was chartered in 1901 [Ch. 55, N. C. Pr. Laws, 1901 Session]. Its real and personal property was valued in 1957 at \$515,-211. Its tax rate for the fiscal year 1957-58 was \$1.20. According to the U. S. Census, 353 people lived within its limits in 1910; and this number increased to 793 in 1950.

Mayor

F. Bernard Helms Sam A. Love

Winterville

Winterville (Pitt County) was chartered in 1897 [Ch. 95, N. C. Pr. Laws, 1897 Session], and took its name from a local family. Its real and personal property was valued in 1957 at \$881,428. Its tax rate for the fiscal year 1957-58 was \$1.50. According to the U. S. Census, 243 people lived within its limits in 1900; and this number increased to 870 in 1950.

Mayor Clerk Burney L. Tucker T. E. Cannon

Winton

Winton (Herford County) was chartered in 1766 [Ch. 12, N. C. Laws, 1766 Session], and took its name from the De Winton family of England. Its real and personal property was valued in 1957 at \$606,466. Its tax rate for the fiscal year 1957-58 was \$1.00. According to the U. S. Census, 419 people lived within its limits in 1890; and this number increased to 834 in 1950.

Mayor Clerk John R. Jordan P. S. Jordan

Woodland

Woodland (Northampton County) was chartered in 1883 [Ch. 136, N. C. Pr. Laws, 1883 Session], and took its name

from the physical characteristics of the region. Its real and personal property was valued in 1957 at \$754,345. Its tax rate for the tiscal year 1957-58 was \$1.50. According to the U. S. Census, 247 people lived within its limits in 1890; and this number increased to 590 in 1950.

Mayor Clerk Dr. John H. Stanley Mrs. Mary Ruth Outland

Woodville

Woodville (Bertie County) was chartered in 1911 [Ch. 27, N. C. Pr. Laws, 1911 Session], and took its name from Richard Wood, an early Quaker settler. It was first known as Little River. Its real and personal property was valued in 1957 at \$250,680. Its tax rate for the fiscal year 1957-58 was \$.20. According to the U. S. Census, 381 people lived within its limits in 1920; and this number increased to 387 in 1950.

Mayor Clerk Charles B. Griffin, Jr J. M. Burden

Wrightsville Beach

Wrightsville Beach (New Hanover County) was chartered in 1899 [Ch. 305, N. C. Pr. Laws, 1899 Session], and took its name from Wrightsville Sound, in turn named for Judge Joshua Wright, who owned an estate bordering the sound. Its real an personal property was valued in 1957 at \$2,427,080. Its tax rate for the fiscal year 1957-58 was

\$2.00. According to the U. S. Census, 22 people lived within its limits in 1900; and this number increased to 711 in 1950.



Mayor Clerk J. C. Thompson R. L. Benson

Yadkinville



Yadkinville (Yadkin County) was chartered in 1857 [Ch. 105, N. C. Pr. Laws, 1857 Session], and took its name

from the Indian word "Yeatkin," a challenge to a fight, which the Indians chanted across the river to the settlers. The town was first called Wilson. Its real and personal property was valued in 1957 at \$1,171,264. Its tax rate for the fiscal year 1957-58 was \$.70. According to the U. S. Census, 175 people lived within its limits in 1890; and this number increased to 820 in 1950.

Mayor Clerk F. D. B. Harding Mrs. Audrey H. Gough

Yaupon Beach

Yaupon Beach (Brunswick County) was chartered in 1955 [Ch. 624, N. C. Sess. Laws. 1955 Session], and took its name from the Yaupon, a species of holly, which grows in the area. According to the U. S. Census, 29 people lived within its limits in 1950.

Mayor

Clinton E. Bellamy Lorraine H. Bellamy


Youngsville

Yonngsville (Franklin County) was chartered in 1875 [Ch. 111, N. C. Pr. Laws, 1874-75 Session], and took its name from John Young, doner of the land for the town site. It was first called Pacific. Its real and personal property was valued in 1957 at \$490,344. Its tax rate for the fiscal year 1957-58 was \$1.90. According to the U. S. Census, 265 people lived within its limits in 1890; and this number increased to 619 in 1950.

Mayor Clerk A. E. Hali W. R. Evans

Credits: The cover photograph and the one at top of page six are from the *Asheville Citizen-Times*. Other photographs on pages 6-10 are by Robert E. Stipe. Photograph on inside front cover is by Tom Norris. Maps on pages 1-3 are by Charles Nakamura. Layout by Joyce Kachergis.

Smoking more now...but enjoying it less?



The best tobacco makes the best smoke