

STEVE BAKER HAS NEVER FOUND ANY OFFICIAL RECORDS, BUT HE TELLS THE STORY THE WAY IT WAS TOLD TO HIM.

IN THE LATE 1870s, when Frederick Law Olmsted was laying out the landscape for the Western North Carolina Insane Asylum, he asked every county in the state to send a locally significant tree species to plant on the grounds so that patients and visitors could experience the breadth of North Carolina's arboreal patrimony. At the time there were around 90 counties in North Carolina. They count sinkness magnetics extelled and herelooks. sent ginkgoes, magnolias, catalpas, and hemlocks. A handful sent pin oaks, which were planted carefully around the grounds.

"And they are monsters," Baker says. "Still thriving."

Baker grew up a few miles from what was later renamed Broughton Hospital, in Morganton, North
Carolina. His father worked there in maintenance his whole life, and Baker himself was a psychiatric in Morganton.

Broughton Hospital, originally the Western North Carolina Insane Asylum, was designed to give patients access to manicured grounds and daily exercise.

OPPOSITE

North Carolina has commissioned a plan to develop 800 acres surrounding a historic



The hospital's original Kirkbride Plan building was designed to complement the Dorothea Dix Hospital in Raleigh.

BELOW

Patients worked in on-site farms to arow their own food.

aide at the hospital before he joined the Air Force as a medic. He ran a cell phone store in town for 20 years and then returned to the hospital, training new employees there for another decade before retiring eight years ago. When he gives tours of the old hospital, where patients were treated until 2019, Baker makes sure visitors see the original chapel with its cathedral ceilings—the work of "craftsmen,"

how mental health treatment has changed. And he tells the story about Olmsted designing the Biltmore in Asheville, an hour west.

says as much about where it came from, and the consultants and provide design services for a new



unlike the new facility nearby. He talks about people who have kept it alive, as anything you could find in an archive.

hospital grounds, a precursor to his work at the In 2014, the North Carolina General Assembly commissioned a study of potential reuses for the historic hospital property, which was scheduled It doesn't quite add up. There are no records indicating that Olmsted or his firm ever worked in opened. The state hired the Development Fi-Morganton, and his name doesn't appear in the nance Initiative (DFI)—a program of the Unihospital complex's nomination to the National Reg-versity of North Carolina at Chapel Hill's School ister of Historic Places, where it was listed in 1987. of Government that helps local governments But the story has seeped into the local lore, and with planning and development challenges—to people repeat it with a kind of provisional pride, al- complete the study. DFI in turn hired Stewart, ways attributing it to someone else. The landscape the North Carolina-based engineering, planning, has qualities that are plausibly Olmstedian, which and landscape architecture firm, to lead a team of

ASHEVILLE BLUE RIDGE JOHNSON CITY BOONE (1 HOUR DRIVE) ASHEVIL (1 HOUR DRIVE (1.25 HOUR SPARTANBUR (1 HOUR DRIVE PISGAH NATIONAL FOREST RHODHISS LAKE STUDY AREA HICKORY — LAKE JAMES 596 SOUTH MOUNTAINS STATE PARK

master plan. The study, published in 2016 as [Re] imagining Broughton, took a wide-angle view of the site's potential. More than just a massive, his-visited, flows across the bottom of the range. toric hospital building, according to the study the area had the "makings of a district": 800 acres of The new district, such as it is, is sprawling and publicly owned land in the foothills of the Blue disjointed. To trace the entire perimeter of the study Ridge Mountains, with dramatic views in every area, we had to drive to four different entrances (cardirection. The team, which included Belk Archiavan style to maintain social distance) and merge tecture and Gensler as architectural consultants, onto Interstate 40 to get to the next site. Thomas recommended a strategy that led with landscape peeled off for a few minutes to refill his gas tank.

improvements and public amenities to unlock the area's development potential.

"The majority of the 800 acres, the heart of it really, needs to be preserved for its cultural heritage," says Michael Batts, ASLA, a vice president at Stewart who led the master plan. "But within that, there's an incredible amount of [potential for] economic development."

I met with Batts and Eric Thomas, a senior project manager for DFI, in the parking lot behind the Avery Building, the original hospital building designed by the Philadelphia architect Samuel Sloan. It was a rainy day in November. Fog pooled up between the hills around Morganton, changing colors through the rolling elevations. Groves of mature trees punctuate the neatly moved lawns that blanket the hills surrounding the hospital. Hunting Creek, flooded and inaccessible on the day we



The Avery Building was built at the top of a high Parking lots and service buildings have sprung up isn't floodplain."

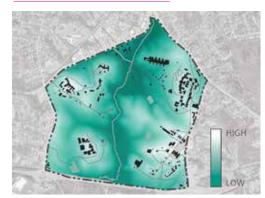
hill, with its 140-year-old cupola jutting into the around the original hospital in the century and sky. The prominent site suggests that when the a half since it was built, but its immediate surstate commissioned the hospital, it wanted to roundings are still defined by rolling lawns and show it off. But it may not have had many op- tall trees. The broader landscape is institutional tions anyway, Thomas said. "It is what you get —home to the North Carolina School for the out here," he said. "It's hard to find flat land that Deaf, which opened in 1894; Western Piedmont Community College; Burke County Jail; and the

new Broughton Hospital—and agrarian, with million in private development. That comprehayfields in the middle distance. The Blue Ridge hensive approach to redevelopment would cost Mountains frame the area, geographically and \$140 million in public investment, according to culturally. "Welcome to Morganton—Nature's the plan, while a narrower focus on the hospital Playground," says the sign at the edge of town. campus would cost \$95 million and generate just The neighboring town of Valdese is home to a \$25 million in private investment. And the public Foothills Temporary Employment agency and a would pay millions even if no improvements were Foothills Thrift Store, and a mural that depicts made at all.

LEFT The hospital complex was closed in 2014, giving rise to a variety of adaptive reuse proposals.

the emigration of the Waldensians, a religious sect in Europe, from the Alps of Italy to the North Carolina Piedmont. The North Carolina State Parks system is at work on the Fonta Flora State Trail, connecting Morganton to Asheville. Outside Morganton City Hall, an iron bench is cast in the shape of Table Rock Mountain, an iconic peak on the rim of Linville Gorge in the Pisgah National Forest.

[Re]imagining Broughton concluded that through a combination of public investment in amenities and green space, selective preservation of historic buildings, and the sale of some public land, the 800-acre district could attract more than \$150







ABOVE

The 800-acre district is crossed by Hunting Creek, and constrained by steep elevations and historic protection on some buildings.

OPPSOSITE

Rather than plan for the hospital grounds in a vacuum, the team zoomed out to consider development opportunities on surrounding public lands.

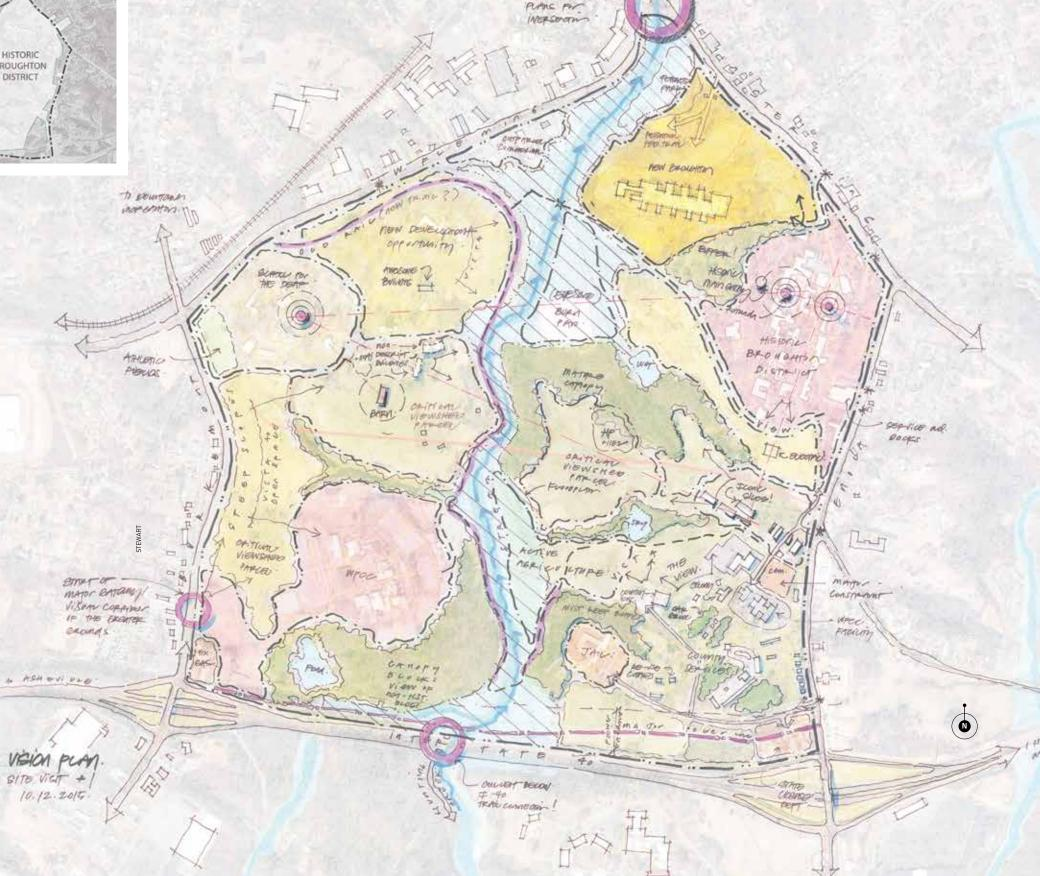
landholders in Burke County, and for the City of ham in 1980. The state hadn't officially selected of 16,577, the stakes for redevelopment are high. 2016 Broughton master plan was completed, but 40,000 drivers pass by it every day. Its presence plan. The school is now under construction. has an impact on how people perceive the city, getting land that has been long held by public Urban, told me. entities onto the tax rolls.

"When the plans for the new hospital were coming, I was like, okay, folks, we've got some beautiful buildings over here, we've got some not-sobeautiful buildings, we've got some history, but what we can't do is vacate it, build a fence around it, and watch it rot," Sandy says.

Two projects are under way. In 2017, the North Carolina School of Science and Mathematics (NCSSM) completed a master plan for its new campus, placed along a ridge on property formerly owned by the School for the Deaf. The school, a selective-enrollment public high school

The state of North Carolina is one of the largest for juniors and seniors, was established in Dur-Morganton, 19 square miles with a population Morganton for the new campus by the time the The Avery Building is visible from the interstate it was clear it would be in Burke County, so the and two gateways into downtown Morganton, and new campus was incorporated into the master

says Sally Sandy, who has served as city manager As of the end of 2020, Homes Urban, a developer since 1998. Morganton is part of the Main Street based in Greenville, South Carolina, was finaliz-America network, and the city has spent a lot of ing the purchase of 29 acres owned by the comeffort to revitalize its downtown, even moving its munity college and Burke County to build 200 city hall offices into an old hosiery mill that was new luxury apartments and convert a few historic converted into a mixed-use apartment building on silos into office and amenity space. The presence Union Street in the center of town. Morganton's of the state hospital and the development of the growth will be shaped by the redevelopment of new school eased the risk of the project, Blake the Broughton campus, and by the potential of Muldrow, a development manager at Homes



MORD & ABWENT

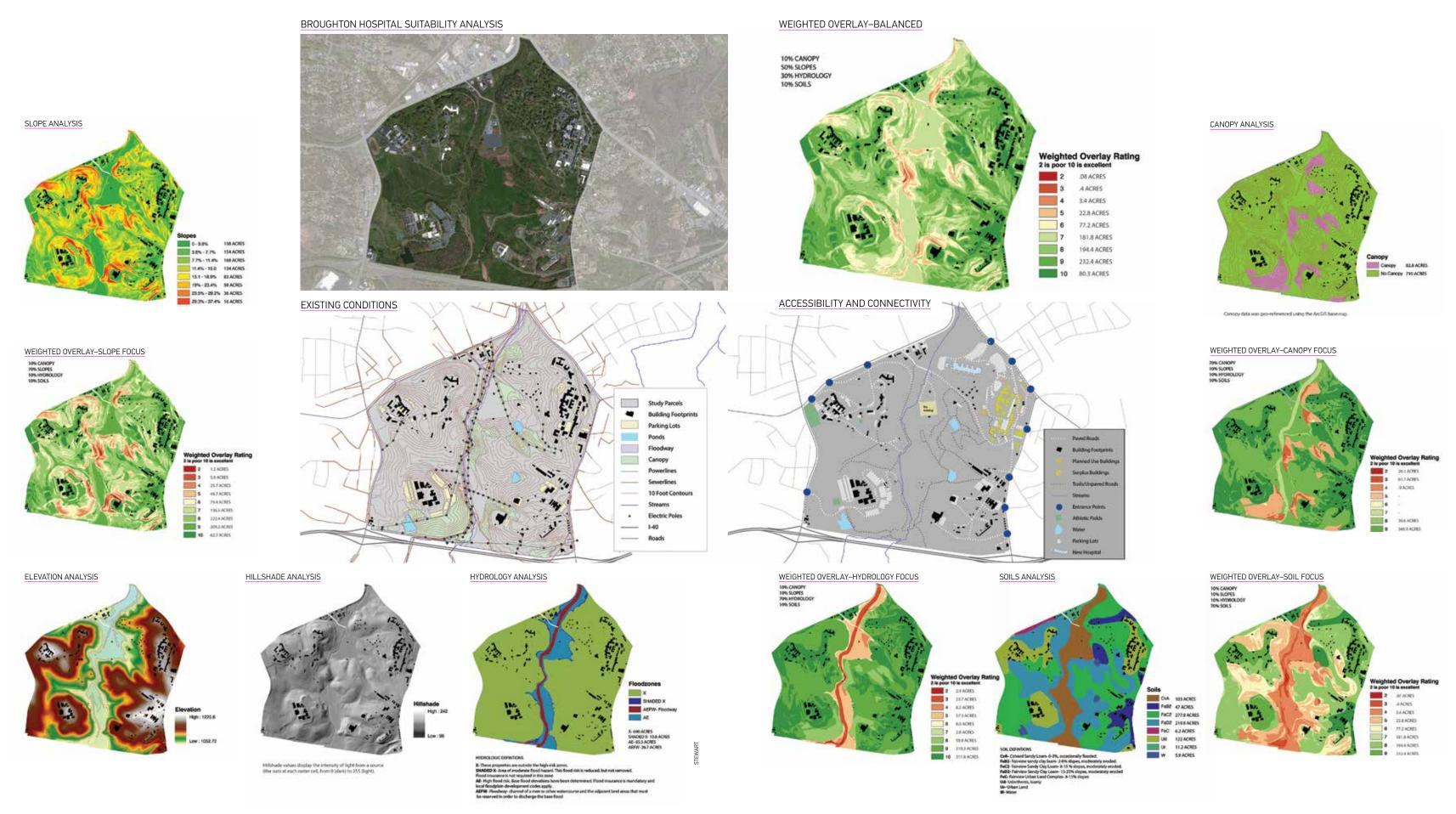
"THE MAJORITY OF THE 800 ACRES, THE HEART OF IT REALLY, NEEDS TO BE PRESERVED FOR ITS CULTURAL HERITAGE."

For the planning process, DFI produced a *Developer Deal Book*, illustrating development potential at a few sites within the district. Among the opportunities it showcased were a mixed-use complex on "Silo Ridge," where the Homes Urban project is now planned, a hotel along Interstate 40 next to the community college, and various residential development sites. The designers also planned for a stormwater pond in the center of the district, improved greenway trails along Hunting Creek, and a public "gateway park" at the entrance to downtown Morganton. The hospital would be moved out of the old building but stay within the district, keeping a critical mass of jobs and people in place.

"It's not like developers are chomping at the bit to get in there, although we are seeing a lot of interest because the land is beautiful," Thomas says. "But we determined that it's going to take public investment in amenities, and relocating certain facilities that were active, in order to make it attractive for a private developer to come in and develop the projects that the stakeholder group wanted to see."

Stewart is also working on the landscape for the new NCSSM campus. The school wanted the campus to be a contrast to its urban site in Durham. Batts is working a series of wellness retreats into the school's grounds, areas that give students space to socialize outdoors or frame views to the pond, the farmlands, and the surrounding mountains.





CURRENT I HISTORIC BROUGHTON CAMPUS PROPOSED I RESIDENTIAL SCHOOL





CURRENT | UNDERUSED SCHOOL FOR THE DEAF PROPERTY

PROPOSED I SENIOR LIVING





CURRENT | UNDERUSED COLLEGE AND COUNTY PROPERTY PROPOSED | HOSPITALITY VILLAGE





>> In November, Kevin Baxter, the vice chancellor without going outside? And we said, absolutely and chief campus officer for the school's western not," Baxter said. "Force them outside." campus, walked us through the construction site. The school is fund-raising for future development The biggest challenge by far, and likely the last while completing the core academic buildings piece to be finished, even if everything goes betand expecting to open in the fall of 2022. It hopes ter than hoped for, is the adaptation of the Avery other amenities in to adapt a historic barn that was once used by the Building. The hospital building was designed School for the Deaf for assembly space. And it according to the Kirkbride Plan, named for the is placing its new buildings along the ridge east Philadelphia doctor Thomas Story Kirkbride, who of the barn, with views down to the pond and believed that architecture and other environmenmorning light coming into what will one day be tal factors could be part of the treatment, or even the library. "One of the early questions was, do the cure, for patients with mental illnesses. Kirk-

we give kids a chance to go in between buildings bride buildings were designed in a linear fashion

ABOVE AND OPPOSITE


Projections from a development quide are intended to entice developers to invest in housing and Morganton.



with long wings stretching out from the central who resided there "that their relatives were wards structure, wide internal corridors, thick walls, and of a beneficent state-appointed family," Yanni small, individual rooms with good ventilation. writes in her book. The buildings also signaled Patients in Kirkbride asylums were meant to the legitimacy of psychiatrists, who were known have daily exercise in manicured landscapes and at the time as asylum doctors, Yanni says. to cultivate food in on-site farms.

book The Architecture of Madness: Insane Asylums in the United States. The grandeur of Kirkbride The Western North Carolina Insane Asylum was institutes was a signal to the families of patients among the last wave of Kirkbride buildings to be

"Their building, how well it was built, how well Kirkbride buildings proliferated in the latter half it was maintained, how the heat worked, how the of the 19th century. While there's little evidence landscape garden progressed—all of that added that the architecture helped cure patients, it did to their professional prestige," Yanni says. "Their serve other social purposes, according to Carla profession didn't exist 50 years earlier. They were Yanni, an architectural historian and professor of creating an architecture that in every way legitiart history at Rutgers University and author of the mized and amplified their importance in society."





LEFT

Two ideas for redeveloping the historic steam plant.

BELOW

Private developers are planning new housing projects, and the state and county are hoping some historic agricultural structures will be redeveloped.

SILO BARNS REDEVELOPMENT

completed in the United States. By the end of "grabbing little pieces of the corridor," Shull says. ABOVE the 19th century it was clear that asylum patients But the floor plan is part of the building's historic were not being "cured" at any appreciable rate, value, and it's not clear whether altering it would and many of the asylums became an embarrass- jeopardize the potential for historic tax credits. ment to the communities that had erected them, Yanni says. But they were built to last, and the Included in the Developer Deal Book are sketches hospital in Morganton, renamed Broughton Hos-showing the Avery Building adapted as "Hotel New York, was pital in 1959, was also among the last to house Avery." The idea was inspired by Hotel Henry, patients in the original building.

toriously tough to preserve. Andy Shull, a senior project is considered one of the most successful the Avery Building would require a lot of modi- In 2013, Andropogon completed a redesign of the rooms for hotel or apartment units would require April 2015).

built inside the old Buffalo State Asylum for the Insane, which is now part of the Richardson Kirkbride plans such as the Avery Building are no-Olmsted Campus in Buffalo, New York. That project manager with Belk Architecture, the adap- Kirkbride adaptations in the country, but it has tive reuse consultant for the Broughton district taken decades to get off the ground. The Buffalo master plan and the new NCSSM campus, says asylum stopped housing patients in the 1970s. fications to be used for a new purpose. The floor South Lawn, which was meant to reconnect the plan, with 12-foot corridors and thick masonry campus to the city and generate private developwalls, is particularly unforgiving. Adapting the old ment (see "When Henry Met Frederick," LAM,

The Avery Building, with wide corridors and thick walls, is a challenge to adapt. Another Kirkbride hospital in Buffalo, converted to a hotel



"WE'VE GOT SOME BEAUTIFUL BUILDINGS, WE'VE GOT SOME NOT-SO-BEAUTIFUL BUILDINGS.... N'T DO IS BUILD A FENCE AROUND I



Kirkbride's plan was developed at the same time scaled spaces. It almost gave the landscape a ceilthat Olmsted was working out his theories about ing," Batts says. "It gave [patients] a foreground view the curative powers of nature in parks around the and immediate connection to nature from their country. "[Olmsted] believed, as did many, that rooms, but it also framed their view to the broader the workings of the sane mind and the insane context of nature, the connection to the mountains. mind were not so different..." Yanni writes in The Architecture of Madness. "The subtle, positive influ-"Everyone has agreed," Batts says, that preserving ence of nature on healthy people could be applied the landscape at the heart of the Broughton disto sick people, and what was an enhancement for trict is essential to connecting the existing public the healthy might be an out-and-out cure for the institutions and potential private developments. sick." Olmsted may not have designed the Brough- More than that, he says, the experience of the ton landscape, but he did design other asylum landscape, from the oak allées at the old hospital grounds, and it's not hard to see the influence of to the expansive Blue Ridge views, is the primary his ideas here.

quality of the space. The public has an interest in nurturing that experience and making it more "Dotting the landscape with oaks and magnolias, accessible. Standing in the parking lot behind the what it began to do was create rooms and human- Avery Building, Batts told me that his firm had

Planners hope that preserving the landscape around the hospital will reinforce the area's rural identity and connection to the Blue Ridge Mountains.

ney Rock State Park, centered around a 315-foot granite spire, an hour southwest of Morganton. The stairways were a technical feat, he said, "but that wasn't the real story."

"The real story was, look at the lengths that we go through, and our state goes through, to invest in giving the public access to these moments that are grounded in wellness," Batts said. "Whether it's increasing your heart rate to get up to the top or getting you connected with nature, it all comes down to somebody being bold and saying it's worth this investment. And that's what's happening here." •

JARED BREY IS A FREELANCE REPORTER IN PHILADELPHIA AND A CONTRIBUTING EDITOR AT THE MAGAZINE.

recently worked on a series of stairways at Chim- Project Credits

CLIENT STATE OF NORTH CAROLINA. PROJECT LEAD/MASTER PLANNER DEVELOPMENT FINANCE INITIATIVE, CHAPEL HILL, NORTH CAROLINA. LANDSCAPE ARCHITECT, CIVIL ENGINEER, BIKE/PED/MOBILITY PLANNING STEWART, RALEIGH, NORTH CAROLINA. ADAPTIVE REUSE ARCHITECTURAL PLANNING BELK ARCHITECTURE, DURHAM, NORTH CAROLINA. NEW ARCHITEC-TURAL PLANNING GENSLER, RALEIGH, NORTH CAROLINA. TRANSPORTATION PLANNING VHB. RALEIGH. NORTH CARO-LINA. ENVIRONMENTAL PLANNING HART & HICKMAN, RALEIGH, NORTH CAROLINA. COST ESTIMATING AND PRECONSTRUCTION LINA. OWNER/CLIENT FOR NCSSM CAMPUS NORTH CAROLINA SCHOOL OF SCIENCE AND MATHEMATICS, MORGANTON, NORTH CAROLINA. NCSSM ARCHITECTS DUDAIPAINE ARCHITECTS, DURHAM, NORTH CAROLINA

THE PRINT VERSION OF THIS STORY MISIDENTIFIED THE ROLES OF SOME OF THE TEAM MEMBERS. THOSE ERRORS HAVE BEEN CORRECTED HERE.